

STATE OF TENNESSEE DEPARTMENT OF TRANSPORTATION

ENVIRONMENTAL DIVISION

SUITE 900, JAMES K. POLK BUILDING 505 DEADERICK STREET NASHVILLE, TENNESSEE 37243-1402 (615) 741-3655

JOHN C. SCHROER

BILL HASLAM

April 6, 2015

Mr. Jim McAdoo, Permit Section TN Department of Environment and Conservation Division of Water Pollution Control 11th Floor William R. Snodgrass Tennessee Tower 312 Rosa L. Parks Avenue Nashville, Tennessee 37243

RE: NOI and SWPPP Submittals for TDOT Construction Activities

Dear Mr. McAdoo:

We request coverage under the General NPDES Permit for Discharges of Storm Water Associated with Construction Activities for the subject project. Enclosed is the Notice of Intent (NOI) for Construction Activity – Storm Water Discharges and one hard copy and one electronic copy on CD of the site-specific Storm Water Pollution Prevention Plan (SWPPP).

PE No.: 07100-1125-94, PIN: 115642.00

I-75: Bridge over Koppers Road (NBL) and SR 63 (SBL)

Campbell County

By copy of this letter, we are sending one CD and three hard copies of the Documentation Binder for the SWPPP to the Region Construction Office (one copy for the contractor). The SWPPP sheets have been incorporated into the final plans.

Please forward our office the Notice of Coverage (NOC) for this project as soon as it becomes available. Please contact me at (615) 532-4554 if I can be of any assistance.

Sincerely,

DJ Wiseman, PE, CPESC

Wisseman

CE Manager 1, Environmental Permits Section

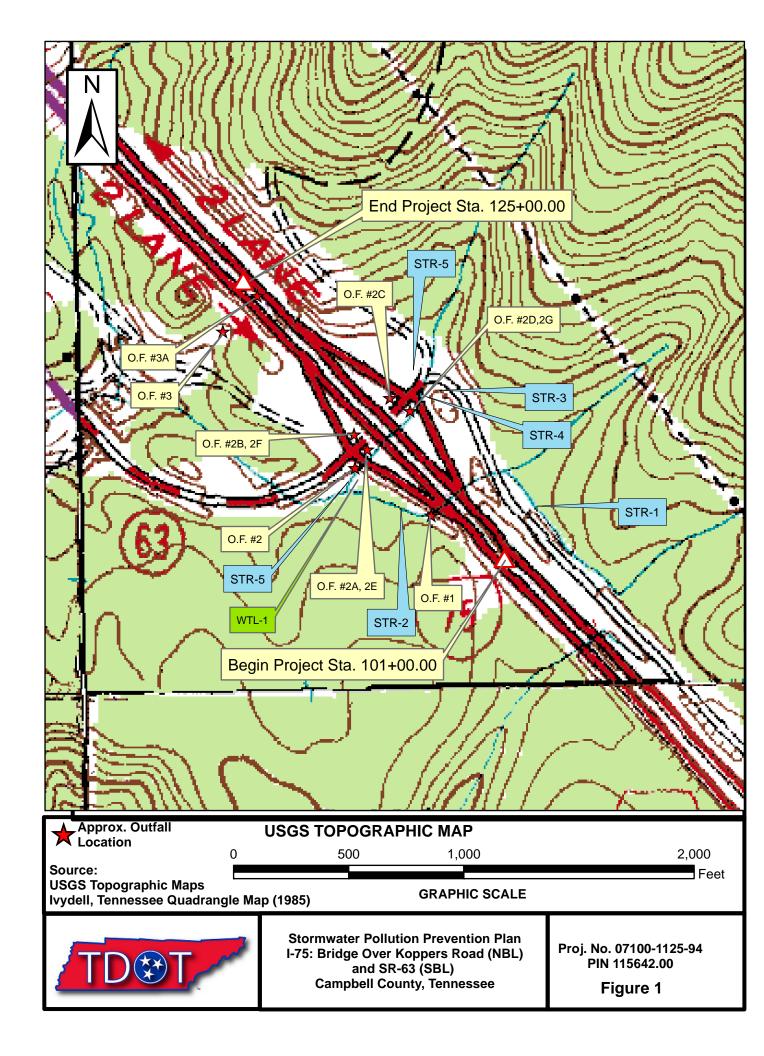
Enclosures

JLH: DJW: RMS: pc

Enclosures for:

cc: Ms. Mary Howard, Region 1 Construction (CD)

Permit File



SWPPP INDEX OF SHEETS

DE:	SCRIPTION	SHT
1.	SWPPP REQUIREMENTS	S-1
2.	SITE DESCRIPTION	S-1
3.	ORDER OF CONSTRUCTION ACTIVITIES	S-1
4.	STREAM, OUTFALL, WETLAND, TMDL AND ECOLOGY INFORMATION	S-1
5.	EROSION PREVENTION AND SEDIMENT CONTROL (EPSC) MEASURES	S-2
6.	CONSTRUCTION SUPPORT ACTIVITIES - BORROW AND WASTE AREAS	S-2
7.	MAINTENANCE AND INSPECTION	S-2
8.	SITE ASSESSMENTS	S-3
9.	STORMWATER MANAGEMENT	S-3
10.	NON-STORMWATER DISCHARGES	S-3
1 1.	SPILL PREVENTION, MANAGEMENT AND NOTIFICATION	S-3
12.	RECORD-KEEPING	S-4
13.	SITE WIDE/PRIMARY PERMITTEE CERTIFICATION	S-5
14.	SECONDARY PERMITTEE (OPERATOR) CERTIFICATION	S-5
15.	ENVIRONMENTAL PERMITS	S-5
16.	OUTFALL TABLE	S-6
NO.	TE: CITATIONS IN PARENTHESIS INDICATE SECTIONS OF THE CURRENT (GP.

1. SWPPP REQUIREMENTS (3.0)

1.1. HAS THE SWPPP TEMPLATE BEEN PREPARED BY AN INDIVIDUAL THAT HAS THE FOLLOWING CERTIFICATIONS (3.1.1)?

YES ☑ NO ☐ (CHECK ALL THAT APPLY BELOW)

- 1.1.1.

 CERTIFIED PROFESSIONAL IN EROSION AND SEDIMENT CONTROL (CPESC): OR
- 1.1.2. TDEC LEVEL II
- 1.2. DO THE EPSC PLANS INVOLVE STRUCTURAL DESIGN, HYDRAULIC, HYDROLOGIC OR OTHER ENGINEERING CALCULATIONS FOR EPSC STRUCTURAL MEASURES (SEDIMENT BASINS, ETC.)?(3.1.1)? YES ☐ NO ☒ IF YES, HAVE THE EPSC PLANS BEEN PREPARED, STAMPED AND CERTIFIED BY A LICENSED PROFESSIONAL ENGINEER OR LANDSCAPE ARCHITECT? □YES □ NO
- 1.3. DO THE PROJECT STORMWATER OUTFALLS DIRECTLY DISCHARGE INTO THE FOLLOWING (5.4.1)? YES ☐ NO ☒ (CHECK ALL THAT APPLY BELOW)
 - 1.3.1. IMPAIRED WATERS (303d FOR SILTATION OR HABITAT ALTERATION)
 - 1.3.2. I KNOWN EXCEPTIONAL TENNESSEE WATERS

IF YES TO SECTION 1.3, HAVE THE EPSC PLANS BEEN PREPARED BY AN INDIVIDUAL WHO HAS COMPLETED TOEC LEVEL II? (5.4.1.b)

☐YES ☐ NO ☐ N/A (MAY 23, 2013 CGP EXEMPTION); AND

IF YES TO SECTION 1.3, HAS THE SWPPP TEMPLATE BEEN PREPARED BY AN INDIVIDUAL WHO HAS COMPLETED TDEC LEVEL II? (5.4.1.b)

YES NO NA (MAY 23, 2013 CGP EXEMPTION)

2. SITE DESCRIPTION (3.5.1)

- 2.1. PROJECT LIMITS (3.5.1.g): REFER TO TITLE SHEET
- 2.2. PROJECT DESCRIPTION (3.5.1.a):

TITLE: I-75: Over Koppers Road (NBL) and SR-63 (SBL)

COUNTY: Campbell

- 2.3. SITE MAP(S) (3.5.1.g): REFER TO TITLE SHEET
- 2.4. DESCRIPTION OF EXISTING SITE TOPOGRAPHY (3.5.1.d): REFER TO EXISTING CONTOURS SHEET(S) 9 & 10, USGS QUAD MAP, AND THE OUTFALL TABLE IN SECTION 4.2.3 BELOW.
- 2.5. MAJOR SOIL DISTURBING ACTIVITIES (3.5.1.b) (CHECK ALL THAT APPLY):
 - 2.5.1. CLEARING AND GRUBBING
 - EXCAVATION
 - 2.5.3. CUTTING AND FILLING

 - 2.5.5. X UTILITIES
 - 2.5.6. OTHER (DESCRIBE): _

2.6. TOTAL PROJECT AREA (3.5.1.c): 32.7 ACRES

2.7. TOTAL AREA TO BE DISTURBED (3.5.1.c): 4.9 ACRES IF GREATER THAN 50 ACRES, HAS CONSTRUCTION PROJECT PHASING BEEN SPECIFIED IN SECTION 3 BELOW AND IN THE PLANS (3.5.3.1.k)? YES 🔲 NO 🔲 N/A 🛛

2.8. ARE THERE ANY SEASONAL LIMITATIONS ON WORK? YES ☐ NO 🔀 IF YES, DESCRIBE AND LIST THE CORRESPONDING PLAN SHEET: _

2.9. WAS ROW FINALIZED PRIOR TO FEBRUARY 1, 2010 (4.1.2.2)? YES 🔲 (DATE) NO 🔀

IF ROW WAS FINALIZED PRIOR TO FEBRUARY 1, 2010, THIS PROJECT IS CONSIDERED A PRE-APPROVED SITE (4.1.2.2)

- 2.10. ARE UTILITIES INCLUDED IN THE CONTRACT? YES ☑ NO ☐
- 2.11. SOIL PROPERTIES (3.5.1.e)(4.1.1).

SOIL PROPERTIES FOR THE PRIMARY SOILS ARE LISTED IN THE TABLE BELOW.

SOIL PROP	ERTIES		
PRIMARY SOIL NAME	HSG	% OF SITE	ERODIBILITY (k value)
Lilly Fine Sandy Loam (LyC)	В	20.5	0.20
Muskingum Seequoia-Petros Complex (MkF)	С	57.5	0.37
Imprevious Areas	N/A	22.0	N/A

- 2.12. IS ACID PRODUCING ROCK (APR) (i.e. PYRITE) LOCATED WITHIN THE PROJECT LIMITS? YES ☐ NO ☒
 - 2.12.1. IF YES TO SECTION 2.12, HAVE APR LOCATIONS BEEN IDENTIFIED WITHIN THE CONSTRUCTION PLANS AND/OR THE GEOTECHNICAL REPORT? ☐YES ☐ NO; AND
 - 2.12.2. IF YES TO SECTION 2.12.1, HAS A SPECIAL HANDLING PLAN AND/OR ADAPTIVE MANAGEMENT PLAN (AMP) BEEN PREPARED FOR THE PROJECT? ☐YES ☐ NO ☐ N/A (TDOT SP107L WILL BE APPLIED.)
- 2.13. PROJECT RUNOFF COEFFICIENTS AND AREA PERCENTAGES (3.5.1.f).

RUNOFF (OEFFICIENTS	FOR EXISTING CO	NDITIONS	
AREA TYPE	AREA(AC)	PERCENTAGE OF TOTAL AREA (%)	RUNOFF CN	C FACTOR
Lilly Fine Sandy Loam (LyC)	6.7	20.5	61	N/A
Muskingum Sequoia-Petros C0omplex (MkF)	18.8	57.5	74	N/A
Imprevious Areas	7.2	22.0	98	N/A
WEIGHTED CURVE	IUMBER OR C	FACTOR =	77	N/A

RUNOFF COEFFI	CIENTS FOR P	OST-CONSTRUCT	ON CONDITIO	NS
AREA TYPE	AREA(AC)	PERCENTAGE OF TOTAL AREA (%)	RUNOFF CN	C FACTOR
Lilly Fine Sandy Loam (LyC)	6.3	19.3	61	N/A
Muskingum Sequoia-Petros C0omplex (MkF)	17.7	54.1	74	N/A
Imprevious Areas	8.7	26.6	98	N/A
WEIGHTED CURVE	UMBER OR C	-FACTOR =	78	N/A

3. ORDER OF CONSTRUCTION ACTIVITIES (3.5.1.b, 3.5.2.a):

- 3.1. SPECIAL SEQUENCING REQUIREMENTS (SEE SHEETS (N/A)
- 3.2. INSTALL STABILIZED CONSTRUCTION EXITS.
- 3.3. INSTALL PERIMETER PROTECTION WHERE RUNOFF SHEETS FROM THE SITE.
- 3.4. INSTALL INITIAL EPSC (EROSION PREVENTION AND SEDIMENT CONTROL)
- 3.5. PERFORM CLEARING AND GRUBBING (NOT MORE THAN 15 DAYS PRIOR TO GRADING OR EARTH-MOVING. REFER TO THE STABILIZATION PRACTICES
- 3.6. REMOVE AND STORE TOPSOIL.
- 3.7. STABILIZE DISTURBED AREAS WITHIN 14 DAYS OF COMPLETING ANY STAGE AND/OR PHASE OF ACTIVITY.
- 3.8. INSTALL UTILITIES, STORM SEWERS, CULVERTS AND BRIDGE STRUCTURES.
- 3.9. INSTALL INLET AND CULVERT PROTECTION ONCE STRUCTURES ARE IN PLACE AND CAPABLE OF INTERCEPTING FLOW.
- 3.10. PERFORM FINAL GRADING AND INSTALL BASE STONE.
- 3.11. COMPLETE FINAL PAVING AND SEALING OF CONCRETE.
- 3.12. INSTALL TRAFFIC CONTROL AND PROTECTION DEVICES.
- 3.13. COMPLETE FINAL STABILIZATION (TOPSOIL, SEEDING, MULCH, EROSION CONTROL BLANKET, SOD, ETC.)
- 3.14. REMOVE TEMPORARY EROSION CONTROLS AND ACCUMULATED SEDIMENT FROM AREAS THAT HAVE ESTABLISHED AT LEAST 70 PERCENT PERMANENT
- 3.15. RE-STABILIZE AREAS DISTURBED BY REMOVAL ACTIVITIES.

4. STREAM, OUTFALL, WETLAND, TMDL AND ECOLOGY INFORMATION

- 4.1. STREAM INFORMATION
 - 4.1.1. WILL CONSTRUCTION AND/OR EROSION PREVENTION AND SEDIMENT CONTROLS IMPACT ANY STREAMS WITHIN THE PROJECT LIMITS?
 - IF NO TO SECTION 4.1.1, WILL THIS PROJECT DISCHARGE INTO STATE WATERS THAT ARE LESS THAN OR EQUAL TO 1 FLOW MILE DOWN GRADIENT OF THE PROJECT LIMITS? YES ☐ NO ☐
 - IF YES TO SECTION 4.1.2, HAVE ANY OF THE RECEIVING WATERS DOWN GRADIENT BEEN CLASSIFIED BY TDEC AS FOLLOWS (CHECK ALL THAT
 - 4.1.3.1. 303d IMPAIRED FOR SILTATION
 - 4.1.3.2.

 303d IMPAIRED FOR HABITAT ALTERATION
 - 4.1.3.3.

 HIGH QUALITY WATERS OR KNOWN EXCEPTIONAL TENNESSEE WATERS (KETW)
 - 4.1.4. RECEIVING STREAMS (3.5.1.j).

RECEIVING STREAM INFORMATION					
NATURAL RESOURCE LABEL	NAME OF RECEIVING NATURAL RESOURCE	303d IMPAIRED FOR SILTATION OR HABITAT ALTERATION (YES OR NO)	HIGH QUALITY OR KETW (YES OR NO)	LOCATED WITHIN PROJECT LIMITS (YES OR NO)	LOCATED WITHIN ≤ 1 FLOW MILE DOWN GRADIENT OF PROJECT LIMITS (YES OR NO)
STR-1	Unnamed Tributary to Titus Creek	NO	NO	YES	YES
STR-2	Unnamed Tributary to Titus Creek	NO	NO	YES	YES
STR-3	Unnamed Tributary to Titus Creek	NO	NO	YES	YES
STR-4	Unnamed Tributary to Titus Creek	NO	NO	YES	YES
STR-5	Unnamed Tributary to Titus Creek	NO	NO	YES	YES

4.1.5. ARE BUFFER ZONES REQUIRED (4.1.2, 5.4.2)? YES ☒ NO ☐ IF YES, THEY HAVE BEEN INCLUDED ON PLAN SHEET(S) 8

07100-1125-94

PROJECT NO.

AM DO

STORMWATER **POLLUTION**

PREVENTION PLAN

STATE OF TENNESSEE DEPARTMENT OF TRANSPORTATION

TENNESSEE D.O.T.	DESIGN DIVISION	F11 F NO.
F	٥	FII

IF YES, CHECK THE APPROPRIATE BOX BELOW FOR SIZE OF BUFFER.

☐ 60-FEET FOR IMPAIRED AND KNOWN EXCEPTIONAL TENNESSEE WATERS (AVERAGE WIDTH PER SIDE WITH A MINIMUM OF 30-FEET)

30-FEET FOR ALL OTHER STREAMS (AVERAGE WIDTH PER SIDE WITH A MINIMUM OF 15-FEET)

IF NO, CHECK THE APPROPRIATE BOX BELOW.

BUFFERS NOT REQUIRED (I.E. NO STREAM, WETLAND, ETC. IMPACTS)

▼ TDEC ARAP APPLIED FOR

BUFFER ZONE REQUIREMENTS ARE NOT REQUIRED FOR PRE-APPROVED SITES (4.1.2.2.)

4.1.6. ARE THERE BUFFER ZONE EXEMPTIONS (4.1.2.1)? YES ☐ NO 🔀 IF YES, EXISTING CONDITIONS DESCRIPTION:_

4.2. OUTFALL INFORMATION:

A SEDIMENT BASIN OR EQUIVALENT MEASURE(S) WILL BE PROVIDED FOR ANY OUTFALL IN A DRAINAGE AREA:

- 4.2.1. OF TEN ACRES OR MORE FOR AN OUTFALL(S) THAT DOES NOT DISCHARGE TO AN IMPAIRED STREAM OR KNOWN EXCEPTIONAL TENNESSEE WATERS (3.5.3.3) OR
- 4.2.2. OF FIVE ACRES OR MORE FOR AN OUTFALL(S) THAT DISCHARGES TO AN IMPAIRED STREAM OR KNOWN EXCEPTIONAL TENNESSEE WATERS
- 4.2.3. OUTFALL TABLE (3.5.1.d, 5.4.1.f).

SEE SWPPP SHEET S6 FOR OUTFALL INFORMATION.

4.2.4. WHERE POSSIBLE, HAS NON-PROJECT RUN-ON BEEN DIVERTED THROUGH THE PROJECT SO THAT THE OFF-SITE RUN-ON WILL NOT FLOW OVER DISTURBED AREAS WITHIN THE ROW, THUS SEPARATING NON-PROJECT RUN-OFF FROM PROJECT RUN-OFF THEREBY REDUCING THE DRAINAGE AREA TO ANY ONE OUTFALL?

YES 🛛 NO 🗌 N/A 🔲 4.2.5. ARE EQUIVALENT MEASURES BEING SUBSTITUTED FOR A SEDIMENT BASIN(S)? YES ☐ NO ☐ N/A 🛛

4.2.6. HAVE ALL OUTFALLS BEEN LABELED ON THE EPSC PLAN SHEETS (3.5.1.g, 5.4.1.f)? YES ■ NO ■

4.2.7. HAVE ALL OUTFALLS BEEN LABELED ON A USGS TOPOGRAPHIC MAP INCLUDED IN THE "DOCUMENTATION AND PERMITS" BINDER (2.6.2)? YES 🛛 NO 🗌

4.3. WETLAND INFORMATION

WILL CONSTRUCTION AND/OR EROSION AND SEDIMENT CONTROLS IMPACT ANY WETLANDS? YES ☐ NO 🗵

IF YES, THE STRUCTURAL EPSC MEASURES HAVE BEEN INCLUDED IN THE TOTAL PROJECT WETLAND IMPACTS AND HAVE BEEN INCLUDED IN THE ARAP PERMIT, 401 OR 404 PERMITS.

WETLAND INFORMATION				
WETLAND LABEL	FROM STATION LT OR RT	TO STATION LT OR RT	TEMPORARY IMPACTS (AC)	PERMANENT IMPACTS (AC)
WLT-1	108+40LT	112+40LT	0.00	0.00

4.4. TOTAL MAXIMUM DAILY LOADS (TMDL) INFORMATION (3.5.10)

4.4.1. IS THIS PROJECT LOCATED IN A WATERSHED THAT MAINTAINS AN EPA APPROVED TMDL FOR SILTATION? YES ☐ NO 🗵

IF YES, IS THIS PROJECT LOCATED WITHIN A SUBWATERSHED WITH A WASTE LOAD ALLOCATION (WLA)? YES ☐ NO ☐

4.4.3. IF YES, DOES THE PROJECT HAVE A DIRECT DISCHARGE TO A 303(d) LISTED STREAM FOR SILTATION OR HABITAT ALTERATION? YES NO

4.4.4. IF YES, HAS A SUMMARY OF THE CONSULTATION (LETTER) BEEN INCLUDED WITH THE SWPPP DOCUMENTATION? YES IN NO IN

4.5. ECOLOGY INFORMATION (3.5.5.e)

IF SPECIAL NOTES ARE PRESENT IN THE TDOT ECOLOGY REPORT, HAVE THEY BEEN ADDED TO THE APPROPRIATE PLAN SHEETS?

YES ☐ NO ☐ NO NOTES REQUIRED 🛛

IF YES, LIST ALL PLAN SHEETS WHERE SPECIAL NOTES HAVE BEEN ADDED.

5. EROSION PREVENTION AND SEDIMENT CONTROL (EPSC) MEASURES (3.5.3)

- EPSC MEASURES MUST BE DESIGNED, INSTALLED AND MAINTAINED TO CONTROL STORMWATER VOLUME AND VELOCITY WITHIN THE SITE TO MINIMIZE EROSION (4.1.1).
- 5.2. EPSC MEASURES MUST CONTROL STORMWATER DISCHARGES, INCLUDING BOTH PEAK FLOWS AND TOTAL STORMWATER VOLUME, TO MINIMIZE EROSION AT OUTLETS, STREAM CHANNELS AND STREAM BANKS. (4.1.1)
- 5.3. HAVE THE CONTROL MEASURES BEEN DESIGNED ACCORDING TO THE SIZE AND SLOPE OF THE DISTURBED DRAINAGE AREA (3.5.3.3)? YES ☒ NO ☐
- THE CONTROL MEASURES HAVE, AT A MINIMUM, BEEN DESIGNED FOR THE 2-YEAR, 24 HOUR STORM EVENT (3.5.3.3, 5.4.1.a).
- 5.5. ARE THE LIMITS OF DISTURBANCE CLEARLY MARKED ON THE EPSC PLANS (3.5.1.n)? YES **☒** NO **☐**
- 5.6. HAVE STAGED EPSC PLANS BEEN PREPARED FOR THE PROJECT (3.5.2)? YES ☑ NO ☐ (IF YES, CHECK ONE BELOW)
 - 5.6.1.1. PROJECT DISTURBED AREA IS THAN LESS THAN 5 ACRES (MINIMUM OF TWO STAGES OF EPSC PLANS)
 - 5.6.1.2. PROJECT DISTURBED AREA IS GREATER THAN 5 ACRES (MINIMUM OF THREE STAGES OF EPSC PLANS)
- 5.7. IS ADDITIONAL PHYSICAL OR CHEMICAL TREATMENT OF STORMWATER RUNOFF NECESSARY (5.4.1.a)? YES ☐ NO 🔀
- 5.8. HAVE STEEP SLOPES (GREATER THAN 35%) BEEN MINIMALLY DISTURBED AND/OR PROTECTED BY CONVEYING RUNOFF NON-EROSIVELY AROUND OR OVER THE SLOPE (3.5.3.2) (10. "STEEP SLOPE")? YES X NO □ N/A □
- 5.9. ALL PHYSICAL AND/OR CHEMICAL TREATMENT WILL BE RESEARCHED, APPLIED IN ACCORDANCE WITH MANUFACTURE'S GUIDELINES AMD FULLY DESCRIBED ON THE EPSC PLANS (3.5.3.1.b).
- 5.10. ALL EPSC CONTROL MEASURES WILL BE INSTALLED ACCORDING TO TDOT STANDARDS (E.G. STANDARD DRAWINGS)
- 5.11. EPSC MEASURES WILL NOT BE INSTALLED IN A STREAM WITHOUT FIRST OBTAINING US COE SECTION 404, TDEC ARAP, AND TVA PERMITS.
- 5.12. DISCHARGES FROM DEWATERING ACTIVITIES ARE PROHIBITED UNLESS MANAGED BY CONTROLS PROVIDING EQUIVALENT LEVEL OF TREATMENT (FILTRATION) (4.14).
- 5.13. DISCHARGES FROM SEDIMENT BASINS AND IMPOUNDMENTS MUST USE OUTLET STRUCTURES THAT ONLY WITHDRAW WATER FROM NEAR THE SURFACE OF THE BASIN OR IMPOUNDMENT, UNLESS INFEASIBLE (4.1.7).
- 5.14. THE CONTROL MEASURES LISTED IN THE QUANTITIES TABLE ON SHEET 2A HAVE BEEN SELECTED IN ACCORDANCE WITH TOOT STANDARD DRAWINGS AND GOOD ENGINEERING PRACTICES (3.5.3.1.b).
- 5.15. THE QUANTITIES REQUIRED FOR STABILIZED CONSTRUCTION EXITS PER TDOT STANDARDS HAVE BEEN SPECIFIED ON SHEET 2A (3.5.3.1.n).
- 5.16. STABILIZATION PRACTICES: PRE-CONSTRUCTION VEGETATIVE COVER WILL NOT BE DESTROYED, REMOVED OR DISTURBED MORE THAN 15 DAYS PRIOR TO GRADING OR EARTH MOVING UNLESS THE AREA WILL BE SEEDED AND/OR MULCHED OR OTHER TEMPORARY COVER IS INSTALLED (3.5.3.1.h).
- 5.17. STABILIZATION MEASURES WILL BE INITIATED AS SOON AS POSSIBLE WHERE CONSTRUCTION ACTIVITIES HAVE TEMPORARILY OR PERMANENTLY CEASED. TEMPORARY OR PERMANENT STABILIZATION WILL BE COMPLETED WITHIN 14 DAYS AFTER ACTIVITY HAS TEMPORARILY OR PERMANENTLY CEASED IN THAT AREA. PERMANENT STABILIZATION WILL REPLACE TEMPORARY MEASURES AS SOON AS PRACTICABLE (3.5.3.2).
- 5.18. STEEP SLOPES (3.5.3.2): STEEP SLOPES ARE DEFINED AS A NATURAL OR CREATED SLOPE OF 35% GRADE OR STEEPER REGARDLESS OF HEIGHT. STEEP SLOPES SHALL BE TEMPORARILY STABILIZED NOT LATER THAN 7 DAYS AFTER CONSTRUCTION ACTIVITY ON THE SLOPE HAS TEMPORARILY OR PERMANENTI Y CEASED
- 5.19. THE STRUCTURAL EPSC MEASURES HAVE BEEN INCLUDED IN THE TOTAL PROJECT IMPACTS AND HAVE BEEN INCLUDED IN THE AQUATIC RESOURCE ALTERATION (ARAP) PERMIT OR SECTION 401 CERTIFICATION (3.5.1.i). REFER TO THE LIST OF APPLICABLE ENVIRONMENTAL PERMITS LOCATED ON SWPPP SHEET S5. ALL PERMITS WILL BE MAINTAINED ON SITE IN THE "DOCUMENTATION AND PERMITS" BINDER

6. CONSTRUCTION SUPPORT ACTIVITIES - BORROW AND WASTE AREAS (1.2.2)(3.5.3.1.q)

IF OFFSITE BORROW AND WASTE AREAS BECOME NECESSARY DURING THE LIFE OF THE PROJECT, THIS SUPPORT ACTIVITY SHALL BE ADDRESSED PER THE TDOT WASTE AND BORROW MANUAL AS INDICATED IN THE STATEWIDE STORMWATER MANAGEMENT PLAN (SSWMP).

7. MAINTENANCE AND INSPECTION

7.1. INSPECTION PRACTICES (3.5.8)

- 7.1.1. INSPECTORS MUST HAVE SUCCESSFULLY COMPLETED THE TDEC FUNDAMENTALS OF EROSION AND SEDIMENT CONTROL COURSE (TDEC LEVEL I) AND MAINTAIN THE CERTIFICATION. A COPY OF THE INSPECTOR'S CERTIFICATION SHOULD BE KEPT ON SITE (3.5.8.1).
- INSPECTIONS WILL BE CONDUCTED AT LEAST TWICE EVERY CALENDAR WEEK AND AT LEAST 72 HOURS A PART (3.5.8.2.a).
- THE FREQUENCY OF EPSC INSPECTIONS MAY BE REDUCED TO ONCE A MONTH (I.E. EXTREME DROUGHT CONDITIONS, FROZEN GROUND, ETC.) WITH WRITTEN NOTIFICATION TO TDEC NASHVILLE CENTRAL OFFICE AND SUBSEQUENT TDEC APPROVAL. WRITTEN NOTIFICATION MUST INCLUDE THE INTENT TO CHANGE FREQUENCY AND JUSTIFICATION (3.5.8.2.a).
- 7.1.4. ALL DISTURBED AREAS OF THE SITE THAT HAVE NOT BEEN FINALLY STABILIZED, AREAS USED FOR MATERIAL STORAGE THAT ARE EXPOSED TO PRECIPITATION, STRUCTURAL CONTROL MEASURES, AND LOCATIONS WHERE VEHICLES ENTER OR EXIT THE SITE, AND EACH OUTFALL WILL BE INSPECTED (3.5.8.2.b).
- 7.1.5. THE INSPECTOR WILL OVERSEE THE REQUIREMENTS OF OTHER CONSTRUCTION-RELATED WATER QUALITY PERMITS (I.E. TDEC ARAP, US COE AND TVA SECTION 26a PERMITS) FOR CONSTRUCTION ACTIVITIES AROUND WATERS OF THE STATE (10 "INSPECTOR").
- 7.1.6. THE SWPPP WILL BE REVISED AS NECESSARY BASED ON THE RESULTS OF THE INSPECTION. REVISION(S) WILL BE RECORDED WITHIN 7 DAYS OF THE INSPECTION. REVISION(S) WILL BE IMPLEMENTED WITHIN 14 DAYS OF THE INSPECTION (3.8.5.2.e AND 3.8.5.2.f).
- 7.1.7. THE INSPECTOR SHALL CONDUCT PRE-CONSTRUCTION INSPECTIONS TO VERIFY AREAS THAT ARE NOT TO BE DISTURBED HAVE BEEN MARKED IN THE SWPPP AND IN THE FIELD BEFORE LAND DISTURBANCE ACTIVITIES BEGIN AND INITIAL MEASURES HAVE BEEN INSTALLED (10
- 7.1.8. INSPECTIONS WILL BE DOCUMENTED ON THE TDOT EPSC INSPECTION REPORT (TDEC PRE-APPROVED) AND INCLUDE THE SCOPE OF THE INSPECTION, NAME(S), TITLE AND TN EPSC CERTIFICATION NUMBER OF PERSONNEL MAKING THE INSPECTION, THE DATE(S) OF THE INSPECTION, CURRENT APPROXIMATE DISTURBED ACREAGE AT TIME OF INSPECTION, CHECKLIST (NOC, SWPPP, RAIN GAUGE, SITE CONTACT INFORMATION, ETC.) AND MAJOR OBSERVATIONS RELATING TO THE IMPLEMENTATION OF THE SWPPP (3.5.8.2.g).
- 7.1.9. DOCUMENTATION OF INSPECTIONS WILL BE MAINTAINED ON SITE IN THE "DOCUMENTATION AND PERMITS" BINDER. REPORTS WILL BE SUBMITTED TO THE TOOT PROJECT SUPERVISOR PER THE CONTRACT.
- 7.1.10. THESE INSPECTION REQUIREMENTS DO NOT APPLY TO DEFINABLE AREAS OF THE SITE THAT HAVE MET FINAL STABILIZATION REQUIREMENTS AND HAVE BEEN NOTED IN THE SWPPP
- 7.1.11. TRAINED CERTIFIED INSPECTORS SHALL COMPLETE INSPECTION DOCUMENTATION TO THE BEST OF THEIR ABILITY. FALSIFYING INSPECTION RECORDS OR OTHER DOCUMENTATION OR FAILURE TO COMPLETE INSPECTION DOCUMENTATION SHALL RESULT IN A VIOLATION OF THIS PERMIT AND ANY OTHER APPLICABLE ACTS OR RULES (3.8.5.2.h).

7.2. DULY AUTHORIZED REPRESENTATIVE (7.7.3)

THE PROJECT SUPERVISOR MAY DELEGATE AN INDIVIDUAL AND/OR CONSULTANT TO SIGN EPSC INSPECTIONS REPORTS. FOR SATISFYING SIGNATORY REQUIREMENTS FOR EPSC INSPECTION REPORTS, THE PROJECT SUPERVISOR AND NEWLY AUTHORIZED INDIVIDUAL ACCEPTING RESPONSIBILITY MUST PERFORM THE FOLLOWING:

- 7.2.1. COMPLETE AND SIGN THE TDOT CONSTRUCTION DIVISION EPSC DELEGATION OF AUTHORITY.
- SUBMIT THE EPSC DELEGATION OF AUTHORITY TO THE LOCAL TDEC

PROJECT NO. 07100-1125-94

> STATE OF TENNESSEE DEPARTMENT OF TRANSPORTATION

7.3. MAINTENANCE PRACTICES (3.5.3.1 AND 3.5.7)

- 7.3.1. ALL CONTROLS WILL BE MAINTAINED IN GOOD AND EFFECTIVE OPERATING ORDER. NECESSARY REPAIRS OR MAINTENANCE WILL BE ACCOMPLISHED BEFORE THE NEXT STORM EVENT AND IN NO CASE MORE THAN 24 HOURS AFTER THE NEED IS IDENTIFIED. IN A CASE WHERE THE ACTIVITY IS DEEMED IMPRACTICABLE, ANY SUCH CONDITIONS WILL BE DOCUMENTED (3.5.8.2.e).
- 7.3.2. ALL CONTROLS WILL BE MAINTAINED IN ACCORDANCE WITH TDOT STANDARD DRAWINGS AND GOOD ENGINEERING PRACTICES. (3.5.3.1.b)
- 3.3. SEDIMENT WILL BE REMOVED FROM SEDIMENT TRAPS, SILT FENCE, SEDIMENT BASINS, AND OTHER CONTROLS WHEN THE DESIGN CAPACITY HAS BEEN REDUCED BY 50% (3.5.3.1.e).
- 7.3.4. CHECK DAMS WILL BE INSPECTED FOR STABILITY. SEDIMENT WILL BE REMOVED WHEN DEPTH REACHES ONE-HALF (½) THE HEIGHT OF THE DAM.
- 7.3.5. LITTER, CONSTRUCTION DEBRIS, AND CONSTRUCTION CHEMICALS EXPOSED TO STORMWATER WILL BE PICKED UP AND REMOVED FROM STORMWATER EXPOSURE PRIOR TO ANTICIPATED STORM EVENTS OR BEFORE BEING CARRIED OFF OF THE SITE BY WIND, OR OTHERWISE PREVENTED FROM BECOMING A POLLUTANT SOURCE FOR STORMWATER DISCHARGES. AFTER USE, MATERIALS USED FOR EROSION CONTROL WILL BE REMOVED (3.5.3.1.f).
- 7.3.6. ALL SEEDED AREAS WILL BE CHECKED FOR BARE SPOTS, EROSION WASHOUTS, AND VIGOROUS GROWTH FREE OF SIGNIFICANT WEED INFESTATIONS.
- 7.3.7. THE TDOT PROJECT SUPERVISOR OR THEIR DESIGNEE AND THE CONTRACTOR'S SITE SUPERINTENDENT ARE RESPONSIBLE FOR INSPECTIONS. MAINTENANCE AND REPAIR ACTIVITIES ARE THE RESPONSIBILITY OF THE CONTRACTOR. THE TDOT PROJECT SUPERVISOR OR THEIR DESIGNEE WILL COMPLETE THE INSPECTION REPORTS AND DISTRIBUTE COPIES PER THE CONTRACT.

8. SITE ASSESSMENTS (3.1.2)

QUALITY ASSURANCE SITE ASSESSMENTS OF EROSION PREVENTION AND SEDIMENT CONTROLS SHALL BE PERFORMED ACCORDING TO THE TDOT ENVIRONMENTAL DIVISION COMPREHENSIVE INSPECTIONS OFFICE GUIDELINES.

9. STORMWATER MANAGEMENT (3.5.4)

- 9.1. STORMWATER MANAGEMENT WILL BE HANDLED BY TEMPORARY CONTROLS OUTLINED IN THIS SWPPP AND ANY PERMANENT CONTROLS NEEDED TO MEET PERMANENT STORMWATER MANAGEMENT NEEDS IN THE POST CONSTRUCTION PERIOD. PERMANENT CONTROLS WILL BE SHOWN ON THE PLANS AND NOTED AS PERMANENT.
- 9.2. DESCRIBE ANY SPECIFIC POST-CONSTRUCTION MEASURES THAT WILL CONTROL VELOCITY, POLLUTANTS, AND/OR EROSION (3.5.1.F, 3.5.4): N/A
- 9.3. OTHER ITEMS NEEDING CONTROL (3.5.5)
 - 9.3.1. CONSTRUCTION MATERIALS: THE FOLLOWING MATERIALS OR SUBSTANCES ARE EXPECTED TO BE PRESENT ON THE SITE DURING THE CONSTRUCTION PERIOD. (CHECK ALL THAT APPLY).
 - 9.3.1.1. LUMBER, GUARDRAIL, TRAFFIC CONTROL DEVICES
 - 9.3.1.2. CONCRETE WASHOUT
 - 9.3.1.3. CONCRETE AND CORRUGATED METAL PIPES
 - 9.3.1.4. MINERAL AGGREGATES, ASPHALT
 - 9.3.1.5. 🔀 EARTH
 - 9.3.1.6. X LIQUID TRAFFIC STRIPING MATERIALS, PAINT
 - 9.3.1.7. X ROCK
 - 9.3.1.8. CURING COMPOUND
 - 9.3.1.9. X EXPLOSIVES

 - THESE MATERIALS WILL BE HANDLED AS NOTED IN THIS SWPPP.

9.3.2. WASTE MATERIALS (3.5.5.b)

WASTE MATERIAL (EARTH, ROCK, ASPHALT, CONCRETE, ETC.) NOT REQUIRED FOR THE CONSTRUCTION OF THE PROJECT WILL BE DISPOSED OF BY THE CONTRACTOR. THE CONTRACTOR WILL OBTAIN ANY AND ALL NECESSARY PERMITS INCLUDING, BUT NOT LIMITED TO NPDES, AQUATIC RESOURCES ALTERATION PERMIT(S) CORPS OF ENGINEERS SECTION 404 PERMITS, AND TVA SECTION 26A PERMITS TO DISPOSE OF WASTE MATERIALS.

9.3.3. HAZARDOUS WASTE (3.5.5.c) (7.9)

ALL HAZARDOUS WASTE MATERIALS WILL BE DISPOSED OF IN A MANNER WHICH IS COMPLIANT WITH LOCAL OR STATE REGULATIONS. SITE PERSONNEL WILL BE INSTRUCTED IN THESE PRACTICES, AND THE INDIVIDUAL DESIGNATED AS THE CONTRACTOR'S ON-SITE REPRESENTATIVE WILL BE RESPONSIBLE FOR SEEING THAT THESE PRACTICES ARE FOLLOWED. THE CONTRACTOR WILL OBTAIN ANY AND ALL NECESSARY PERMITS TO DISPOSE OF HAZARDOUS MATERIAL.

9.3.4. SANITARY WASTE (3.5.5.b)

PORTABLE SANITARY FACILITIES WILL BE PROVIDED ON ALL CONSTRUCTION SITES. SANITARY WASTE WILL BE COLLECTED FROM THE PORTABLE UNITS IN A TIMELY MANNER BY A LICENSED WASTE MANAGEMENT CONTRACTOR OR AS REQUIRED BY ANY LOCAL REGULATIONS. THE CONTRACTOR WILL OBTAIN ANY AND ALL NECESSARY PERMITS TO DISPOSE OF SANITARY WASTE.

9.3.5. OTHER MATERIALS

THE FOLLOWING MATERIALS OR SUBSTANCES ARE EXPECTED TO BE PRESENT ON THE SITE DURING THE CONSTRUCTION PERIOD. (CHECK ALL THAT APPLY).

9.3.5.2. PESTICIDES AND/OR HERBICIDES

9.3.5.4. MACHINERY LUBRICANTS (OIL AND GREASE)

THESE MATERIALS WILL BE HANDLED AS NOTED THIS SWPPP.

10. NON-STORMWATER DISCHARGES (3.5.9)

- 10.1. THE FOLLOWING NON-STORMWATER DISCHARGES ARE ANTICIPATED DURING THE COURSE OF THIS PROJECT (CHECK ALL THAT APPLY):
 - 10.1.1. ☑ DEWATERING OF WORK AREAS OF COLLECTED STORMWATER AND GROUND WATER
 - 10.1.2. MATERS USED TO WASH VEHICLES (OF DUST AND SOIL) WHERE DETERGENTS ARE NOT USED AND DETENTION AND/OR FILTERING IS PROVIDED BEFORE THE WATER LEAVES SITE
 - 10.1.3. WATER USED TO CONTROL DUST (3.5.3.1.n)
 - 10.1.4.

 POTABLE WATER SOURCES INCLUDING WATERLINE FLUSHINGS FROM WHICH CHLORINE HAS BEEN REMOVED TO THE MAXIMUM EXTENT PRACTICABLE
 - 10.1.5. X UNCONTAMINATED GROUNDWATER OR SPRING WATER
 - 10.1.6. X FOUNDATION OR FOOTING DRAINS WHERE FLOWS ARE NOT CONTAMINATED WITH POLLUTANTS
- 10.2. ALL ALLOWABLE NON-STORMWATER DISCHARGES WILL BE DIRECTED TO STABLE DISCHARGE STRUCTURES PRIOR TO LEAVING THE SITE. FILTERING OR CHEMICAL TREATMENT MAY BE NECESSARY PRIOR TO DISCHARGE.
- 10.3. THE DESIGN OF ALL IMPACTED EPSC MEASURES RECEIVING FLOW FROM ALLOWABLE NON-STORMWATER DISCHARGES MUST BE DESIGNED TO HANDLE THE VOLUME OF THE NON-STORMWATER COMPONENT.
- 10.4. WASH DOWN OR WASTE DISCHARGE OF CONCRETE TRUCKS WILL NOT BE PERMITTED ON-SITE UNLESS PROPER SETTLEMENT AREAS HAVE BEEN PROVIDED IN ACCORDANCE WITH BOTH STATE AND FEDERAL REGULATIONS.
- 10.5. ARE ANY DISCHARGES ASSOCIATED WITH INDUSTRIAL (NON-CONSTRUCTION STORMWATER) ACTIVITY EXPECTED (3.5.1.h)?
 - YES NO IF YES, SPECIFY THE LOCATION OF THE ACTIVITY AND ITS PERMIT NUMBER.

11. SPILL PREVENTION, MANAGEMENT AND NOTIFICATION (3.5.5.c, 5.1)

- 11.1. SPILL PREVENTION (3.5.5.c)
 - 11.1.1. MATERIAL MANAGEMENT

11.1.1.1. HOUSEKEEPING

ONLY NEEDED PRODUCTS WILL BE STORED ON-SITE BY THE CONTRACTOR. EXCEPT FOR BULK MATERIALS THE CONTRACTOR WILL STORE ALL MATERIALS UNDER COVER AND IN APPROPRIATE CONTAINERS. PRODUCTS MUST BE STORED IN ORIGINAL CONTAINERS AND LABELED. MATERIAL MIXING WILL BE CONDUCTED IN ACCORDANCE

WITH THE MANUFACTURER'S RECOMMENDATIONS. WHEN POSSIBLE, ALL PRODUCTS WILL BE USED COMPLETELY BEFORE PROPERLY DISPOSING OF THE CONTAINER OFF SITE. THE MANUFACTURER'S DIRECTIONS FOR DISPOSAL OF MATERIALS AND CONTAINERS WILL BE FOLLOWED. THE CONTRACTOR'S SITE SUPERINTENDENT WILL INSPECT MATERIALS STORAGE AREAS REGULARLY TO ENSURE PROPER USE AND DISPOSAL. DUST GENERATED WILL BE CONTROLLED IN AN ENVIRONMENTALLY SAFE MANNER. VEGETATION AREAS NOT ESSENTIAL TO THE CONSTRUCTION PROJECT WILL BE PRESERVED AND MAINTAINED AS NOTED ON THE PLANS.

11.1.1.2. HAZARDOUS MATERIALS

PRODUCTS WILL BE KEPT IN ORIGINAL CONTAINERS UNLESS THE CONTAINER IS NOT RESEALABLE. ORIGINAL LABELS AND MATERIAL SAFETY DATA SHEETS WILL BE RETAINED IN A SAFE PLACE TO RELAY IMPORTANT PRODUCT INFORMATION. IF SURPLUS PRODUCT MUST BE DISPOSED OF, MANUFACTURER'S LABEL DIRECTIONS FOR DISPOSAL WILL BE FOLLOWED. MAINTENANCE AND REPAIR OF ALL EQUIPMENT AND VEHICLES INVOLVING OIL CHANGES HYDRAULIC SYSTEM DRAIN DOWN, DE-GREASING OPERATIONS, FUEL TANK DRAIN DOWN AND REMOVAL, AND OTHER ACTIVITIES WHICH MAY RESULT IN THE ACCIDENTAL RELEASE OF CONTAMINANTS WILL BE CONDUCTED ON AN IMPERVIOUS SURFACE AND UNDER COVER DURING WET WEATHER TO PREVENT THE RELEASE OF CONTAMINANTS ONTO THE GROUND. WHEEL WASH WATER WILL BE COLLECTED AND ALLOWED TO SETTLE OUT SUSPENDED SOLIDS PRIOR TO DISCHARGE. WHEEL WASH WATER WILL NOT BE DISCHARGED DIRECTLY INTO ANY STORMWATER SYSTEM OR STORMWATER TREATMENT SYSTEM POTENTIAL PH-MODIFYING MATERIALS SUCH AS: BULK CEMENT, CEMENT KILN DUST, FLY ASH, NEW CONCRETE WASHINGS AND CURING WATERS, CONCRETE PUMPING AND MIXER WASHOUT WATERS WILL BE COLLECTED ON SITE AND MANAGED TO PREVENT CONTAMINATION OF STORMWATER RUNOFF.

11.1.1.3. PRODUCT SPECIFIC PRACTICES

- 11.1.1.3.1. PETROLEUM PRODUCTS: ALL ON-SITE VEHICLES WILL BE MONITORED FOR LEAKS AND RECEIVE REGULAR PREVENTIVE MAINTENANCE TO REDUCE THE CHANCE OF LEAKAGE. PETROLEUM PRODUCTS WILL BE STORED IN TIGHTLY SEALED CONTAINERS WHICH ARE CLEARLY LABELED.
- 11.1.1.3.2. FERTILIZERS: FERTILIZERS WILL BE APPLIED ONLY IN THE AMOUNTS SPECIFIED BY TDOT. ONCE APPLIED, FERTILIZERS WILL BE WORKED INTO THE SOIL TO LIMIT THE EXPOSURE TO STORMWATER. FERTILIZERS WILL BE STORED IN AN ENCLOSED AREA UNDER COVER. THE CONTENTS OF PARTIALLY USED FERTILIZER BAGS WILL BE TRANSFERRED TO SEALABLE CONTAINERS TO AVOID SPILLS.
- 11.1.1.3.3 PAINTS: ALL CONTAINERS WILL BE TIGHTLY SEALED AND STORED WHEN NOT REQUIRED FOR USE. THE EXCESS WILL BE DISPOSED OF ACCORDING TO THE MANUFACTURER'S INSTRUCTIONS AND APPLICABLE STATE AND LOCAL REGULATIONS.
- 11.1.1.3.4 CONCRETE TRUCKS: CONTRACTORS WILL PROVIDE DESIGNATED TRUCK WASHOUT AREAS ON THE SITE. THESE AREAS MUST BE SELF CONTAINED AND NOT CONNECTED TO ANY STORMWATER OUTLET OF THE SITE. UPON COMPLETION OF CONSTRUCTION WASHOUT AREAS WILL BE PROPERLY STABILIZED.

11.2. SPILL MANAGEMENT

11.2.1. IN ADDITION TO THE PREVIOUS HOUSEKEEPING AND MANAGEMENT PRACTICES, THE FOLLOWING PRACTICES WILL BE FOLLOWED FOR SPILL PREVENTION AND CLEANUP IF NECESSARY.

SWPPP 2015 07100-1125-94 S3

YEAR

PROJECT NO.

10 C 37 Div

STATE OF TENNESSEE
DEPARTMENT OF TRANSPORTATION

- 11.2.2. FOR ALL HAZARDOUS MATERIALS STORED ON SITE, THE MANUFACTURER'S RECOMMENDED METHODS FOR SPILL CLEAN UP WILL BE CLEARLY POSTED. SITE PERSONNEL WILL BE MADE AWARE OF THE PROCEDURES AND THE LOCATIONS OF THE INFORMATION AND
- 11.2.3. APPROPRIATE CLEANUP MATERIALS AND EQUIPMENT WILL BE MAINTAINED BY THE CONTRACTOR IN THE MATERIALS STORAGE AREA ON-SITE AND UNDER COVER. AS APPROPRIATE, EQUIPMENT AND MATERIALS MAY INCLUDE ITEMS SUCH AS BOOMS, DUST PANS, MOPS, RAGS, GLOVES, GOGGLES, KITTY LITTER, SAND, SAWDUST, AND PLASTIC AND METAL TRASH CONTAINERS SPECIFICALLY FOR CLEAN UP PURPOSES.
- 11.2.4. ALL SPILLS WILL BE CLEANED IMMEDIATELY AFTER DISCOVERY AND THE MATERIALS DISPOSED OF PROPERLY. THE SPILL AREA WILL BE KEPT WELL VENTILATED AND PERSONNEL WILL WEAR APPROPRIATE PROTECTIVE CLOTHING TO PREVENT INJURY FROM CONTACT WITH A HAZARDOUS SUBSTANCE.
- 11.2.5. THE CONTRACTOR'S SITE SUPERINTENDENT WILL BE THE SPILL PREVENTION AND CLEANUP COORDINATOR. THE CONTRACTOR IS RESPONSIBLE FOR ENSURING THAT THE SITE SUPERINTENDENT HAS HAD APPROPRIATE TRAINING FOR HAZARDOUS MATERIALS HANDLING, SPILL MANAGEMENT, AND CLEANUP.
- 11.2.6. IF SPILLS REPRESENT AN IMMINENT THREAT OF ESCAPING THE SITE AND ENTERING RECEIVING WATERS, PERSONNEL WILL RESPOND IMMEDIATELY TO CONTAIN THE RELEASE AND NOTIFY THE SUPERINTENDENT AFTER THE SITUATION HAS BEEN STABILIZED.
- 11.2.7. IF OIL SHEEN IS OBSERVED ON SURFACE WATER (E.G. SETTLING PONDS, DETENTION PONDS, SWALES), ACTION WILL BE TAKEN IMMEDIATELY TO REMOVE THE MATERIAL CAUSING THE SHEEN. THE CONTRACTOR WILL USE APPROPRIATE MATERIALS TO CONTAIN AND ABSORB THE SPILL. THE SOURCE OF THE OIL SHEEN WILL ALSO BE IDENTIFIED AND REMOVED OR REPAIRED AS NECESSARY TO PREVENT
- 11.2.8. IF A SPILL OCCURS THE SUPERINTENDENT OR THE SUPERINTENDENT'S DESIGNEE WILL BE RESPONSIBLE FOR COMPLETING THE SPILL REPORTING FORM AND FOR REPORTING THE SPILL TO THE TDOT PROJECT SUPERVISOR
- 11.2.9. SPILL RESPONSE EQUIPMENT WILL BE INSPECTED AND MAINTAINED BY THE CONTRACTOR AS NECESSARY TO REPLACE ANY MATERIALS USED IN SPILL RESPONSE ACTIVITIES.

11.3. SPILL NOTIFICATION (5.1)

WHERE A RELEASE CONTAINING A HAZARDOUS SUBSTANCE IN AN AMOUNT EQUAL TO OR IN EXCESS OF A REPORTABLE QUANTITY ESTABLISHED UNDER EITHER 40 CFR 117 OR 40 CFR 302 OCCURS DURING A 24 HOUR PERIOD:

- 11.3.1. THE TDOT PROJECT SUPERVISOR IS RESPONSIBLE FOR NOTIFYING THE REGIONAL ENVIRONMENTAL COORDINATOR OR ASSISTANT REGIONAL ENVIRONMENTAL COORDINATOR AS SOON AS HE OR SHE HAS KNOWLEDGE OF THE DISCHARGE.
- 11.3.2. THE TDOT REGIONAL ENVIRONMENTAL COORDINATOR WILL NOTIFY THE LOCAL TDEC ENVIRONMENTAL FIELD OFFICE AND ANY OTHER APPLICABLE REGULATORY AGENCIES WITHIN 24 HOURS OF THE SPILL.
- 11.3.3. A WRITTEN DESCRIPTION OF THE RELEASE, DATE OF RELEASE AND CIRCUMSTANCES LEADING TO THE RELEASE, WHAT ACTIONS WERE TAKEN TO MITIGATE EFFECTS OF THE RELEASE, AND STEPS TAKEN TO MINIMIZE THE CHANCE OF FUTURE OCCURRENCES WILL BE SUBMITTED TO THE APPROPRIATE TDEC ENVIRONMENTAL FIELD OFFICE WITHIN 14 DAYS OF KNOWLEDGE OF THE RELEASE.
- 11.3.4. THE SWPPP MUST BE MODIFIED WITHIN 14 DAYS OF KNOWLEDGE OF THE RELEASE PROVIDING A DESCRIPTION OF THE RELEASE, CIRCUMSTANCES LEADING TO THE RELEASE, AND THE DATE OF RELEASE. THE SWPPP WILL BE REVIEWED AND MODIFIED AS NECESSARY TO IDENTIFY MEASURES TO PREVENT THE REOCCURRENCE OF SUCH RELEASES AND TO RESPOND TO SUCH RELEASES.

12. <u>Record-Keeping</u>

12.1. REQUIRED RECORDS

TDOT OR THEIR DESIGNEE WILL MAINTAIN AT THE SITE THE FOLLOWING RECORDS OF CONSTRUCTION ACTIVITIES (3.5.3.1.m) (6.2.1):

12.1.1. THE DATES WHEN MAJOR GRADING ACTIVITIES OCCUR

- 12.1.2. THE DATES WHEN CONSTRUCTION ACTIVITIES TEMPORARILY OF PERMANENTLY CEASE ON A PORTION OF THE SITE
- 12.1.3. THE DATES WHEN STABILIZATION MEASURES ARE INITIATED
- 12.1.4. RECORDS OF TWICE WEEKLY EPSC INSPECTION REPORTS AND CORRECTIVE MEASURES
- 12.1.5. RECORDS OF QUALITY ASSURANCE SITE ASSESSMENTS
- 12.1.6. COPY OF SITE EPSC INSPECTOR'S TDEC LEVEL 1 CERTIFICATION
- 12.1.7. RAINFALL MONITORING PLAN (3.5.3.1.o):

12.1.7.1. EQUIPMENT

AT A MINIMUM, THE CONTRACTOR WILL INSTALL A FENCE POST TYPE RAIN GAUGE TO MEASURE RAINFALL. THE STANDARD FENCE POST RAIN GAUGE WILL BE A WEDGE-SHAPED GAUGE THAT MEASURES UP TO 6 INCHES OF RAINFALL. AN ENGLISH SCALE WILL BE PROVIDED ON ONE FACE, WITH A METRIC SCALE ON THE OTHER FACE. GRADUATION WILL BE PERMANENTLY MOLDED IN DURABLE WEATHER-RESISTANT PLASTIC. THE MINIMUM GRADUATION WILL BE 0.01 INCH (OR 0.1MM). AN ALUMINUM BRACKET WITH SCREWS MAY BE USED TO MOUNT THE GAUGE ON A WOODEN SUPPORT.

12.1.7.2. LOCATION

THE RAIN GAUGE WILL BE LOCATED AT OR ALONG THE PROJECT SITE, AS DEFINED IN THE NOI OF THE NPDES PERMIT, IN AN OPEN AREA SUCH THAT THE MEASUREMENT WILL NOT BE INFLUENCED BY OUTSIDE FACTORS (I.E. OVERHANGS, GUTTER, TREES, ETC). AT LEAST ONE RAIN GAUGE PER LINEAR MILE IS REQUIRED ALONG (AS MEASURED ALONG THE CENTERLINE OF THE PRIMARY ALIGNMENT) THE PROJECT WHERE CLEARING, GRUBBING, EXCAVATION, GRADING, CUTTING OR FILLING IS ACTIVELY PERFORMED, OR EXPOSED SOIL HAS NOT YET BEEN PERMANENTLY STABILIZED.

12.1.7.3. METHODS

- 12.1.7.3.1. RAINFALL MONITORING WILL BE INITIATED PRIOR TO CLEARING, GRUBBING, EXCAVATION. GRADING, CUTTING, OR FILLING, EXCEPT AS SUCH MINIMAL CLEARING MAY BE NECESSARY TO INSTALL A RAIN GAUGE IN AN OPEN AREA THE RAIN GAUGE WILL BE CHECKED FOR OPERATIONAL SOUNDNESS DAILY (DURING NORMAL BUSINESS HOURS) IN WET TIMES AND WEEKLY IN DRY TIMES. GAUGES WILL BE REPAIRED OR REPLACED ON THE SAME DAY IF FOUND TO BE NON-OPERATIONAL OR MISSING.
- 12.1.7.3.2. EACH RAIN GAUGE WILL BE READ (FOR DETAILED RECORDS OF RAINFALL) AND EMPTIED AFTER EVERY RAINFALL EVENT OCCURRING ON THE PROJECT SITE AT APPROXIMATELY THE SAME TIME OF THE DAY (DURING NORMAL BUSINESS HOURS). DURING PERIODS OF DRY CONDITIONS, IT WILL NOT BE NECESSARY TO READ THE RAIN GAUGE EVERY DAY. IN LIEU OF THIS REQUIREMENT ON WEEKENDS AND ON STATE HOLIDAYS, THE RAIN GAUGES CAN BE EMPTIED THE NEXT BUSINESS DAY AND A REFERENCE SITE USED FOR A RECORD OF DAILY AMOUNT OF PRECIPITATION FOR THOSE DAYS. A REFERENCE SITE IS THE DOCUMENTATION FROM THE CLOSEST GAUGE WITHIN PROXIMITY OF THE PROJECT FROM A RECOGNIZED SOURCE SUCH AS THE NOAA NATIONAL WEATHER SERVICE.
- 12.1.7.3.3. DETAILED RECORDS WILL BE RECORDED OF RAINFALL EVENTS INCLUDE DATES, AMOUNTS OF RAINFALL, AND THE APPROXIMATE DURATION (OR THE STARTING AND ENDING TIMES). THE RAINFALL RECORDS SHALL BE RECORDED ON THE TDOT RAINFALL RECORD SHEET AND SHALL BE MAINTAINED IN THE "DOCUMENTATION AND PERMITS" BINDER.
- 12.1.7.3.4. IF, IN THE EVENT THAT THE RAINFALL EVENT IS STILL IN PROGRESS AT THE DAILY RECORDING TIME, THE GAUGE WILL BE EMPTIED AND THE

RECORD WILL INDICATE THAT THE STORM EVENT WAS STILL IN PROGRESS.

12.1.7.3.5. RAIN GAUGE INFORMATION (DETAILED RECORDS), INCLUDING THE LOCATION OF THE NEAREST OUTFALL, WILL BE RECORDED ON THE EPSC INSPECTION REPORT FORMS AT THE TIME OF MEASUREMENT.

12.2. KEEPING PLANS CURRENT (3.4)

TDOT OR THEIR DESIGNEE WILL MODIFY AND UPDATE THE SWPPP WHEN ANY OF THE FOLLOWING CONDITIONS APPLY:

- 12.2.1. WHENEVER THERE IS A CHANGE IN THE SCOPE OF THE PROJECT THAT WOULD BE EXPECTED TO HAVE A SIGNIFICANT EFFECT ON THE DISCHARGE OF POLLUTANTS TO THE WATERS OF THE STATE AND WHICH HAS NOT OTHERWISE BEEN ADDRESSED IN THE SWPPP;
- 12.2.2. WHENEVER INSPECTIONS OR INVESTIGATIONS BY SITE OPERATORS, LOCAL STATE, OR FEDERAL OFFICIALS INDICATE THE SWPPP IS PROVING INEFFECTIVE IN ELIMINATING OR SIGNIFICANTLY MINIMIZING POLLUTANTS FROM CONSTRUCTION ACTIVITY SOURCES, OR IS OTHERWISE NOT ACHIEVING THE GENERAL OBJECTIVES OF CONTROLLING POLLUTANTS IN STORMWATER DISCHARGES ASSOCIATED WITH CONSTRUCTION ACTIVITY; WHERE LOCAL, STATE, OR FEDERAL OFFICIALS DETERMINE THAT THE SWPPP IS INEFFECTIVE IN ELIMINATING OR SIGNIFICANTLY MINIMIZING POLLUTANT SOURCES, A COPY OF ANY CORRESPONDENCE TO THAT EFFECT MUST BE RETAINED IN THE SWPPP:
- 12.2.3. WHEN ANY NEW OPERATOR AND/OR SUB-OPERATOR IS ASSIGNED OR RELIEVED OF THEIR RESPONSIBILITY TO IMPLEMENT A PORTION OF
- 12.2.4. TO PREVENT A NEGATIVE IMPACT TO LEGALLY PROTECTED STATE OR FEDERALLY LISTED OR PROPOSED THREATENED OR ENDANGERED AQUATIC FAUNA;
- 12.2.5. WHEN THERE IS A CHANGE IN CHEMICAL TREATMENT METHODS INCLUDING: USE OF DIFFERENT TREATMENT CHEMICALS, DIFFERENT DOSAGE OR APPLICATION RATES OR A DIFFERENT AREA OF APPLICATION NOT SPECIFIED ON THE EPSC PLANS; OR
- 12.2.6. WHEN A TMDL IS DEVELOPED FOR THE RECEIVING WATERS FOR A POLLUTANT OF CONCERN (SILTATION AND/OR HABITAT ALTERATION)

12.3. MAKING PLANS ACCESSIBLE

- 12.3.1. TDOT WILL RETAIN A COPY OF THIS SWPPP (INCLUDING A COPY OF THE "DOCUMENTATION AND PERMITS" BINDER AT THE CONSTRUCTION SITE (OR OTHER LOCATION ACCESSIBLE TO TDEC AND THE PUBLIC) FROM THE DATE CONSTRUCTION COMMENCES TO THE DATE OF FINAL STABILIZATION. TDOT WILL HAVE A COPY OF THE SWPPP AVAILABLE AT THE LOCATION WHERE WORK IS OCCURRING ON-SITE FOR THE USE OF OPERATORS AND THOSE IDENTIFIED AS HAVING RESPONSIBILITIES UNDER THE SWPPP WHENEVER THEY ARE ON THE CONSTRUCTION SITE (6.2).
- 12.3.2. PRIOR TO THE INITIATION OF LAND DISTURBING ACTIVITIES AND UNTIL THE SITE HAS MET THE FINAL STABILIZATION CRITERIA, TDOT OR THEIR DESIGNEE WILL POST A NOTICE NEAR THE MAIN ENTRANCE OF THE CONSTRUCTION SITE WITH THE FOLLOWING INFORMATION (3.3.3)
 - 12.3.2.1. A COPY OF THE NOTICE OF COVERAGE (NOC) WITH THE NPDES PERMIT NUMBER FOR THE PROJECT;
 - 12.3.2.2. THE INDIVIDUAL NAME. COMPANY NAME. E-MAIL ADDRESS (IF APPLICABLE) AND TELEPHONE NUMBER OF THE LOCAL PROJECT SITE OWNER AND OPERATOR CONTACT;
 - 12.3.2.3. A BRIEF DESCRIPTION OF THE PROJECT: AND
 - 12.3.2.4. THE LOCATION OF THE SWPPP.
- 12.3.3. ALL INFORMATION DESCRIBED IN SECTION 10.3.2 MUST BE MAINTAINED IN LEGIBLE CONDITION. IF POSTING THIS INFORMATION NEAR A MAIN ENTRANCE IS INFEASIBLE DUE TO SAFETY CONCERNS, THE NOTICE SHALL BE POSTED IN A LOCAL BUILDING. THE NOTICE MUST BE PLACED IN A PUBLICLY ACCESSIBLE LOCATION WHERE CONSTRUCTION IS ACTIVELY UNDERWAY AND MOVED AS NECESSARY.

12.4. NOTICE OF TERMINATION (8.0)

12.4.1. WHEN ALL STORMWATER DISCHARGES FROM CONSTRUCTION ACTIVITIES THAT ARE AUTHORIZED BY THE PERMIT ARE ELIMINATED BY FINAL STABILIZATION, TDOT WILL SUBMIT A NOTICE OF TERMINATION (NOT) THAT IS SIGNED IN ACCORDANCE WITH THE PERMIT TO THE TDEC CENTRAL OFFICE IN NASHVILLE, TN.

201 07100-1125-94

YEAR

PROJECT NO.

STATE OF TENNESSEE DEPARTMENT OF TRANSPORTATION

 TYPE
 YEAR
 PROJECT NO.
 SHEET NO.

 SWPPP
 2015
 07100-1125-94
 S5

12.4.2. FOR THE PURPOSES OF THE CERTIFICATION REQUIRED BY THE NOT, THE ELIMINATION OF STORMWATER DISCHARGES ASSOCIATED WITH THE CONSTRUCTION ACTIVITY MEANS THE FOLLOWING:

- 12.4.2.1. ALL EARTH-DISTURBING ACTIVITIES ON THE SITE ARE COMPLETED AND ALL DISTURBED SOILS AT THE PORTION OF THE CONSTRUCTION SITE WHERE THE OPERATOR HAD CONTRO. HAVE BEEN FINALLY STABILIZED; AND
- 12.4.2.2. ALL CONSTRUCTION MATERIALS, WASTE AND WASTE HANDLING DEVICES, AND ALL EQUIPMENT, AND VEHICLES THAT WERE USED DURING CONSTRUCTION HAVE BEEN REMOVE) AND PROPERLY DISPOSED; AND
- 12.4.2.3. ALL STORMWATER CONTROLS THAT WERE INSTALLED AND MAINTAINED DURING CONSTRUCTION, EXCEPT THOSE THAT ARE INTENDED FOR LONG-TERM USE FOLLOWING TERMINATION OF PERMIT COVERAGE, HAVE BEEN REMOVE); AND
- 12.4.2.4. ALL POTENTIAL POLLUTANTS AND POLLUTANT GENERATING ACTIVITIES ASSOCIATED WITH CONSTRUCTION HAVE BEEN REMOVED; AND
- 12.4.2.5. THE PERMITTEE HAS IDENTIFIED WHO IS RESPONSIBLE FOR ONGOING MAINTENANCE OF ANY STORMWATER CONTROLS LEFT OIL THE SITE FOR LONG-TERM USE FOLLOWING TERMINATION OF PERMIT COVERAGE; AND
- 12.4.2.6. TEMPORARY EPSC MEASURES HAVE BEEN OR WILL BE REMOVED AT AN APPROPRIATE TIME TO ENSURE FINAL STABILIZATION IS MAINTAINED; AND
- 12.4.2.7. ALL STORMWATER DISCHARGES ASSOCIATED WITH CONSTRUCTION ACTIVITIES FROM THE IDENTFIED SITE THAT ARE AUTHORIZED BY A NPDES GENERAL PERMIT HAVE OTHERWSE BEEN ELIMINATED FROM THE PORTION OF THE CONSTRUCTION SITE WHERE THE OPERATOR HAD CONTRO...

12.5. RETENTION OF RECORDS (6.2)

TOOT WILL RETAIN COPIES OF THE SWPPP, ALL REPORTS REQUIRED BY THE PERMIT, AND RECORDS OF ALL DATA USED TO COMPLETE THE NOTICE OF INTENT FOR THE PROJECT FOR A PERIOD OF AT LEAST THREE (3) YEARS FROM THE DATE THE NOT WAS FILED.

13. SITE WIDE/PRIMARY PERMITTEE CERTIFICATION (7.7.5)

I CERTIFY UNDER PENALTY OF IAW THAT THIS DOCUMENT AND ALL ATTACHMENTS WERE PREPARED UNDER MY DIRECTION OR SUPERVISION IN ACCORDANCE WITH A SYSTEM DESIGNED TO ASSURETHAT QUALIFIED PERSONNEL PROPERLY GATHER AND EVALUATE THE INFORMATION SUBMITTED. BASED ON MY INQUIRY OF THE PERSON OR PERSONS WHO MANAGE THE SYSTEM, OR THOSE PERSONS DIRECTLY RESPONSIBLE FOR GATHERINGTHE INFORMATION, THE INFORMATION SUBMITTED IS, TO THE BEST OF MY KNOWLEDGE AND BELIEF, TRUE, ACCURATE, AND COMPLETE. I AM AWARE THAT THERE ARE SIGNIFICANT PENALTIES FOR SUBMITTING FALSE INFORMATON, INCLUDING THE POSSIBILITY OF FINE AND IMPRISONMENT FOR KNOWING VIOLATIONS.

£0,	
AUTHORIZED	TDOT PERSONNEL SIGNATURE (3.3.1)

JIM OZMENT PRINTED NAME

ENVIRONMENTAL DIVISION DIRECTOR

TITLE

04-06-2015

DATE

14. SECONDARY PERMITTEE (OPERATOR) CERTIFICATION (7.7.6)

I CERTIFY UNDER PENALTY OF LAW THAT I HAVE REVIEWED THIS DOCUMENT, ANY ATTACHMENTS. AND THE SWPPP REFERENCED ABOVE. BASED ON MY INQUIRY OF THE CONSTRUCTION SITE OWNER/DEVELOPER IDENTIFIED ABOVE AND/OR MY INQUIRY OF THE PERSON DIRECTLY RESPONSIBLE FOR ASSEMBLING THIS NOI AND SWPPP, I BELIEVE THE INFORMATION SUBMITTED IS ACCURATE. I AM AWARE THAT THIS NOI, IF APPROVED, MAKES THE ABOVE-DESCRBED CONSTRUCTION ACTIVITY SUBJECT TO NPDES PERMIT NUMBER TNR100000, AND THAT CERTAIN OF MY ACTIVITIES ON-SITE ARE THEREBY REGULATED. I AM AWARE THAT THERE ARE SIGNIFICANT PENALTIES, INCLUDING THE POSSIBILITY OF FINE AND IMPRISONMENT FOR KNOWING VIOLATIONS, AND FOR FAILURE TO COMPLY WITH THESE PERMIT REQUIREMENTS.

AUTHORIZED OPERATOR (CONTRACTOR) SIGNATURE (3.3.1)	
PRINTED NAME	
TITLE	
DATE	

15. ENVIRONMENTAL PERMITS (9.0)

LIST ALL ENVIRONMENTAL PERMITS AND EXPIRATION DATES FOR PROJECT (TO BE COMPLETE! AT THE ENVIRONMENTAL PRECONSTRUCTION MEETING BY TDOT CONSTRUCTION OR THEIR DESIGNEE):

PERMIT	YES OR NO	PERMIT OR TRACKING NO.	EXPIRATION DATE*
TDEC ARAP	YES		
CORPS 0F ENGINEERS (COE)	YES		
TVA 26A	YES		
TDEC CGP	YES		
OTHER:	NO		

*THE TDOT ENVIRONMENTAL DIVISION MUST BE NOTIFIED SIX MONTHS PRIOR TO PERMIT EXPIRATION DATE.

STATE OF TENNESSEE DEPARTMENT OF TRANSPORTATIO

STORMWATER POLLUTION PREVENTION PLAN

3/25/2015 N:56:27 AM

TENNESSEE D.O.T.
DESIGN DIVISION

4.2.3 OUTFALL TABLE (3.5.1.d, 5.4.1.f)

EPSC STAGE	OUTFALL LABEL	SUB OUT- FALL	STATION CL, LT OR RT	SLOPE WITHIN ROW (%)	STAGE 1 (P1) DRAINAGE AREA (AC)	STAGE 2 (P2) DRAINAGE AREA (AC)	STAGE 3 (P3) DRAINAGE AREA (AC)	SEDIMENT BASIN OR EQUIVALENT MEASURE(S) (YES, NO OR N/A)	RECEIVING NATURAL RESOURCE NAME OR LABEL	COMMENTS
1,2,3	1		107+15 LT	8	1.3	1.3	1.3	N/A	STR-2	
1,2,3	2		112+40 LT	10	78.0**	78.0**	78.0**	N/A	STR-5	
1		2A	112+55 LT	4	0.8			N/A	STR-5	
1		2B	113+30 LT	3	2.0			N/A	STR-5	
1		2C	113+40 RT	3	0.1			N/A	STR-5	
1		2D	112+55 RT	4	0.8			N/A	STR-5	
2,3		2E	112+50 LT	4		0.4	0.4	N/A	STR-5	
2,3		2F	113+60 LT	3		0.4	0.4	N/A	STR-5	
2,3		2G	112+45 RT	3		0.4	0.4	N/A	STR-5	
1,2,3	3		121+15 LT	1	6.0	6.0	6.0	N/A	N/A	OUTLET OF PIPE NOT FOUND.
1,2,3		ЗА	121+15 CL	0.5	1.1	1.1	1.1	N/A	N/A	OUTLET OF PIPE NOT FOUND.

^{*} SEE COMMENTS SECTION FOR ADDITIONAL INFORMATION REGARDING DRAINAGE AREA.

ALL UNUSED FIELDS WITHIN THE OUTFALL TABLE ARE TO BE SHADED OR HATCHED TO INDICATE THEIR NON-USAGE.

TYPE YEAR PROJECT NO. SHEET NO.

SWPPP 2015 07100-1125-94 S6

STATE OF TENNESSEE
DEPARTMENT OF TRANSPORTATION

^{**} OFF SITE FLOW TO BE DIVERTED THROUGH PROJECT BY USE OF EXISTING CULVERTS OR ANY OTHER MEANS NECESSARY.

SWPPP INDEX OF SHEETS

DES	SCRIPTION SCRIPTION	SHT.
1.	SWPPP REQUIREMENTS	S-1
2.	SITE DESCRIPTION	S-1
3.	ORDER OF CONSTRUCTION ACTIVITIES	S-1
4.	STREAM, OUTFALL, WETLAND, TMDL AND ECOLOGY INFORMATION	S-1
5.	EROSION PREVENTION AND SEDIMENT CONTROL (EPSC) MEASURES	S-2
6.	CONSTRUCTION SUPPORT ACTIVITIES – BORROW AND WASTE AREAS	S-2
7.	MAINTENANCE AND INSPECTION	S-2
8.	SITE ASSESSMENTS	S-3
9.	STORMWATER MANAGEMENT	S-3
10.	NON-STORMWATER DISCHARGES	S-3
11.	SPILL PREVENTION, MANAGEMENT AND NOTIFICATION	S-3
12.	RECORD-KEEPING	S-4
13.	SITE WIDE/PRIMARY PERMITTEE CERTIFICATION	S-5
	SECONDARY PERMITTEE (OPERATOR) CERTIFICATION	
15.	ENVIRONMENTAL PERMITS	S-5
16.	OUTFALL TABLE	S-6
NO.	TE: CITATIONS IN PARENTHESIS INDICATE SECTIONS OF THE CURRENT (GP.

1. SWPPP REQUIREMENTS ((3.0)
-------------------------	-------

- 1.1. HAS THE SWPPP TEMPLATE BEEN PREPARED BY AN INDIVIDUAL THAT HAS THE FOLLOWING CERTIFICATIONS (3.1.1)?
 - YES ☑ NO ☐ (CHECK ALL THAT APPLY BELOW)
 - 1.1.1.

 CERTIFIED PROFESSIONAL IN EROSION AND SEDIMENT CONTROL (CPESC); OR
 - 1.1.2. TDEC LEVEL II
- 1.2. DO THE EPSC PLANS INVOLVE STRUCTURAL DESIGN, HYDRAULIC, HYDROLOGIC OR OTHER ENGINEERING CALCULATIONS FOR EPSC STRUCTURAL MEASURES (SEDIMENT BASINS, ETC.)?(3.1.1)? YES 🔲 NO 🔀 IF YES, HAVE THE EPSC PLANS BEEN PREPARED, STAMPED AND CERTIFIED BY A LICENSED PROFESSIONAL ENGINEER OR LANDSCAPE ARCHITECT? ☐YES ☐ NO
- 1.3. DO THE PROJECT STORMWATER OUTFALLS DIRECTLY DISCHARGE INTO THE FOLLOWING (5.4.1)? YES ■ NO ■ (CHECK ALL THAT APPLY BELOW)
 - 1.3.1. IMPAIRED WATERS (303d FOR SILTATION OR HABITAT ALTERATION) 1.3.2. T KNOWN EXCEPTIONAL TENNESSEE WATERS
 - IF YES TO SECTION 1.3. HAVE THE EPSC PLANS BEEN PREPARED BY AN INDIVIDUAL WHO HAS COMPLETED TDEC LEVEL II? (5.4.1.b)
- ☐YES ☐ NO ☐ N/A (MAY 23, 2013 CGP EXEMPTION); AND IF YES TO SECTION 1.3, HAS THE SWPPP TEMPLATE BEEN PREPARED BY AN
- INDIVIDUAL WHO HAS COMPLETED TDEC LEVEL II? (5.4.1.b) □YES □ NO □ N/A (MAY 23, 2013 CGP EXEMPTION)

2. SITE DESCRIPTION (3.5.1)

- 2.1. PROJECT LIMITS (3.5.1.g): REFER TO TITLE SHEET
- 2.2. PROJECT DESCRIPTION (3.5.1.a):

TITLE: I-75: Over Koppers Road (NBL) and SR-63 (SBL)

COUNTY: Campbell

PIN: 115642.00

- 2.3. SITE MAP(S) (3.5.1.g): REFER TO TITLE SHEET
- 2.4. DESCRIPTION OF EXISTING SITE TOPOGRAPHY (3.5.1.d): REFER TO EXISTING CONTOURS SHEET(S) 9 & 10, USGS QUAD MAP, AND THE OUTFALL TABLE IN SECTION 4.2.3 BELOW.
- 2.5. MAJOR SOIL DISTURBING ACTIVITIES (3.5.1.b) (CHECK ALL THAT APPLY):
 - 2.5.1. CLEARING AND GRUBBING
 - 2.5.2. X EXCAVATION
 - 2.5.3. CUTTING AND FILLING
 - 2.5.4. FINAL GRADING AND SHAPING
 - 2.5.5. X UTILITIES

2.6. TOTAL PROJECT AREA (3.5.1.c): 32.7 ACRES

- 2.7. TOTAL AREA TO BE DISTURBED (3.5.1.c): 4.9 ACRES IF GREATER THAN 50 ACRES, HAS CONSTRUCTION PROJECT PHASING BEEN SPECIFIED IN SECTION 3 BELOW AND IN THE PLANS (3.5.3.1.k)? YES 🔲 NO 🔲 N/A 🛛
- 2.8. ARE THERE ANY SEASONAL LIMITATIONS ON WORK? YES 🔲 NO 🔀 IF YES, DESCRIBE AND LIST THE CORRESPONDING PLAN SHEET:
- 2.9. WAS ROW FINALIZED PRIOR TO FEBRUARY 1, 2010 (4.1.2.2)? (DATE) NO 🛛

IF ROW WAS FINALIZED PRIOR TO FEBRUARY 1, 2010, THIS PROJECT IS CONSIDERED A PRE-APPROVED SITE (4.1.2.2)

- 2.10. ARE UTILITIES INCLUDED IN THE CONTRACT? YES 🔀 NO 🔲
- 2.11. SOIL PROPERTIES (3.5.1.e)(4.1.1).
 - SOIL PROPERTIES FOR THE PRIMARY SOILS ARE LISTED IN THE TABLE BELOW.

SOIL PROPERTIES					
PRIMARY SOIL NAME	HSG	% OF SITE	ERODIBILITY (k value)		
Lilly Fine Sandy Loam (LyC)	В	20.5	0.20		
Muskingum Seequoia-Petros Complex (MkF)	С	57.5	0.37		
Imprevious Areas	N/A	22.0	N/A		

- 2.12. IS ACID PRODUCING ROCK (APR) (i.e. PYRITE) LOCATED WITHIN THE PROJECT LIMITS? YES ☐ NO 🖾
 - 2.12.1. IF YES TO SECTION 2.12, HAVE APR LOCATIONS BEEN IDENTIFIED WITHIN THE CONSTRUCTION PLANS AND/OR THE GEOTECHNICAL REPORT? ☐YES ☐ NO; AND
 - 2.12.2. IF YES TO SECTION 2.12.1, HAS A SPECIAL HANDLING PLAN AND/OR ADAPTIVE MANAGEMENT PLAN (AMP) BEEN PREPARED FOR THE PROJECT? ☐YES ☐ NO ☐ N/A (TDOT SP107L WILL BE APPLIED.)
- 2.13. PROJECT RUNOFF COEFFICIENTS AND AREA PERCENTAGES (3.5.1.f).

RUNOFF COEFFICIENTS FOR EXISTING CONDITIONS				
AREA TYPE	AREA(AC)	PERCENTAGE OF TOTAL AREA (%)	RUNOFF CN	C FACTOR
Lilly Fine Sandy Loam (LyC)	6.7	20.5	61	N/A
Muskingum Sequoia-Petros C0omplex (MkF)	18.8	57.5	74	N/A
Imprevious Areas	22.0	98	N/A	
WEIGHTED CURVE NUMBER OR C-FACTOR = 77 N/A				

RUNOFF COEFFI	CIENTS FOR P	OST-CONSTRUCT	ON CONDITIO	NS
AREA TYPE	AREA(AC)	PERCENTAGE OF TOTAL AREA (%)	RUNOFF CN	C FACTOR
Lilly Fine Sandy Loam (LyC)	6.3	19.3	61	N/A
Muskingum Sequoia-Petros C0omplex (MkF)	17.7	54.1	74	N/A
Imprevious Areas	8.7	26.6	98	N/A
WEIGHTED CURVE N	78	N/A		

3. ORDER OF CONSTRUCTION ACTIVITIES (3.5.1.b, 3.5.2.a):

- 3.1. SPECIAL SEQUENCING REQUIREMENTS (SEE SHEETS (N/A)
- 3.2. INSTALL STABILIZED CONSTRUCTION EXITS.
- 3.3. INSTALL PERIMETER PROTECTION WHERE RUNOFF SHEETS FROM THE SITE.
- 3.4. INSTALL INITIAL EPSC (EROSION PREVENTION AND SEDIMENT CONTROL) MEASURES.
- 3.5. PERFORM CLEARING AND GRUBBING (NOT MORE THAN 15 DAYS PRIOR TO GRADING OR EARTH-MOVING. REFER TO THE STABILIZATION PRACTICES
- 3.6. REMOVE AND STORE TOPSOIL.
- 3.7. STABILIZE DISTURBED AREAS WITHIN 14 DAYS OF COMPLETING ANY STAGE AND/OR PHASE OF ACTIVITY.
- 3.8. INSTALL UTILITIES, STORM SEWERS, CULVERTS AND BRIDGE STRUCTURES.
- 3.9. INSTALL INLET AND CULVERT PROTECTION ONCE STRUCTURES ARE IN PLACE AND CAPABLE OF INTERCEPTING FLOW.
- 3.10. PERFORM FINAL GRADING AND INSTALL BASE STONE.
- 3.11. COMPLETE FINAL PAVING AND SEALING OF CONCRETE.
- 3.12. INSTALL TRAFFIC CONTROL AND PROTECTION DEVICES.
- 3.13. COMPLETE FINAL STABILIZATION (TOPSOIL, SEEDING, MULCH, EROSION CONTROL BLANKET, SOD, ETC.)
- 3.14. REMOVE TEMPORARY EROSION CONTROLS AND ACCUMULATED SEDIMENT FROM AREAS THAT HAVE ESTABLISHED AT LEAST 70 PERCENT PERMANENT VEGETATIVE COVER.
- 3.15. RE-STABILIZE AREAS DISTURBED BY REMOVAL ACTIVITIES.

4. STREAM, OUTFALL, WETLAND, TMDL AND ECOLOGY INFORMATION

- 4.1. STREAM INFORMATION
 - 4.1.1. WILL CONSTRUCTION AND/OR EROSION PREVENTION AND SEDIMENT CONTROLS IMPACT ANY STREAMS WITHIN THE PROJECT LIMITS? YES 🛛 NO 🗌
 - 4.1.2. IF NO TO SECTION 4.1.1, WILL THIS PROJECT DISCHARGE INTO STATE WATERS THAT ARE LESS THAN OR EQUAL TO 1 FLOW MILE DOWN GRADIENT OF THE PROJECT LIMITS? YES ☐ NO ☐
 - 4.1.3. IF YES TO SECTION 4.1.2, HAVE ANY OF THE RECEIVING WATERS DOWN GRADIENT BEEN CLASSIFIED BY TDEC AS FOLLOWS (CHECK ALL THAT
 - 4.1.3.1. 303d IMPAIRED FOR SILTATION
 - 4.1.3.2. 303d IMPAIRED FOR HABITAT ALTERATION
 - 4.1.3.3.
 HIGH QUALITY WATERS OR KNOWN EXCEPTIONAL TENNESSEE WATERS (KETW)
 - 4.1.4. RECEIVING STREAMS (3.5.1.j).

	RECEIVING STREAM INFORMATION				
NATURAL RESOURCE LABEL	NAME OF RECEIVING NATURAL RESOURCE	303d IMPAIRED FOR SILTATION OR HABITAT ALTERATION (YES OR NO)	HIGH QUALITY OR KETW (YES OR NO)	LOCATED WITHIN PROJECT LIMITS (YES OR NO)	LOCATED WITHIN ≤ 1 FLOW MILE DOWN GRADIENT OF PROJECT LIMITS (YES OR NO)
STR-1	Unnamed Tributary to Titus Greek	NO	NO	YES	YES
STR-2	Unnamed Tributary to Titus Creek	NO	NO	YES	YES
STR-3	Unnamed Tributary to Titus Creek	NO	NO	YES	YES
STR-4	Unnamed Tributary to Titus Creek	NO	NO	YES	YES
STR-5	Unnamed Tributary to Titus Creek	NO	NO	YES	YES

4.1.5. ARE BUFFER ZONES REQUIRED (4.1.2, 5.4.2)? YES ■ NO ■ IF YES, THEY HAVE BEEN INCLUDED ON PLAN SHEET(S) 8

PROJECT NO.

07100-1125-94

TYPE

SWPPP

YEAR

STATE OF TENNESSEE department of transportation

	NOISI	
0.0	VIS.	
Ы Ы	ΛIΟ	
ESS	SIGN	
TENNESSEE	DES	

IF YES, CHECK THE APPROPRIATE BOX BELOW FOR SIZE OF BUFFER. ☐ 60-FEET FOR IMPAIRED AND KNOWN EXCEPTIONAL TENNESSEE WATERS (AVERAGE WIDTH PER SIDE WITH A MINIMUM OF 30-FEET)

■ 30-FEET FOR ALL OTHER STREAMS (AVERAGE WIDTH PER SIDE) WITH A MINIMUM OF 15-FEET)

IF NO, CHECK THE APPROPRIATE BOX BELOW.

BUFFERS NOT REQUIRED (I.E. NO STREAM, WETLAND, ETC. IMPACTS)

▼ TDEC ARAP APPLIED FOR

BUFFER ZONE REQUIREMENTS ARE NOT REQUIRED FOR PRE-APPROVED SITES (4.1.2.2.)

4.1.6. ARE THERE BUFFER ZONE EXEMPTIONS (4.1.2.1)? YES 🔲 NO 🔀 IF YES, EXISTING CONDITIONS DESCRIPTION:____

4.2. OUTFALL INFORMATION:

A SEDIMENT BASIN OR EQUIVALENT MEASURE(S) WILL BE PROVIDED FOR ANY **OUTFALL IN A DRAINAGE AREA:**

- 4.2.1. OF TEN ACRES OR MORE FOR AN OUTFALL(S) THAT DOES NOT DISCHARGE TO AN IMPAIRED STREAM OR KNOWN EXCEPTIONAL TENNESSEE WATERS (3.5.3.3) OR
- 4.2.2. OF FIVE ACRES OR MORE FOR AN OUTFALL(S) THAT DISCHARGES TO AN IMPAIRED STREAM OR KNOWN EXCEPTIONAL TENNESSEE WATERS (5.4.1.f).
- 4.2.3. OUTFALL TABLE (3.5.1.d, 5.4.1.f).

SEE SWPPP SHEET S6 FOR OUTFALL INFORMATION

4.2.4. WHERE POSSIBLE, HAS NON-PROJECT RUN-ON BEEN DIVERTED THROUGH THE PROJECT SO THAT THE OFF-SITE RUN-ON WILL NOT FLOW OVER DISTURBED AREAS WITHIN THE ROW, THUS SEPARATING NON-PROJECT RUN-OFF FROM PROJECT RUN-OFF THEREBY REDUCING THE DRAINAGE AREA TO ANY ONE OUTFALL?

YES 🛛 NO 🗌 N/A 🔲 4.2.5. ARE EQUIVALENT MEASURES BEING SUBSTITUTED FOR A SEDIMENT BASIN(S)? YES ☐ NO ☐ N/A 🔀

4.2.6. HAVE ALL OUTFALLS BEEN LABELED ON THE EPSC PLAN SHEETS (3.5.1.g, 5.4.1.f)? YES 🔀 NO 🔲

4.2.7. HAVE ALL OUTFALLS BEEN LABELED ON A USGS TOPOGRAPHIC MAP INCLUDED IN THE "DOCUMENTATION AND PERMITS" BINDER (2.6.2)? YES 🛛 NO 🗌

4.3. WETLAND INFORMATION

WILL CONSTRUCTION AND/OR EROSION AND SEDIMENT CONTROLS IMPACT ANY WETLANDS? YES ☐ NO 🔀

IF YES, THE STRUCTURAL EPSC MEASURES HAVE BEEN INCLUDED IN THE TOTAL PROJECT WETLAND IMPACTS AND HAVE BEEN INCLUDED IN THE ARAP PERMIT, 401 OR 404 PERMITS.

WETLAND INFORMATION				
WETLAND LABEL	FROM STATION LT OR RT	TO STATION LT OR RT	TEMPORARY IMPACTS (AC)	PERMANENT IMPACTS (AC)
WLT-1	108+40LT	112+40LT	0.00	0.00

4.4. TOTAL MAXIMUM DAILY LOADS (TMDL) INFORMATION (3.5.10)

4.4.1. IS THIS PROJECT LOCATED IN A WATERSHED THAT MAINTAINS AN EPA APPROVED TMDL FOR SILTATION? YES ☐ NO 🛛

4.4.2. IF YES, IS THIS PROJECT LOCATED WITHIN A SUBWATERSHED WITH A WASTE LOAD ALLOCATION (WLA)? YES ☐ NO ☐

4.4.3. IF YES, DOES THE PROJECT HAVE A DIRECT DISCHARGE TO A 303(d) LISTED STREAM FOR SILTATION OR HABITAT ALTERATION? YES NO

4.4.4. IF YES, HAS A SUMMARY OF THE CONSULTATION (LETTER) BEEN INCLUDED WITH THE SWPPP DOCUMENTATION? YES ☐ NO ☐

4.5. ECOLOGY INFORMATION (3.5.5.e)

IF SPECIAL NOTES ARE PRESENT IN THE TDOT ECOLOGY REPORT, HAVE THEY BEEN ADDED TO THE APPROPRIATE PLAN SHEETS?

YES NO NO NOTES REQUIRED X

IF YES, LIST ALL PLAN SHEETS WHERE SPECIAL NOTES HAVE BEEN ADDED.

5. <u>EROSION PREVENTION AND SEDIMENT CONTROL (EPSC) MEASURES</u> (3.5.3)

- 5.1. EPSC MEASURES MUST BE DESIGNED, INSTALLED AND MAINTAINED TO CONTROL STORMWATER VOLUME AND VELOCITY WITHIN THE SITE TO MINIMIZE EROSION (4.1.1).
- 5.2. EPSC MEASURES MUST CONTROL STORMWATER DISCHARGES, INCLUDING BOTH PEAK FLOWS AND TOTAL STORMWATER VOLUME, TO MINIMIZE EROSION AT OUTLETS, STREAM CHANNELS AND STREAM BANKS. (4.1.1)
- 5.3. HAVE THE CONTROL MEASURES BEEN DESIGNED ACCORDING TO THE SIZE AND SLOPE OF THE DISTURBED DRAINAGE AREA (3.5.3.3)? YES 🔀 NO 🔲
- 5.4. THE CONTROL MEASURES HAVE, AT A MINIMUM, BEEN DESIGNED FOR THE 2-YEAR, 24 HOUR STORM EVENT (3.5.3.3, 5.4.1.a).
- 5.5. ARE THE LIMITS OF DISTURBANCE CLEARLY MARKED ON THE EPSC PLANS (3.5.1.n)? YES **☒** NO ☐
- 5.6. HAVE STAGED EPSC PLANS BEEN PREPARED FOR THE PROJECT (3.5.2)? YES ☑ NO ☐ (IF YES, CHECK ONE BELOW)
 - 5.6.1.1. X PROJECT DISTURBED AREA IS THAN LESS THAN 5 ACRES (MINIMUM OF TWO STAGES OF EPSC PLANS)
 - 5.6.1.2.
 PROJECT DISTURBED AREA IS GREATER THAN 5 ACRES (MINIMUM OF THREE STAGES OF EPSC PLANS)
- 5.7. IS ADDITIONAL PHYSICAL OR CHEMICAL TREATMENT OF STORMWATER RUNOFF NECESSARY (5.4.1.a)? YES ☐ NO 🔀
- 5.8. HAVE STEEP SLOPES (GREATER THAN 35%) BEEN MINIMALLY DISTURBED AND/OR PROTECTED BY CONVEYING RUNOFF NON-EROSIVELY AROUND OR OVER THE SLOPE (3.5.3.2) (10. "STEEP SLOPE")? YES 🛛 NO 🗌 N/A 🔲
- 5.9. ALL PHYSICAL AND/OR CHEMICAL TREATMENT WILL BE RESEARCHED, APPLIED IN ACCORDANCE WITH MANUFACTURE'S GUIDELINES AMD FULLY DESCRIBED ON THE EPSC PLANS (3.5.3.1.b).
- 5.10. ALL EPSC CONTROL MEASURES WILL BE INSTALLED ACCORDING TO TDOT STANDARDS (E.G. STANDARD DRAWINGS).
- 5.11. EPSC MEASURES WILL NOT BE INSTALLED IN A STREAM WITHOUT FIRST OBTAINING US COE SECTION 404, TDEC ARAP, AND TVA PERMITS.
- 5.12. DISCHARGES FROM DEWATERING ACTIVITIES ARE PROHIBITED UNLESS MANAGED BY CONTROLS PROVIDING EQUIVALENT LEVEL OF TREATMENT (FILTRATION) (4.14).
- 5.13. DISCHARGES FROM SEDIMENT BASINS AND IMPOUNDMENTS MUST USE OUTLET STRUCTURES THAT ONLY WITHDRAW WATER FROM NEAR THE SURFACE OF THE BASIN OR IMPOUNDMENT, UNLESS INFEASIBLE (4.1.7).
- 5.14. THE CONTROL MEASURES LISTED IN THE QUANTITIES TABLE ON SHEET 2A HAVE BEEN SELECTED IN ACCORDANCE WITH TOOT STANDARD DRAWINGS AND GOOD ENGINEERING PRACTICES (3.5.3.1.b).
- 5.15. THE QUANTITIES REQUIRED FOR STABILIZED CONSTRUCTION EXITS PER TDOT STANDARDS HAVE BEEN SPECIFIED ON SHEET 2A (3.5.3.1.n).
- 5.16. STABILIZATION PRACTICES: PRE-CONSTRUCTION VEGETATIVE COVER WILL NOT BE DESTROYED. REMOVED OR DISTURBED MORE THAN 15 DAYS PRIOR TO GRADING OR EARTH MOVING UNLESS THE AREA WILL BE SEEDED AND/OR MULCHED OR OTHER TEMPORARY COVER IS INSTALLED (3.5.3.1.h).
- 5.17. STABILIZATION MEASURES WILL BE INITIATED AS SOON AS POSSIBLE WHERE CONSTRUCTION ACTIVITIES HAVE TEMPORARILY OR PERMANENTLY CEASED. TEMPORARY OR PERMANENT STABILIZATION WILL BE COMPLETED WITHIN 14 DAYS AFTER ACTIVITY HAS TEMPORARILY OR PERMANENTLY CEASED IN THAT AREA. PERMANENT STABILIZATION WILL REPLACE TEMPORARY MEASURES AS SOON AS PRACTICABLE (3.5.3.2).
- 5.18. STEEP SLOPES (3.5.3.2): STEEP SLOPES ARE DEFINED AS A NATURAL OR CREATED SLOPE OF 35% GRADE OR STEEPER REGARDLESS OF HEIGHT. STEEP SLOPES SHALL BE TEMPORARILY STABILIZED NOT LATER THAN 7 DAYS AFTER CONSTRUCTION ACTIVITY ON THE SLOPE HAS TEMPORARILY OR PERMANENTLY CEASED.
- 5.19. THE STRUCTURAL EPSC MEASURES HAVE BEEN INCLUDED IN THE TOTAL PROJECT IMPACTS AND HAVE BEEN INCLUDED IN THE AQUATIC RESOURCE ALTERATION (ARAP) PERMIT OR SECTION 401 CERTIFICATION (3.5.1.i). REFER TO THE LIST OF APPLICABLE ENVIRONMENTAL PERMITS LOCATED ON SWPPP SHEET S5. ALL PERMITS WILL BE MAINTAINED ON SITE IN THE "DOCUMENTATION AND PERMITS" BINDER.

CONSTRUCTION SUPPORT ACTIVITIES – BORROW AND WASTE AREAS (1.2.2)(3.5.3.1.g)

IF OFFSITE BORROW AND WASTE AREAS BECOME NECESSARY DURING THE LIFE OF THE PROJECT, THIS SUPPORT ACTIVITY SHALL BE ADDRESSED PER THE TDOT <u>WASTE AND BORROW MANUAL</u> AS INDICATED IN THE <u>STATEWIDE STORMWATER</u> MANAGEMENT PLAN (SSWMP).

7. MAINTENANCE AND INSPECTION

7.1. INSPECTION PRACTICES (3.5.8)

- 7.1.1. INSPECTORS MUST HAVE SUCCESSFULLY COMPLETED THE TDEC FUNDAMENTALS OF EROSION AND SEDIMENT CONTROL COURSE (TDEC LEVEL I) AND MAINTAIN THE CERTIFICATION. A COPY OF THE INSPECTOR'S CERTIFICATION SHOULD BE KEPT ON SITE (3.5.8.1).
- 7.1.2. INSPECTIONS WILL BE CONDUCTED AT LEAST TWICE EVERY CALENDAR WEEK AND AT LEAST 72 HOURS A PART (3.5.8.2.a).
- 7.1.3. THE FREQUENCY OF EPSC INSPECTIONS MAY BE REDUCED TO ONCE A MONTH (I.E. EXTREME DROUGHT CONDITIONS, FROZEN GROUND, ETC.) WITH WRITTEN NOTIFICATION TO TDEC NASHVILLE CENTRAL OFFICE AND SUBSEQUENT TDEC APPROVAL. WRITTEN NOTIFICATION MUST INCLUDE THE INTENT TO CHANGE FREQUENCY AND JUSTIFICATION (3.5.8.2.a).
- 7.1.4. ALL DISTURBED AREAS OF THE SITE THAT HAVE NOT BEEN FINALLY STABILIZED, AREAS USED FOR MATERIAL STORAGE THAT ARE EXPOSED TO PRECIPITATION, STRUCTURAL CONTROL MEASURES, AND LOCATIONS WHERE VEHICLES ENTER OR EXIT THE SITE, AND EACH OUTFALL WILL BE INSPECTED (3.5.8.2.b).
- 7.1.5. THE INSPECTOR WILL OVERSEE THE REQUIREMENTS OF OTHER CONSTRUCTION-RELATED WATER QUALITY PERMITS (I.E. TDEC ARAP, US COE AND TVA SECTION 26a PERMITS) FOR CONSTRUCTION ACTIVITIES AROUND WATERS OF THE STATE (10 "INSPECTOR").
- 7.1.6. THE SWPPP WILL BE REVISED AS NECESSARY BASED ON THE RESULTS OF THE INSPECTION. REVISION(S) WILL BE RECORDED WITHIN 7 DAYS OF THE INSPECTION. REVISION(S) WILL BE IMPLEMENTED WITHIN 14 DAYS OF THE INSPECTION (3.8.5.2.e AND 3.8.5.2.f).
- 7.1.7. THE INSPECTOR SHALL CONDUCT PRE-CONSTRUCTION INSPECTIONS TO VERIFY AREAS THAT ARE NOT TO BE DISTURBED HAVE BEEN MARKED IN THE SWPPP AND IN THE FIELD BEFORE LAND DISTURBANCE ACTIVITIES BEGIN AND INITIAL MEASURES HAVE BEEN INSTALLED (10 "INSPECTOR") (3.5.1.n).
- 7.1.8. INSPECTIONS WILL BE DOCUMENTED ON THE TOOT EPSC INSPECTION REPORT (TDEC PRE-APPROVED) AND INCLUDE THE SCOPE OF THE INSPECTION, NAME(S), TITLE AND TN EPSC CERTIFICATION NUMBER OF PERSONNEL MAKING THE INSPECTION, THE DATE(S) OF THE INSPECTION, CURRENT APPROXIMATE DISTURBED ACREAGE AT TIME OF INSPECTION, CHECKLIST (NOC. SWPPP, RAIN GAUGE, SITE CONTACT INFORMATION, ETC.) AND MAJOR OBSERVATIONS RELATING TO THE IMPLEMENTATION OF THE SWPPP (3.5.8.2.g).
- 7.1.9. DOCUMENTATION OF INSPECTIONS WILL BE MAINTAINED ON SITE IN THE "DOCUMENTATION AND PERMITS" BINDER. REPORTS WILL BE SUBMITTED TO THE TOOT PROJECT SUPERVISOR PER THE CONTRACT.
- 7.1.10. THESE INSPECTION REQUIREMENTS DO NOT APPLY TO DEFINABLE AREAS OF THE SITE THAT HAVE MET FINAL STABILIZATION REQUIREMENTS AND HAVE BEEN NOTED IN THE SWPPP.
- 7.1.11. TRAINED CERTIFIED INSPECTORS SHALL COMPLETE INSPECTION DOCUMENTATION TO THE BEST OF THEIR ABILITY. FALSIFYING INSPECTION RECORDS OR OTHER DOCUMENTATION OR FAILURE TO COMPLETE INSPECTION DOCUMENTATION SHALL RESULT IN A VIOLATION OF THIS PERMIT AND ANY OTHER APPLICABLE ACTS OR RULES (3.8.5.2.h).

7.2. DULY AUTHORIZED REPRESENTATIVE (7.7.3)

THE PROJECT SUPERVISOR MAY DELEGATE AN INDIVIDUAL AND/OR CONSULTANT TO SIGN EPSC INSPECTIONS REPORTS. FOR SATISFYING SIGNATORY REQUIREMENTS FOR EPSC INSPECTION REPORTS. THE PROJECT SUPERVISOR AND NEWLY AUTHORIZED INDIVIDUAL ACCEPTING RESPONSIBILITY MUST PERFORM THE FOLLOWING:

- 7.2.1. COMPLETE AND SIGN THE TDOT CONSTRUCTION DIVISION EPSC DELEGATION OF AUTHORITY.
- 7.2.2. SUBMIT THE EPSC DELEGATION OF AUTHORITY TO THE LOCAL TDEC

PROJECT NO. YEAR SWPPP 07100-1125-94

> STATE OF TENNESSEE DEPARTMENT OF TRANSPORTATION

7.3. MAINTENANCE PRACTICES (3.5.3.1 AND 3.5.7)

- 7.3.1. ALL CONTROLS WILL BE MAINTAINED IN GOOD AND EFFECTIVE OPERATING ORDER. NECESSARY REPAIRS OR MAINTENANCE WILL BE ACCOMPLISHED BEFORE THE NEXT STORM EVENT AND IN NO CASE MORE THAN 24 HOURS AFTER THE NEED IS IDENTIFIED. IN A CASE WHERE THE ACTIVITY IS DEEMED IMPRACTICABLE, ANY SUCH CONDITIONS WILL BE DOCUMENTED (3.5.8.2.e).
- 7.3.2. ALL CONTROLS WILL BE MAINTAINED IN ACCORDANCE WITH TDOT STANDARD DRAWINGS AND GOOD ENGINEERING PRACTICES. (3.5.3.1.b)
- 7.3.3. SEDIMENT WILL BE REMOVED FROM SEDIMENT TRAPS, SILT FENCÉ, SEDIMENT BASINS, AND OTHER CONTROLS WHEN THE DESIGN CAPACITY HAS BEEN REDUCED BY 50% (3.5.3.1.e).
- 7.3.4. CHECK DAMS WILL BE INSPECTED FOR STABILITY. SEDIMENT WILL BE REMOVED WHEN DEPTH REACHES ONE-HALF (½) THE HEIGHT OF THE DAM.
- 7.3.5. LITTER, CONSTRUCTION DEBRIS, AND CONSTRUCTION CHEMICALS EXPOSED TO STORMWATER WILL BE PICKED UP AND REMOVED FROM STORMWATER EXPOSURE PRIOR TO ANTICIPATED STORM EVENTS OR BEFORE BEING CARRIED OFF OF THE SITE BY WIND, OR OTHERWISE PREVENTED FROM BECOMING A POLLUTANT SOURCE FOR STORMWATER DISCHARGES. AFTER USE, MATERIALS USED FOR EROSION CONTROL WILL BE REMOVED (3.5.3.1.f).
- 7.3.6. ALL SEEDED AREAS WILL BE CHECKED FOR BARE SPOTS, EROSION WASHOUTS, AND VIGOROUS GROWTH FREE OF SIGNIFICANT WEED INFESTATIONS.
- 7.3.7. THE TDOT PROJECT SUPERVISOR OR THEIR DESIGNEE AND THE CONTRACTOR'S SITE SUPERINTENDENT ARE RESPONSIBLE FOR INSPECTIONS. MAINTENANCE AND REPAIR ACTIVITIES ARE THE RESPONSIBILITY OF THE CONTRACTOR. THE TDOT PROJECT SUPERVISOR OR THEIR DESIGNEE WILL COMPLETE THE INSPECTION REPORTS AND DISTRIBUTE COPIES PER THE CONTRACT.

8. SITE ASSESSMENTS (3.1.2)

QUALITY ASSURANCE SITE ASSESSMENTS OF EROSION PREVENTION AND SEDIMENT CONTROLS SHALL BE PERFORMED ACCORDING TO THE TDOT ENVIRONMENTAL DIVISION COMPREHENSIVE INSPECTIONS OFFICE GUIDELINES.

9. STORMWATER MANAGEMENT (3.5.4)

- 9.1. STORMWATER MANAGEMENT WILL BE HANDLED BY TEMPORARY CONTROLS OUTLINED IN THIS SWPPP AND ANY PERMANENT CONTROLS NEEDED TO MEET PERMANENT STORMWATER MANAGEMENT NEEDS IN THE POST CONSTRUCTION PERIOD. PERMANENT CONTROLS WILL BE SHOWN ON THE PLANS AND NOTED AS PERMANENT.
- 9.2. DESCRIBE ANY SPECIFIC POST-CONSTRUCTION MEASURES THAT WILL CONTROL VELOCITY, POLLUTANTS, AND/OR EROSION (3.5.1.F, 3.5.4): N/A
- 9.3. OTHER ITEMS NEEDING CONTROL (3.5.5)
 - 9.3.1. CONSTRUCTION MATERIALS: THE FOLLOWING MATERIALS OR SUBSTANCES ARE EXPECTED TO BE PRESENT ON THE SITE DURING THE CONSTRUCTION PERIOD. (CHECK ALL THAT APPLY).
 - 9.3.1.1. LUMBER, GUARDRAIL, TRAFFIC CONTROL DEVICES
 - 9.3.1.2. CONCRETE WASHOUT
 - 9.3.1.3. CONCRETE AND CORRUGATED METAL PIPES
 - 9.3.1.4. MINERAL AGGREGATES, ASPHALT
 - 9.3.1.5. 🗖 EARTH
 - 9.3.1.6. IQUID TRAFFIC STRIPING MATERIALS, PAINT
 - 9.3.1.7. **X** ROCK
 - 9.3.1.8. CURING COMPOUND
 - 9.3.1.9. **☒** EXPLOSIVES
 - THESE MATERIALS WILL BE HANDLED AS NOTED IN THIS SWPPP.

9.3.2. WASTE MATERIALS (3.5.5.b)

WASTE MATERIAL (EARTH, ROCK, ASPHALT, CONCRETE, ETC.) NOT REQUIRED FOR THE CONSTRUCTION OF THE PROJECT WILL BE DISPOSED OF BY THE CONTRACTOR. THE CONTRACTOR WILL OBTAIN ANY AND ALL NECESSARY PERMITS INCLUDING, BUT NOT LIMITED TO NPDES, AQUATIC RESOURCES ALTERATION PERMIT(S) CORPS OF ENGINEERS SECTION 404 PERMITS, AND TVA SECTION 26A PERMITS TO DISPOSE OF WASTE MATERIALS.

9.3.3. HAZARDOUS WASTE (3.5.5.c) (7.9)

ALL HAZARDOUS WASTE MATERIALS WILL BE DISPOSED OF IN A MANNER WHICH IS COMPLIANT WITH LOCAL OR STATE REGULATIONS. SITE PERSONNEL WILL BE INSTRUCTED IN THESE PRACTICES, AND THE INDIVIDUAL DESIGNATED AS THE CONTRACTOR'S ON-SITE REPRESENTATIVE WILL BE RESPONSIBLE FOR SEEING THAT THESE PRACTICES ARE FOLLOWED. THE CONTRACTOR WILL OBTAIN ANY AND ALL NECESSARY PERMITS TO DISPOSE OF HAZARDOUS MATERIAL.

9.3.4. SANITARY WASTE (3.5.5.b)

PORTABLE SANITARY FACILITIES WILL BE PROVIDED ON ALL CONSTRUCTION SITES. SANITARY WASTE WILL BE COLLECTED FROM THE PORTABLE UNITS IN A TIMELY MANNER BY A LICENSED WASTE MANAGEMENT CONTRACTOR OR AS REQUIRED BY ANY LOCAL REGULATIONS. THE CONTRACTOR WILL OBTAIN ANY AND ALL NECESSARY PERMITS TO DISPOSE OF SANITARY WASTE.

9.3.5. OTHER MATERIALS

THE FOLLOWING MATERIALS OR SUBSTANCES ARE EXPECTED TO BE PRESENT ON THE SITE DURING THE CONSTRUCTION PERIOD. (CHECK ALL THAT APPLY).

9.3.5.2. PESTICIDES AND/OR HERBICIDES

9.3.5.3. DIESEL AND GASOLINE

9.3.5.4. MACHINERY LUBRICANTS (OIL AND GREASE)

THESE MATERIALS WILL BE HANDLED AS NOTED THIS SWPPP.

10. NON-STORMWATER DISCHARGES (3.5.9)

- 10.1. THE FOLLOWING NON-STORMWATER DISCHARGES ARE ANTICIPATED DURING THE COURSE OF THIS PROJECT (CHECK ALL THAT APPLY):

 - 10.1.2. WATERS USED TO WASH VEHICLES (OF DUST AND SOIL) WHERE DETERGENTS ARE NOT USED AND DETENTION AND/OR FILTERING IS PROVIDED BEFORE THE WATER LEAVES SITE
 - 10.1.3. WATER USED TO CONTROL DUST (3.5.3.1.n)
 - 10.1.4. POTABLE WATER SOURCES INCLUDING WATERLINE FLUSHINGS FROM WHICH CHLORINE HAS BEEN REMOVED TO THE MAXIMUM EXTENT PRACTICABLE
 - 10.1.5. X UNCONTAMINATED GROUNDWATER OR SPRING WATER
 - 10.1.6. TOUNDATION OR FOOTING DRAINS WHERE FLOWS ARE NOT CONTAMINATED WITH POLLUTANTS
 - 10.1.7. **OTHER**:
- 10.2. ALL ALLOWABLE NON-STORMWATER DISCHARGES WILL BE DIRECTED TO STABLE DISCHARGE STRUCTURES PRIOR TO LEAVING THE SITE. FILTERING OR CHEMICAL TREATMENT MAY BE NECESSARY PRIOR TO DISCHARGE.
- 10.3. THE DESIGN OF ALL IMPACTED EPSC MEASURES RECEIVING FLOW FROM ALLOWABLE NON-STORMWATER DISCHARGES MUST BE DESIGNED TO HANDLE THE VOLUME OF THE NON-STORMWATER COMPONENT.
- 10.4. WASH DOWN OR WASTE DISCHARGE OF CONCRETE TRUCKS WILL NOT BE PERMITTED ON-SITE UNLESS PROPER SETTLEMENT AREAS HAVE BEEN PROVIDED IN ACCORDANCE WITH BOTH STATE AND FEDERAL REGULATIONS.
- 10.5. ARE ANY DISCHARGES ASSOCIATED WITH INDUSTRIAL (NON-CONSTRUCTION STORMWATER) ACTIVITY EXPECTED (3.5.1.h)?
 - YES NO IF YES, SPECIFY THE LOCATION OF THE ACTIVITY AND ITS PERMIT NUMBER.

11. SPILL PREVENTION, MANAGEMENT AND NOTIFICATION (3.5.5.c, 5.1)

- 11.1. SPILL PREVENTION (3.5.5.c)
 - 11.1.1. MATERIAL MANAGEMENT
 - 11.1.1.1. HOUSEKEEPING

ONLY NEEDED PRODUCTS WILL BE STORED ON-SITE BY THE CONTRACTOR. EXCEPT FOR BULK MATERIALS THE CONTRACTOR WILL STORE ALL MATERIALS UNDER COVER AND IN APPROPRIATE CONTAINERS. PRODUCTS MUST BE STORED IN ORIGINAL CONTAINERS AND LABELED. MATERIAL MIXING WILL BE CONDUCTED IN ACCORDANCE

WITH THE MANUFACTURER'S RECOMMENDATIONS. WHEN POSSIBLE, ALL PRODUCTS WILL BE USED COMPLETELY BEFORE PROPERLY DISPOSING OF THE CONTAINER OFF SITE. THE MANUFACTURER'S DIRECTIONS FOR DISPOSAL OF MATERIALS AND CONTAINERS WILL BE FOLLOWED. THE CONTRACTOR'S SITE SUPERINTENDENT WILL INSPECT MATERIALS STORAGE AREAS REGULARLY TO ENSURE PROPER USE AND DISPOSAL. DUST GENERATED WILL BE CONTROLLED IN AN ENVIRONMENTALLY SAFE MANNER. VEGETATION AREAS NOT ESSENTIAL TO THE CONSTRUCTION PROJECT WILL BE PRESERVED AND MAINTAINED AS NOTED ON THE PLANS.

11.1.1.2. HAZARDOUS MATERIALS

PRODUCTS WILL BE KEPT IN ORIGINAL CONTAINERS UNLESS THE CONTAINER IS NOT RESEALABLE. ORIGINAL LABELS AND MATERIAL SAFETY DATA SHEETS WILL BE RETAINED IN A SAFE PLACE TO RELAY IMPORTANT PRODUCT INFORMATION. IF SURPLUS PRODUCT MUST BE DISPOSED OF, MANUFACTURER'S LABEL DIRECTIONS FOR DISPOSAL WILL BE FOLLOWED. MAINTENANCE AND REPAIR OF ALL EQUIPMENT AND VEHICLES INVOLVING OIL CHANGES HYDRAULIC SYSTEM DRAIN DOWN, DE-GREASING OPERATIONS, FUEL TANK DRAIN DOWN AND REMOVAL, AND OTHER ACTIVITIES WHICH MAY RESULT IN THE ACCIDENTAL RELEASE OF CONTAMINANTS WILL BE CONDUCTED ON AN IMPERVIOUS SURFACE AND UNDER COVER DURING WET WEATHER TO PREVENT THE RELEASE OF CONTAMINANTS ONTO THE GROUND. WHEEL WASH WATER WILL BE COLLECTED AND ALLOWED TO SETTLE OUT SUSPENDED SOLIDS PRIOR TO DISCHARGE. WHEEL WASH WATER WILL NOT BE DISCHARGED DIRECTLY INTO ANY STORMWATER SYSTEM OR STORMWATER TREATMENT SYSTEM. POTENTIAL PH-MODIFYING MATERIALS SUCH AS: BULK CEMENT, CEMENT KILN DUST, FLY ASH, NEW CONCRETE WASHINGS AND CURING WATERS, CONCRETE PUMPING, AND MIXER WASHOUT WATERS WILL BE COLLECTED ON SITE AND MANAGED TO PREVENT CONTAMINATION OF STORMWATER RUNOFF.

11.1.1.3. PRODUCT SPECIFIC PRACTICES

- 11.1.1.3.1. PETROLEUM PRODUCTS: ALL ON-SITE VEHICLES WILL BE MONITORED FOR LEAKS AND RECEIVE REGULAR PREVENTIVE MAINTENANCE TO REDUCE THE CHANCE OF LEAKAGE. PETROLEUM PRODUCTS WILL BE STORED IN TIGHTLY SEALED CONTAINERS WHICH ARE CLEARLY LABELED.
- 11.1.1.3.2. FERTILIZERS: FERTILIZERS WILL BE APPLIED ONLY IN THE AMOUNTS SPECIFIED BY TDOT. ONCE APPLIED, FERTILIZERS WILL BE WORKED INTO THE SOIL TO LIMIT THE EXPOSURE TO STORMWATER. FERTILIZERS WILL BE STORED IN AN ENCLOSED AREA UNDER COVER. THE CONTENTS OF PARTIALLY USED FERTILIZER BAGS WILL BE TRANSFERRED TO SEALABLE CONTAINERS TO AVOID SPILLS.
- 11.1.1.3.3. PAINTS: ALL CONTAINERS WILL BE TIGHTLY SEALED AND STORED WHEN NOT REQUIRED FOR USE. THE EXCESS WILL BE DISPOSED OF ACCORDING TO THE MANUFACTURER'S INSTRUCTIONS AND APPLICABLE STATE AND LOCAL REGULATIONS.
- 11.1.1.3.4. CONCRETE TRUCKS: CONTRACTORS WILL PROVIDE DESIGNATED TRUCK WASHOUT AREAS ON THE SITE. THESE AREAS MUST BE SELF CONTAINED AND NOT CONNECTED TO ANY STORMWATER OUTLET OF THE SITE. UPON COMPLETION OF CONSTRUCTION WASHOUT AREAS WILL BE PROPERLY STABILIZED.

11.2. SPILL MANAGEMENT

11.2.1. IN ADDITION TO THE PREVIOUS HOUSEKEEPING AND MANAGEMENT PRACTICES, THE FOLLOWING PRACTICES WILL BE FOLLOWED FOR SPILL PREVENTION AND CLEANUP IF NECESSARY.

 TYPE
 YEAR
 PROJECT NO.
 SHEET NO.

 SWPPP
 2015
 07100-1125-94
 S3

 Image: Control of the control of t

24/2015 2:11:27 PM

STATE OF TENNESSEE DEPARTMENT OF TRANSPORTATION

- 11.2.2. FOR ALL HAZARDOUS MATERIALS STORED ON SITE. THE MANUFACTURER'S RECOMMENDED METHODS FOR SPILL CLEAN UP WILL BE CLEARLY POSTED. SITE PERSONNEL WILL BE MADE AWARE OF THE PROCEDURES AND THE LOCATIONS OF THE INFORMATION AND CLEANUP SUPPLIES.
- 11.2.3. APPROPRIATE CLEANUP MATERIALS AND EQUIPMENT WILL BE MAINTAINED BY THE CONTRACTOR IN THE MATERIALS STORAGE AREA ON-SITE AND UNDER COVER. AS APPROPRIATE, EQUIPMENT AND MATERIALS MAY INCLUDE ITEMS SUCH AS BOOMS, DUST PANS, MOPS, RAGS, GLOVES, GOGGLES, KITTY LITTER, SAND, SAWDUST, AND PLASTIC AND METAL TRASH CONTAINERS SPECIFICALLY FOR CLEAN UP PURPOSES.
- 11.2.4. ALL SPILLS WILL BE CLEANED IMMEDIATELY AFTER DISCOVERY AND THE MATERIALS DISPOSED OF PROPERLY. THE SPILL AREA WILL BE KEPT WELL VENTILATED AND PERSONNEL WILL WEAR APPROPRIATE PROTECTIVE CLOTHING TO PREVENT INJURY FROM CONTACT WITH A HAZARDOUS SUBSTANCE.
- 11.2.5. THE CONTRACTOR'S SITE SUPERINTENDENT WILL BE THE SPILL PREVENTION AND CLEANUP COORDINATOR. THE CONTRACTOR IS RESPONSIBLE FOR ENSURING THAT THE SITE SUPERINTENDENT HAS HAD APPROPRIATE TRAINING FOR HAZARDOUS MATERIALS HANDLING. SPILL MANAGEMENT, AND CLEANUP.
- 11.2.6. IF SPILLS REPRESENT AN IMMINENT THREAT OF ESCAPING THE SITE AND ENTERING RECEIVING WATERS, PERSONNEL WILL RESPOND IMMEDIATELY TO CONTAIN THE RELEASE AND NOTIFY THE SUPERINTENDENT AFTER THE SITUATION HAS BEEN STABILIZED.
- 11.2.7. IF OIL SHEEN IS OBSERVED ON SURFACE WATER (E.G. SETTLING PONDS, DETENTION PONDS, SWALES), ACTION WILL BE TAKEN IMMEDIATELY TO REMOVE THE MATERIAL CAUSING THE SHEEN. THE CONTRACTOR WILL USE APPROPRIATE MATERIALS TO CONTAIN AND ABSORB THE SPILL. THE SOURCE OF THE OIL SHEEN WILL ALSO BE IDENTIFIED AND REMOVED OR REPAIRED AS NECESSARY TO PREVENT FURTHER RELEASES.
- 11.2.8. IF A SPILL OCCURS THE SUPERINTENDENT OR THE SUPERINTENDENT'S DESIGNEE WILL BE RESPONSIBLE FOR COMPLETING THE SPILL REPORTING FORM AND FOR REPORTING THE SPILL TO THE TDOT PROJECT SUPERVISOR.
- 11.2.9. SPILL RESPONSE EQUIPMENT WILL BE INSPECTED AND MAINTAINED BY THE CONTRACTOR AS NECESSARY TO REPLACE ANY MATERIALS USED IN SPILL RESPONSE ACTIVITIES.

11.3. SPILL NOTIFICATION (5.1)

WHERE A RELEASE CONTAINING A HAZARDOUS SUBSTANCE IN AN AMOUNT EQUAL TO OR IN EXCESS OF A REPORTABLE QUANTITY ESTABLISHED UNDER EITHER 40 CFR 117 OR 40 CFR 302 OCCURS DURING A 24 HOUR PERIOD:

- 11.3.1. THE TDOT PROJECT SUPERVISOR IS RESPONSIBLE FOR NOTIFYING THE REGIONAL ENVIRONMENTAL COORDINATOR OR ASSISTANT REGIONAL ENVIRONMENTAL COORDINATOR AS SOON AS HE OR SHE HAS KNOWLEDGE OF THE DISCHARGE.
- 11.3.2. THE TDOT REGIONAL ENVIRONMENTAL COORDINATOR WILL NOTIFY THE LOCAL TDEC ENVIRONMENTAL FIELD OFFICE AND ANY OTHER APPLICABLE REGULATORY AGENCIES WITHIN 24 HOURS OF THE SPILL.
- 11.3.3. A WRITTEN DESCRIPTION OF THE RELEASE, DATE OF RELEASE AND CIRCUMSTANCES LEADING TO THE RELEASE. WHAT ACTIONS WERE TAKEN TO MITIGATE EFFECTS OF THE RELEASE, AND STEPS TAKEN TO MINIMIZE THE CHANCE OF FUTURE OCCURRENCES WILL BE SUBMITTED TO THE APPROPRIATE TDEC ENVIRONMENTAL FIELD OFFICE WITHIN 14 DAYS OF KNOWLEDGE OF THE RELEASE.
- 11.3.4. THE SWPPP MUST BE MODIFIED WITHIN 14 DAYS OF KNOWLEDGE OF THE RELEASE PROVIDING A DESCRIPTION OF THE RELEASE. CIRCUMSTANCES LEADING TO THE RELEASE. AND THE DATE OF RELEASE. THE SWPPP WILL BE REVIEWED AND MODIFIED AS NECESSARY TO IDENTIFY MEASURES TO PREVENT THE REOCCURRENCE OF SUCH RELEASES AND TO RESPOND TO SUCH RELEASES.

12. RECORD-KEEPING

12.1. REQUIRED RECORDS

TDOT OR THEIR DESIGNEE WILL MAINTAIN AT THE SITE THE FOLLOWING RECORDS OF CONSTRUCTION ACTIVITIES (3.5.3.1.m) (6.2.1):

12.1.1. THE DATES WHEN MAJOR GRADING ACTIVITIES OCCUR

- 12.1.2. THE DATES WHEN CONSTRUCTION ACTIVITIES TEMPORARILY OR PERMANENTLY CEASE ON A PORTION OF THE SITE
- 12.1.3. THE DATES WHEN STABILIZATION MEASURES ARE INITIATED
- 12.1.4. RECORDS OF TWICE WEEKLY EPSC INSPECTION REPORTS AND CORRECTIVE MEASURES
- 12.1.5. RECORDS OF QUALITY ASSURANCE SITE ASSESSMENTS
- 12.1.6. COPY OF SITE EPSC INSPECTOR'S TDEC LEVEL 1 CERTIFICATION
- 12.1.7. RAINFALL MONITORING PLAN (3.5.3.1.o):

12.1.7.1. EQUIPMENT

AT A MINIMUM. THE CONTRACTOR WILL INSTALL A FENCE POST TYPE RAIN GAUGE TO MEASURE RAINFALL. THE STANDARD FENCE POST RAIN GAUGE WILL BE A WEDGE-SHAPED GAUGE THAT MEASURES UP TO 6 INCHES OF RAINFALL. AN ENGLISH SCALE WILL BE PROVIDED ON ONE FACE, WITH A METRIC SCALE ON THE OTHER FACE. GRADUATION WILL BE PERMANENTLY MOLDED IN DURABLE WEATHER-RESISTANT PLASTIC. THE MINIMUM GRADUATION WILL BE 0.01 INCH (OR 0.1MM). AN ALUMINUM BRACKET WITH SCREWS MAY BE USED TO MOUNT THE GAUGE ON A WOODEN SUPPORT.

12.1.7.2. LOCATION

THE RAIN GAUGE WILL BE LOCATED AT OR ALONG THE PROJECT SITE. AS DEFINED IN THE NOI OF THE NPDES PERMIT. IN AN OPEN AREA SUCH THAT THE MEASUREMENT WILL NOT BE INFLUENCED BY OUTSIDE FACTORS (I.E. OVERHANGS, GUTTER, TREES, ETC). AT LEAST ONE RAIN GAUGE PER LINEAR MILE IS REQUIRED ALONG (AS MEASURED ALONG THE CENTERLINE OF THE PRIMARY ALIGNMENT) THE PROJECT WHERE CLEARING, GRUBBING, EXCAVATION, GRADING, CUTTING OR FILLING IS ACTIVELY PERFORMED. OR EXPOSED SOIL HAS NOT YET BEEN PERMANENTLY STABILIZED.

12.1.7.3. METHODS

- 12.1.7.3.1. RAINFALL MONITORING WILL BE INITIATED PRIOR TO CLEARING. GRUBBING. EXCAVATION. GRADING, CUTTING, OR FILLING, EXCEPT AS SUCH MINIMAL CLEARING MAY BE NECESSARY TO INSTALL A RAIN GAUGE IN AN OPEN AREA. THE RAIN GAUGE WILL BE CHECKED FOR OPERATIONAL SOUNDNESS DAILY (DURING NORMAL BUSINESS HOURS) IN WET TIMES AND WEEKLY IN DRY TIMES. GAUGES WILL BE REPAIRED OR REPLACED ON THE SAME DAY IF FOUND TO BE NON-OPERATIONAL OR MISSING.
- 12.1.7.3.2. EACH RAIN GAUGE WILL BE READ (FOR DETAILED RECORDS OF RAINFALL) AND EMPTIED AFTER EVERY RAINFALL EVENT OCCURRING ON THE PROJECT SITE AT APPROXIMATELY THE SAME TIME OF THE DAY (DURING NORMAL BUSINESS HOURS). DURING PERIODS OF DRY CONDITIONS, IT WILL NOT BE NECESSARY TO READ THE RAIN GAUGE EVERY DAY. IN LIEU OF THIS REQUIREMENT ON WEEKENDS AND ON STATE HOLIDAYS, THE RAIN GAUGES CAN BE EMPTIED THE NEXT BUSINESS DAY AND A REFERENCE SITE USED FOR A RECORD OF DAILY AMOUNT OF PRECIPITATION FOR THOSE DAYS, A REFERENCE SITE IS THE DOCUMENTATION FROM THE CLOSEST GAUGE WITHIN PROXIMITY OF THE PROJECT FROM A RECOGNIZED SOURCE SUCH AS THE NOAA NATIONAL WEATHER SERVICE.
- 12.1.7.3.3. DETAILED RECORDS WILL BE RECORDED OF RAINFALL EVENTS INCLUDE DATES, AMOUNTS OF RAINFALL. AND THE APPROXIMATE DURATION (OR THE STARTING AND ENDING TIMES). THE RAINFALL RECORDS SHALL BE RECORDED ON THE TDOT RAINFALL RECORD SHEET AND SHALL BE MAINTAINED IN THE "DOCUMENTATION AND PERMITS" BINDER.
- 12.1.7.3.4. IF, IN THE EVENT THAT THE RAINFALL EVENT IS STILL IN PROGRESS AT THE DAILY RECORDING TIME. THE GAUGE WILL BE EMPTIED AND THE

RECORD WILL INDICATE THAT THE STORM EVENT WAS STILL IN PROGRESS.

12.1.7.3.5. RAIN GAUGE INFORMATION (DETAILED RECORDS), INCLUDING THE LOCATION OF THE NEAREST OUTFALL, WILL BE RECORDED ON THE EPSC INSPECTION REPORT FORMS AT THE TIME OF MEASUREMENT.

12.2. KEEPING PLANS CURRENT (3.4)

TDOT OR THEIR DESIGNEE WILL MODIFY AND UPDATE THE SWPPP WHEN ANY OF THE FOLLOWING CONDITIONS APPLY:

- 12.2.1. WHENEVER THERE IS A CHANGE IN THE SCOPE OF THE PROJECT THAT WOULD BE EXPECTED TO HAVE A SIGNIFICANT EFFECT ON THE DISCHARGE OF POLLUTANTS TO THE WATERS OF THE STATE AND WHICH HAS NOT OTHERWISE BEEN ADDRESSED IN THE SWPPP:
- 12.2.2. WHENEVER INSPECTIONS OR INVESTIGATIONS BY SITE OPERATORS. LOCAL, STATE, OR FEDERAL OFFICIALS INDICATE THE SWPPP IS PROVING INEFFECTIVE IN ELIMINATING OR SIGNIFICANTLY MINIMIZING POLLUTANTS FROM CONSTRUCTION ACTIVITY SOURCES. OR IS OTHERWISE NOT ACHIEVING THE GENERAL OBJECTIVES OF CONTROLLING POLLUTANTS IN STORMWATER DISCHARGES ASSOCIATED WITH CONSTRUCTION ACTIVITY; WHERE LOCAL, STATE, OR FEDERAL OFFICIALS DETERMINE THAT THE SWPPP IS INEFFECTIVE IN ELIMINATING OR SIGNIFICANTLY MINIMIZING POLLUTANT SOURCES, A COPY OF ANY CORRESPONDENCE TO THAT EFFECT MUST BE RETAINED IN THE SWPPP:
- 12.2.3. WHEN ANY NEW OPERATOR AND/OR SUB-OPERATOR IS ASSIGNED OR RELIEVED OF THEIR RESPONSIBILITY TO IMPLEMENT A PORTION OF THE SWPPP:
- 12.2.4. TO PREVENT A NEGATIVE IMPACT TO LEGALLY PROTECTED STATE OR FEDERALLY LISTED OR PROPOSED THREATENED OR ENDANGERED AQUATIC FAUNA:
- 12.2.5. WHEN THERE IS A CHANGE IN CHEMICAL TREATMENT METHODS INCLUDING: USE OF DIFFERENT TREATMENT CHEMICALS, DIFFERENT DOSAGE OR APPLICATION RATES OR A DIFFERENT AREA OF APPLICATION NOT SPECIFIED ON THE EPSC PLANS: OR
- 12.2.6. WHEN A TMDL IS DEVELOPED FOR THE RECEIVING WATERS FOR A POLLUTANT OF CONCERN (SILTATION AND/OR HABITAT ALTERATION)

12.3. MAKING PLANS ACCESSIBLE

- 12.3.1. TDOT WILL RETAIN A COPY OF THIS SWPPP (INCLUDING A COPY OF THE "DOCUMENTATION AND PERMITS" BINDER AT THE CONSTRUCTION SITE (OR OTHER LOCATION ACCESSIBLE TO TDEC AND THE PUBLIC) FROM THE DATE CONSTRUCTION COMMENCES TO THE DATE OF FINAL STABILIZATION. TDOT WILL HAVE A COPY OF THE SWPPP AVAILABLE AT THE LOCATION WHERE WORK IS OCCURRING ON-SITE FOR THE USE OF OPERATORS AND THOSE IDENTIFIED AS HAVING RESPONSIBILITIES UNDER THE SWPPP WHENEVER THEY ARE ON THE CONSTRUCTION SITE (6.2).
- 12.3.2. PRIOR TO THE INITIATION OF LAND DISTURBING ACTIVITIES AND UNTIL THE SITE HAS MET THE FINAL STABILIZATION CRITERIA. TDOT OR THEIR DESIGNEE WILL POST A NOTICE NEAR THE MAIN ENTRANCE OF THE CONSTRUCTION SITE WITH THE FOLLOWING INFORMATION (3.3.3) (6.2.1):
 - 12.3.2.1. A COPY OF THE NOTICE OF COVERAGE (NOC) WITH THE NPDES PERMIT NUMBER FOR THE PROJECT;
 - 12.3.2.2. THE INDIVIDUAL NAME, COMPANY NAME, E-MAIL ADDRESS (IF APPLICABLE) AND TELEPHONE NUMBER OF THE LOCAL PROJECT SITE OWNER AND OPERATOR CONTACT:
 - 12.3.2.3. A BRIEF DESCRIPTION OF THE PROJECT: AND
 - 12.3.2.4. THE LOCATION OF THE SWPPP.
- 12.3.3. ALL INFORMATION DESCRIBED IN SECTION 10.3.2 MUST BE MAINTAINED IN LEGIBLE CONDITION. IF POSTING THIS INFORMATION NEAR A MAIN ENTRANCE IS INFEASIBLE DUE TO SAFETY CONCERNS, THE NOTICE SHALL BE POSTED IN A LOCAL BUILDING. THE NOTICE MUST BE PLACED IN A PUBLICLY ACCESSIBLE LOCATION WHERE CONSTRUCTION IS ACTIVELY UNDERWAY AND MOVED AS NECESSARY.

12.4. NOTICE OF TERMINATION (8.0)

12.4.1. WHEN ALL STORMWATER DISCHARGES FROM CONSTRUCTION ACTIVITIES THAT ARE AUTHORIZED BY THE PERMIT ARE ELIMINATED BY FINAL STABILIZATION, TDOT WILL SUBMIT A NOTICE OF TERMINATION (NOT) THAT IS SIGNED IN ACCORDANCE WITH THE PERMIT TO THE TDEC CENTRAL OFFICE IN NASHVILLE, TN.

SHEET NO. SWPPP | 2015 07100-1125-94

YEAR

PROJECT NO.

STATE OF TENNESSEE DEPARTMENT OF TRANSPORTATION

Z	
VISIC	
DI	
DESIGN	FILE NO.
	DESIGN DIVISION

 TYPE
 YEAR
 PROJECT NO.
 SHEET NO.

 SWPPP
 2015
 07100-1125-94
 S5

12.4.2. FOR THE PURPOSES OF THE CERTIFICATION REQUIRED BY THE NOT, THE ELIMINATION OF STORMWATER DISCHARGES ASSOCIATED WITH THE CONSTRUCTION ACTIVITY MEANS THE FOLLOWING:

- 12.4.2.1. ALL EARTH-DISTURBING ACTIVITIES ON THE SITE ARE COMPLETED AND ALL DISTURBED SOILS AT THE PORTION OF THE CONSTRUCTION SITE WHERE THE OPERATOR HAD CONTROL HAVE BEEN FINALLY STABILIZED; AND
- 12.4.2.2. ALL CONSTRUCTION MATERIALS, WASTE AND WASTE HANDLING DEVICES, AND ALL EQUIPMENT, AND VEHICLES THAT WERE USED DURING CONSTRUCTION HAVE BEEN REMOVED AND PROPERLY DISPOSED: AND
- 12.4.2.3. ALL STORMWATER CONTROLS THAT WERE INSTALLED AND MAINTAINED DURING CONSTRUCTION, EXCEPT THOSE THAT ARE INTENDED FOR LONG-TERM USE FOLLOWING TERMINATION OF PERMIT COVERAGE, HAVE BEEN REMOVED; AND
- 12.4.2.4. ALL POTENTIAL POLLUTANTS AND POLLUTANT GENERATING ACTIVITIES ASSOCIATED WITH CONSTRUCTION HAVE BEEN REMOVED: AND
- 12.4.2.5. THE PERMITTEE HAS IDENTIFIED WHO IS RESPONSIBLE FOR ONGOING MAINTENANCE OF ANY STORMWATER CONTROLS LEFT ON THE SITE FOR LONG-TERM USE FOLLOWING TERMINATION OF PERMIT COVERAGE; AND
- 12.4.2.6. TEMPORARY EPSC MEASURES HAVE BEEN OR WILL BE REMOVED AT AN APPROPRIATE TIME TO ENSURE FINAL STABILIZATION IS MAINTAINED; AND
- 12.4.2.7. ALL STORMWATER DISCHARGES ASSOCIATED WITH CONSTRUCTION ACTIVITIES FROM THE IDENTIFIED SITE THAT ARE AUTHORIZED BY A NPDES GENERAL PERMIT HAVE OTHERWISE BEEN ELIMINATED FROM THE PORTION OF THE CONSTRUCTION SITE WHERE THE OPERATOR HAD CONTROL.

12.5. RETENTION OF RECORDS (6.2)

TDOT WILL RETAIN COPIES OF THE SWPPP, ALL REPORTS REQUIRED BY THE PERMIT, AND RECORDS OF ALL DATA USED TO COMPLETE THE NOTICE OF INTENT FOR THE PROJECT FOR A PERIOD OF AT LEAST THREE (3) YEARS FROM THE DATE THE NOT WAS FILED.

13. SITE WIDE/PRIMARY PERMITTEE CERTIFICATION (7.7.5)

I CERTIFY UNDER PENALTY OF LAW THAT THIS DOCUMENT AND ALL ATTACHMENTS WERE PREPARED UNDER MY DIRECTION OR SUPERVISION IN ACCORDANCE WITH A SYSTEM DESIGNED TO ASSURE THAT QUALIFIED PERSONNEL PROPERLY GATHER AND EVALUATE THE INFORMATION SUBMITTED. BASED ON MY INQUIRY OF THE PERSON OR PERSONS WHO MANAGE THE SYSTEM, OR THOSE PERSONS DIRECTLY RESPONSIBLE FOR GATHERING THE INFORMATION, THE INFORMATION SUBMITTED IS, TO THE BEST OF MY KNOWLEDGE AND BELIEF, TRUE, ACCURATE, AND COMPLETE. I AM AWARE THAT THERE ARE SIGNIFICANT PENALTIES FOR SUBMITTING FALSE INFORMATION, INCLUDING THE POSSIBILITY OF FINE AND IMPRISONMENT FOR KNOWING VIOLATIONS.

£0,	Control of the Contro
AUTHORIZED	TDOT PERSONNEL SIGNATURE (3.3.1)

JIM OZMENT
PRINTED NAME

ENVIRONMENTAL DIVISION DIRECTOR

TITLE

04-06-2015

DATE

14. SECONDARY PERMITTEE (OPERATOR) CERTIFICATION (7.7.6)

I CERTIFY UNDER PENALTY OF LAW THAT I HAVE REVIEWED THIS DOCUMENT, ANY ATTACHMENTS, AND THE SWPPP REFERENCED ABOVE. BASED ON MY INQUIRY OF THE CONSTRUCTION SITE OWNER/DEVELOPER IDENTIFIED ABOVE AND/OR MY INQUIRY OF THE PERSON DIRECTLY RESPONSIBLE FOR ASSEMBLING THIS NOI AND SWPPP, I BELIEVE THE INFORMATION SUBMITTED IS ACCURATE. I AM AWARE THAT THIS NOI, IF APPROVED, MAKES THE ABOVE-DESCRBED CONSTRUCTION ACTIVITY SUBJECT TO NPDES PERMIT NUMBER TNR100000, AND THAT CERTAIN OF MY ACTIVITIES ON-SITE ARE THEREBY REGULATED. I AM AWARE THAT THERE ARE SIGNIFICANT PENALTIES, INCLUDING THE POSSIBILITY OF FINE AND IMPRISONMENT FOR KNOWING VIOLATIONS, AND FOR FAILURE TO COMPLY WITH THESE PERMIT REQUIREMENTS.

AUTHORIZED OPERATOR (CONTRACTOR) SIGNATURE (3.3.1)	
PRINTED NAME	
TITLE	
DATE	

15. ENVIRONMENTAL PERMITS (9.0)

LIST ALL ENVIRONMENTAL PERMITS AND EXPIRATION DATES FOR PROJECT (TO BE COMPLETED AT THE ENVIRONMENTAL PRECONSTRUCTION MEETING BY TDOT CONSTRUCTION OR THEIR DESIGNEE):

	T	DEDMIT	EVELDATION
PERMIT	YES OR NO	PERMIT OR TRACKING NO.	EXPIRATION DATE*
TDEC ARAP	YES		
CORPS OF ENGINEERS (COE)	YES		
TVA 26A	YES		
TDEC CGP	YES		
OTHER:	NO		

*THE TDOT ENVIRONMENTAL DIVISION MUST BE NOTIFIED SIX MONTHS PRIOR TO PERMIT EXPIRATION DATE.

STATE OF TENNESSEE DEPARTMENT OF TRANSPORTATION

STORMWATER POLLUTION PREVENTION PLAN

3/25/2015 II:56:27 AM

TENNESSEE D.O.T.
DESIGN DIVISION

1.2.3 OUTFALL TABLE (3.5.1.d, 5.4.1.f)

EPSC STAGE	OUTFALL LABEL	SUB OUT- FALL	STATION CL, LT OR RT	SLOPE WITHIN ROW (%)	STAGE 1 (P1) DRAINAGE AREA (AC)	STAGE 2 (P2) DRAINAGE AREA (AC)	STAGE 3 (P3) DRAINAGE AREA (AC)	SEDIMENT BASIN OR EQUIVALENT MEASURE(S) (YES, NO OR N/A)	RECEIVING NATURAL RESOURCE NAME OR LABEL	COMMENTS
1,2,3	1		107+15 LT	8	1.3	1.3	1.3	N/A	STR-2	
1,2,3	2		112+40 LT	10	78.0**	78.0**	78.0**	N/A	STR-5	
1		2A	112+55 LT	4	0.8			N/A	STR-5	
1		2B	113+30 LT	3	2.0			N/A	STR-5	
1		2C	113+40 RT	3	0.1			N/A	STR-5	
1		2D	112+55 RT	4	0.8			N/A	STR-5	
2,3		2E	112+ 5 0 LT	4		0.4	0.4	N/A	STR-5	
2,3		2F	113+60 LT	3		0.4	0.4	N/A	STR-5	
2,3		2G	112+45 RT	3		0.4	0.4	N/A	STR-5	
1,2,3	3		121+15 LT	1	6.0	6.0	6.0	N/A	N/A	OUTLET OF PIPE NOT FOUND.
1,2,3		ЗА	121+15 CL	0.5	1.1	1.1	1.1	N/A	N/A	OUTLET OF PIPE NOT FOUND.

^{*} SEE COMMENTS SECTION FOR ADDITIONAL INFORMATION REGARDING DRAINAGE AREA.

ALL UNUSED FIELDS WITHIN THE OUTFALL TABLE ARE TO BE SHADED OR HATCHED TO INDICATE THEIR NON-USAGE.

SWPPP 2015 07100-1125-94 S6

PROJECT NO.

TYPE YEAR

STATE OF TENNESSEE
DEPARTMENT OF TRANSPORTATION

^{**} OFF SITE FLOW TO BE DIVERTED THROUGH PROJECT BY USE OF EXISTING CULVERTS OR ANY OTHER MEANS NECESSARY.

Index Of Sheets

SEE SHEET NO. 1A FOR CONSTRUCTION INDEX

STATE OF TENNESSEE DEPARTMENT OF TRANSPORTATION BUREAU OF ENGINEERING

TENN. 2015 FED. AID PROJ. NO. BR-I-75-3(155) STATE PROJ. NO. 07100-3125-94

CAMPBELL COUNTY

CAMPBELL COUNTY

I-75: BRIDGE OVER KOPPERS ROAD (NBL) AND SR-63 (SBL) GRADE, DRAIN, MEDIAN BARRIER WALL, AND GUARDRAIL

STATE HIGHWAY NO. N/A F.A.H.S. NO. I-75

CARYVILLE POP.2.258 (2003 EST.)

0.426 MILES

0.029 MILES

0.000 MILES

0.455 MILES

ROADWAY LENGTH

PROJECT LENGTH

BOX BRIDGE LENGTH

BRIDGE LENGTH



N 07100-3125-94 END PROJECT BR-I-75-3(155) STA. 125+00.00

NO EXCLUSIONS NO EQUATIONS

NO R.O.W. ACQUISITION

07100-3125-94 BEGIN PROJECT BR-I-75-3(155) STA. 101+00.00



PAUL D. DEGGES, CHIEF ENGINEER

DATE:

APPROVED:

APPROVED:

JOHN SCHROER, COMMISSIONER

U.S. DEPARTMENT OF TRANSPORTATION

FEDERAL HIGHWAY ADMINISTRATION

ORIGINAL SURVEY: SEPTEMBER 2013

	TRAFFIC	DATA
ADT (2015)	29,230
ADT	(2035)	32,980
DHV	(2035)	2,707
D		60 - 40
T (A	OT)	32 %
T (DI	HV)	21 %
٧		70 MPH

SPECIAL NOTES

1000′ 2000′ 3000′

1 " = 1000

PROPOSALS MAY BE REJECTED BY THE COMMISSIONER IF ANY OF THE UNIT PRICES CONTAINED THEREIN ARE OBVIOUSLY UNBALANCED, EITHER EXCESSIVE OR BELOW THE REASONABLE COST ANALYSIS VALUE.

THIS PROJECT TO BE CONSTRUCTED UNDER THE STANDARD SPECIFICATIONS OF THE TENNESSEE DEPARTMENT OF TRANSPORTATION DATED JANUARY 1, 2015 AND ADDITIONAL SPECIFICATIONS AND SPECIAL PROVISIONS CONTAINED IN THE PLANS AND IN THE PROPOSAL CONTRACT.

TDOT TRANS. PROJ. SPEC. SUP. 2 MAYSOON HADDAD

DESIGNER MARK PARRISH CHECKED BY PAUL T. BEEBE

P.E. NO. 07100-1125-94 (DESIGN)

115642.00

DIVISION ADMINISTRATOR

DATE

INDEX

STANDARD ROADWAY DRAWINGS

TYPE	YEAR	PROJECT NO.	SHEET NO.
CONST.	2015	BR-I-75-3(155)	1 A

I-75 07100-3125-94

-3125-94 CAMPBELL CO.

HEET NAME		SHEET NO.	DWG. NO	REV.	DESCRIPTION	DWG. NO	REV.	DESCRIPTION	-
TLE SHEET		1	RD01-TS-5B	10-15-02	DESIGN STANDARDS FREEWAYS WITH MEDIAN	D-JBS-3	08-01-12	STANDARD 5'2" X 5'2" SQUARE CONCRETE NO. 3	I
DEX AND STANDA	ARD DRAWINGS	1A, 1B			BARRIER			JUNCTION BOX	
OJECT COMMITM	MENTS	1C	RD01-TS-7A	10-15-02	DESIGN STANDARDS 2-LANE CURB & GUTTER WITH CONTINUOUS 2-WAY LEFT-TURN LANE	D-JBS-4	08-01-12	STANDARD 7' X 7' SQUARE CONCRETE NO. 4 JUNCTION BOX	
	E QUANTITIES AND BRIDGE INDEX		DRAINAGI	E - CULVE	RTS AND ENDWALL	D-JBS-5	08-01-12	STANDARD 9' X 9' SQUARE CONCRETE NO. 5 JUNCTION BOX	
TIMATED ROADW	WAY QUANTITIES	2A	D-FLU-1		FLUME DETAILS	D-RF-1			
TIMATED UTILITIE	IES QUANTITIES	2AA	D-PB-1	01-02-13	STANDARD DETAILS FOR CONCRETE PIPE			STANDARD PRECAST RISER	
PICAL SECTIONS	S AND PAVEMENT SCHEDULE	2B			INSTALLATION	ROADWA	Y AND PA	VEMENT APPURTENANCES	
ENERAL NOTES		2C, 2D	D-PB-2	01-29-14	STANDARD DETAILS FOR FLEXIBLE PIPE INSTALLATION	RP-I-5	12-18-96	EXAMPLES OF STREET AND ALLEY INTERSECTIONS	3
	SPECIAL NOTES & SCOPE OF WORK		D-PB-3		INDUCED TRENCH SOIL EMBANKMENT FOR PIPE	RP-NMC-10	07-29-03	STANDARD VERTICAL (NONMOUNTABLE) CONCRET CURBS AND CONCRETE CURBS AND GUTTERS	ΓE
	TITIES		DD 4114 01		CULVERT INSTALLATION	RP-NMC-11	02-28-02	STANDARD VERTICAL (NONMOUNTABLE) CONCRETE CHIPPE AND CONCRETE CHIPPE AND CHIPTERS	ſΕ
			DRAINAGI	E-CATCH	BASINS AND MANHOLES			CURBS AND CONCRETE CURBS AND GUTTERS	
			D-CB-12LP	08-01-12	LOW PROFILE 32" X 32" SQUARE CONCRETE NO. 12LP CATCH BASIN	RP-R-1	05-27-01	STANDARD RAMPS TO SIDE ROADS	
	JT	omen by the	D-CB-12P	03-11-14	STANDARD PRECAST RECTANGULAR CONCRETE NO.	SAFETY A	APPURTE	NANCES AND FENCE	
			D-CB-12F	03-11-14	12 CATCH EASIN	S-F-1	05-24-12	HIGH VISIBILITY FENCE	
OFILE OF SIDE RO	ROADS AND STREETS	6	D-CB-12RA	03-11-14	STANDARD PRECAST 48" CIRCULAR NO. 12 CATCH	S-CZ-1		CLEAR ZONE CRITERIA	
COFILE OF FAMPS	S	7			BASIN (FOR USE WITH 6" NOVMOUNTABLE CURB)	S-CC-1		CRASH CUSHION	
OSION PREVENT	TION AND SEDIMENT CONTROL NOTES	8	D-CB-12RB	03-11-14	STANDARD PRECAST 60" AND 72" CIRCULAR NO. 12	0-00-2		CRASH CUSHION (CATING) BARREL ARRAY	
OSION PREVENT	TION AND SEDIMENT CONTROL (EPSC) P	LANS9-14			CATCH BASIN (FOR USE WITH 6" NONMOUNTABLE CURB)	S-GR31-1	12-01-14	W-BEAM GUARDRAIL	
AFFIC CONTROL	_ PLAN	15, 15A	D-CB-12RC	03-11-14	STANDARD PRECAST 84" THRU 120" CIRCULAR NO. 12	S-GRS-3		SPECIAL CASE GUARDRAIL FOOTING	
VEMENT EDGE DI	DROP-OFF TRAFFIC CONTROL NOTES	15B			CATCH BASIN (FOR USE WITH 6" NONMOUNTABLE CURB)	S-GRC-1		GUARDRAIL CONNECTION TO BRIDGE ENDS OR	
SNING & PAVEMEN	ENT MARKING PLANS	16, 16A	D-CB-12S	03-11-14	STANDARD RECTANGULAR CONCRETE NO. 12 CATCH		. 19200 777	BARRIER WALL	
3N SCHEDULE SH	HEET	17-17B			BASIN	S-GRT-2	11-03-14	TYPE 38 GUARDRAIL TERMINAL	
DADWAY CROSS S	SECTIONS	18-34	D-CB-12SB	03-11-14	STANDARD 4' X 4' SQUARE CONCRETE NO. 12 CATCH BASIN	S-GRT-2P		EARTH PAD FOR TYPE 38 TERMINAL	
DE ROAD CROSS	S SECTIONS	35-36	D-CB-12SC	03-11-14	STANDARD 5'2" X 5'2" SQUARE CONCRETE NO. 12	S-GRT-4	11-06-14	TYPE 13 GUARDRAIL TERMINAL (TRAILING END)	
ILITIES INDEX		U1-1	D-0B-1230	03-11-14	CATCH BASIN	S-GRA-3		GUARDRAIL ANCHOR FOR TYPE 21, 13 AND IN-LINE TERMINALS	
ORM WATER POL	DLLUTION PREVENTION PLAN (SWPPP) INI	DEXS-1	D-CB-12SD	03-11-14	STANDARD 7' X 7' SQUARE CONCRETE NO. 12 CATCH BASIN	S-SSMB-2	08-19-13	51" SINGLE SLOPE CONCRETE BARRIER WALL	
WG. NO. REV	V. DESCRIPTION		D-CB-12SE	03-11-14	STANDARD 9' X 9' SQUARE CONCRETE NO. 12 CATCH	S-SSMB-4	07-30-10	FLARED SINGLE SLOPE CONCRETE MEDIAN BARRI	ER
DADWAY DES	SIGN STANDARDS		D-00-125E	03-11-14	BASIN			WALL (VERTICAL BACK)	
D-A-1 12-18-	6-99 STANDARD ABBREVIATIONS		D-CB-38RB	03-11-14	STANDARD PRECAST CIRCULAR NO. 38 CATCH BASIN	S-SSMB-9	07-16-13	SINGLE SLOPE BARRIER WALL FOR GRADE SEPARATED MEDIAN	
D-L-1 10-26-	26-94 STANDARD LEGEND		D-CB-38S	08-01-12	STANDARD 32' X 32" SQUARE CONCRETE NO 38 CATCH BASIN	TRAFFIC	CONTROL	APPURTENANCES	
D-L-2 09-05-	5-01 STANDARD LEGEND FOR UTILIT	Y INSTALLATIONS	D-CB-38SB	03-11-14	STANDARD4' X 4' SQUARE CONCRETE NO. 38 CATCH	T-FAB-1	05-27-97	FLASHING YELLOW ARROW BOARD	
D-L-5 05-01-	91-08 STANDARD LEGEND FOR EROSI SEDIMENT CONTROL	ON PREVENTION AND	D-CB-38SC	03-11-14	BASIN	T-M-1	07-24-14	DETAILS OF PAVEMENT MARKINGS FOR CONVENTIONAL ROADS AND MARKING	
D-L-6 03-30-	80-10 STANDARD LEGEND FOR EROSI SEDIMENT CONTROL	ON PREVENTION AND	D-CB-303C	03-11-14	STANDARD5'2" X 5'2" SQUARE CONCRETE NO. 38 CATCH BASIN			ABBREVIATIONS	
D-L-7 05-24-	4-12 STANDARD LEGEND FOR EROSI	ON PREVENTION AND	D-CB-99	05-20-14	MISCELLANEOUS DETAILS FOR RECTANGULAR STRUCTURES	T-M-2	07-24-14	DETAILS OF PAVEMENT MARKINGS FOR CONVENTIONAL ROADS	
2115.2 00.05	SEDIMENT CONTROL		D-CB-99R	03-11-14	MISCELLANEOUS DETAILS FOR ROUND STRUCTURES	T-M-5	04-23-13	MARKING DETAILS FOR EXPRESSWAYS & FREEWA	YS
D-UD-3 09-05-			D-CB-99RA	03-19-14	BILL OF STEEL FOR ROUND CATCH BASIN LIDS	T-M-6	06-22-12	MARKING DETAIL FOR EXPRESSWAY & FREEWAY INTERCHANGES	
D-UD-4 05-27-			D-CB-99RB		ROUND JUNCTION BOX AND SPRING DRAIN BOX	T-M-7	01-12-12	GORE MARKING DETAILS FOR EXPRESSWAY &	
D-UD-9 12-18-	8-94 LATERAL UNDERDRAIN ENDWAL SLOPES	L DETAIL FOR 6:1	D-CBB-12A	05-27-01	TYPE "B" CAST IRON FRAME, GRATE & NONMOUNTABLE INLET DETAILS FOR NOS. 10, 12, 14,	I -IVI-7	01-12-12	FREEWAY INTERCHANGES	
001-S-11 04-04-	DESIGN AND CONSTRUCTION DI SLOPE DEVELOPMENT	ETAILS FOR ROADSIDE	D CD2 42	05.27.01	16, & 17 TYPE CATCH BASINS	T-M-8	01-12-12	MARKING DETAILS FOR EXPRESSWAYS & FREEWA	YS
001-S-11A 10-15-		DESIGN AND	D-CBB-42	U5-27-U1	CAST IRONGRATE DETAILS FOR NOS. 42, 43 & 44 TYPE CATCH EASINS	T-M-9 T-M-15	11-01-11	MARKING DETAILS FOR RAMP INTERSECTIONS ASPHALT SHOULDER RUMBLE STRIP INSTALLATION	N
001-SE-2 10-15-		ILS	D-JBS-1	08-01-12	STANDARD 32' X 32" SQUARE CONCRETE NO. 1 JUNCTION BOX			DETAILS FOR INTERSTATE AND ACCESS CONTROL ROUTES	
			D-JBS-2	08-01-12	STANDARD 4' X 4' SQUARE CONCRETE NO. 2				
001-S-11A 10-15-	SLOPE DEVELOPMENT 5-02 ROADSIDE DITCH DETAILS FOR CONSTRUCTION 5-02 URBAN SUPERELEVATION DETA	DESIGN AND	D-CB3-42 D-JBS-1 D-JBS-2		STANDARD 32' X 32" SQUARE CONCRETE NO. 1	T-M-9 T-M-15	11-01-11	ASPHALT SHOULDER RUMBLE STE DETAILS FOR INTERSTATE AND AG	RIP INSTALLATION

SEALED BY

HOMAS

AGRICULTURE

103

TENTALEMENT

TO TENTALEMEN

STATE OF TENNESSEE
DEPARTMENT OF TRANSPORTATION

INDEX AND STANDARD DRAWINGS

DWG. NO.	REV.	DESCRIPTION
TRAFFIC C	ONTROL	APPURTENANCES (CONT.)
T-PBR-1	06-30-09	INTERCONNECTED PORTABLE BARRIER RAIL
T-PBR-2	11-01-11	DETAIL FOR VERTICAL PANELS AND FLEXIBLE DELINEATORS
T-S-6	02-12-91	STANDARD MOUNTING DETAILS – BOLTED EXTRUDED PANELS
T-S-8	07-15-91	HIGHWAY SHIELDS USED ON STATE NUMBERED KOUTES AND ARROWS
T-S-9	06-10-14	STANDARD LAYOUT GROUND MOUNTED SIGNS
T-S-10	04-04-12	STANDARD MOUNTING DETAILS FLAT SHEET SIGNS ALUMINUM-STEEL DESIGN
T-S-11	06-06-11	DELINEATOR AND MILEPOST DETAILS
T-S-12	05-27-03	STANDARD STEEL GROUND MOUNTED SIGNS, BREAK- AWAY TYPE POST FOOTING DETAILS, SQUARE TUBES
T-0-10	07-20-12	STANDARD STEEL GROUND MOUNTED SIGNS, DREAK- AWAY POST FOOTING DETAILS, I-BEAMS
T-S-14	08-17-12	STANDARD STEEL GROUND MOUNTED SIGNS, BREAK-
T-S-17	07-19-13	STANDARD GROUND MOUNTED SIGNUSING PERFORATED/KNOCKOUT SQUARE TUBE
T-S-19	07-19-13	STANDARD STEEL SIGN SUPPORTS
T-S-23B	07-19-13	MULTI-DIRECTIONAL SLIP BASE BREAKAWAY STRUCTURAL PIPE SIGN SUPPORT
T-WZ-10	04-02-12	ADVANCE ROAD WORK SIGNING ON HIGHWAYS AND FREEWAYS
T-WZ-18	03-13-09	SHOULDER CLOSURE DETAIL FOR FREEWAYS AND DIVIDED HIGHWAYS
T-WZ-19	04-02-12	MEDIAN CROSS-OVER DETAIL ON DIVIDED HIGHWAYS
T-WZ-20	12-18-99	GEOMETRIC MEDIAN CROSS-OVER DETAIL ON DIVIDED HIGHWAYS
T-WZ-21	3-15-11	LANE CLOSURE WITH LEFT HAND MERGE AND LANE SHIFT
EROSION	PREVENT	TON AND SEDIMENT CONTROL
EC-STR-3B	08-01-12	SILT FENCE
EC-STR-3C	08-01-12	SILT FENCE WITH WIRE BACKING
EC-STR-3E	04-01-08	SILT FENCE FABRIC JOINING DETAILS
EC-STR-6	08-01-12	ROCK CHECK DAM
EC-STR-6A	08-01-12	ENHANCED ROCK CHECK DAM
EC-STR-19	04-01-08	CATCH BASIN PROTECTION
EC-STR-25	08-01-12	TEMPORARY CULVERT CROSSING, CONSTRUCTION EXIT, CONSTRUCTION FORD

EC-STR-27 08-01-12 TEMPORARY SLOPE DRAIN AND BERM

EROSION CONTROL BLANKET FOR SLOPE INSTALLATION

DWG.NO. REV. DESCRIPTION	V
--------------------------	---

TYPE	YEAR	PROJECT NO.	NO.
CONST.	2015	BR-I -75-3(155)	1 B

I-75 07100-3125-94

(CONST.)

SEALED BY

AGRICULTURE

AGRICULTURE

TOTAL

STATE OF TENNESSEE
DEPARTMENT OF TRANSPORTATION

INDEX AND STANDARD DRAWINGS

EC-STR-34

08-01-12

EC-STR-37 06-10-14 SEDIMENT TUBE

PROJECT COMMITMENTS					
COMMITMENT ID	SOURCEDIVISON	DESCRIPTION	STA. / LOCATION		
EDHZ001	ENVIRONMENTAL DIVISION, HAZARDOUS MATERIALS	Asbestos Containing Malerials (ACM) from bridges that are being demolished, rehabilitated or repaired. 2. Bridge No. # 07100750017, I-75 over SR 63, LM 11.24 (07-10075-11.2R) and Bridge No. 0710075018, I-75 over SR 63, LM 11.24 (07-10075-11.2R) and Bridge No. 0710075018, I-75 over SR 63, LM 11.24 (07-10075-11.2L), have ACM in the texture coat located on the parapet rails. Abatement of this material is required prior to demolition of the bridge. Abatement should be accomplished per SP202ACM Special Provsion Regarding Removal of Asbestos-Containing Materials. 3. State of Tennessee asbestos accreditation requirements (TCA 1200-01-20) mandate that ACM abatement work be performed by an accredited firm (contractor) using accredited abatement workers and supervisors. 4. The contractor shal be responsible for submitting a notice to the TDEC, Division of Air Pollution Control ten (10) days in advance of any ACM abatement or demolition.	L.M. 11,24		
			35. <u>.</u> 37		

	TYPE	YEAR	PROJECT NO.	SHEET NO.
	CONST.	2015	BR-I -75-3(155)	1 C
П				

I-75 07100-3125-94

CAMPBELL CO (CONST.)

SEALED BY

SEALED BY

AGRICULTURE

AGRICULTU

STATE OF TENNESSEE
DEPARTMENT OF TRANSPORTATION

PROJECT COMMITMENTS

ITEM NO.	DESCRIPTION	UNIT	QLANTITY
105-01	CONSTRUCTION STAKES, LINES AND GRADES	LS	1
201-01	CLEARING AND GRUBBING	LS	1
203-01	ROAD & DRAINAGE EXCAVATION (UNCLASSIFIED)	C.Y.	5727
203-03	BORFOW EXCAVATION (UNCLASSIFIED)	C.Y.	7006
203-04	PLACNG AND SPREADING TOPSOIL	C.Y.	1753
203-06	WATER	M.G.	163
203-07	FURNSHING & SPREADING TOPSOIL	C.Y.	887
204-08-01	BACKFILL MATERIAL (FLOWABLE FILL)	C.Y.	18
209-05	SEDIMENT REMOVAL	C.Y.	177
209-08.02	TEMPORARY SILT FENCE (WITH BACKING)	L.F.	888
209-08.03	TEMPORARY SILT FENCE (WITHOUT BACKNG)	L.F.	1142
209-08.07	ROCK CHECK DAM PER	EACH	61
209-08.08	ENHANCED ROCK CHECK DAM	EACH	8
209-40.30	CATCH BASIN PROTECTON (TYPE A)	EACH	16
303-01	MINERAL AGGREGATE, TYPE A BASE, GRADING D	TON	21860
	mile to the order of the order	1011	21000
307-01.01	ASPHALT CONCRETE MIX (PG64-22) (BPMB-HM) GRADING A	TON	111
307-01.02	ASPHALT CEMENT (PG64-22) (BPMB-HM) GRADING A-S	TON	3
307-01.03	ACCRECATE (DPMB-I IM) CRADING A-8 MIX	TON	04
307-01.08	ASPHALT CONCRETE MX (PG64-22) (BPMB-HM) GRADING B-N2	TON	631
307-03.01	ASPHALT CONCRETE MX (PG76-22) (BPMB-HM) GRADING A	TON	14816
307-03.02	PERF. GRADE ASPH. CEMENT(PG76-22)GFADING AS	TON	131
307-03.03	AGGREGATE(BPMB-HM) GRADING AS	TON	3885
307-03.08	ASPHALT CONCRETE MIX (PG76-22) (BPMB-HM) GRADING B-N2	TON	4495
402-01	BITUNINOUS MATERIAL FOR PRIME COAT (PC)	TON	50
403-01	BITUNINOUS MATERIAL FOR TACK COAT (TC)	TON	21
444 04 07	ACC MIX (DOCA 20) CDANING E CHOLLI DED	TON	040
411-01.07	ACS MIX (PG64-22) GRADING E SHOULDER	TON	318
411-01.10	ACS MIX(PG64-22) GRADING D	TON	98
411-03.10	ACS MIX(PG70-22) GRADING D	TON	2238
411-12.01	SCOFING SHOULDERS (CONTINUOUS) (16IN WIDTH)	L.M.	1.1
415-01.01	COLD PLANING BITUMINOUS PAVEMENT	TON	1200
507-03.02	18" CONCRETE PIPE CU_VERT (CLASS III)	L.F.	852
607-07.02	36" CONCRETE PIPE CULVERT (CLASS III)	L.F.	233
611-02.12	JUNCTION BOX, TYPE 3	EACH	2
311-12.02	CATCH BASINS, TYPE 12, > 4' - 8' DEPTH	EACH	2
611-38.01	CATCH BASINS, TYPE 38, 0' - 4' DEPTH	EACH	5
611-38.03	CATCH BASINS, TYPE 38, > 8' - 12' DEPTH	EACH	1
702-03	CONCRETE COMBINED CURB & GUTTER	C.Y.	35
705-01.01	GUAFDRAIL AT BRIDGE ENDS	L.F.	108
705-01.01	SINGLE GUARDRAIL (TYPE 2)	L.F.	1707
705-04.03	GUAFDRAIL TERMINAL (TYPE 13)	EACH	3
705-04.07	TAN ENERGY ABSORBING TERM (NCHRP 350, TL3)	EACH	3
705-08 13 705-08.51	PERNANENT IMPACT ATTENUATOR NCHRP350 TL-3 PORTABLE IMPACT ATTENUATOR NCHRP350 TL-3	EACH	2 8
707.00.11	HIGH-VISIBILITY CONSTRUCTION FENCE	L.F.	2370
707-08.11			
707-08.11 709-05.05	MACHINED RIP-RAP (CLASS A-3)	TON	699


2-02	AGGREGATE UNDERDRAINS (WITH PIPE) LATERAL UNDERDRAIN LATERAL UNDERDRAIN ENDWALL (6:1) 51IN SINGLE SLOPE CONCRETE BARRIER WALL TRAFFIC CONTROL INTERCONNECTED PORTABLE BARRIER RAIL FLEXIBLE DRUMS (CHANNELIZING) WARNING LIGHTS (TYPE A) WARNING LIGHTS (TYPE C) ARROW BOARD (TYPE C) SICNS (CONSTRUCTION) VERTICAL PANELS TEMPORARY BARRICADES (TYPE III) CHANGEABLE MESSAGE SIGN JNIT CLASS A CONCRETE (FOUNDATION FOR SIGN SUPPORTS) STEEL BAR REINFORCEMENT(FOUNDATION FOR SIGN SUPPORTS) FLEXIBLE DELINEATOR (WHITE) STEEL I-BEAMS & WF-BEAMS(EREAKAWAY) SIGN SUPPORT PERFORATED/KNOCKOUT SQUARE TUBE POST SQUARE TUBE SIGN SUPPORT	L.F. L.F. EACH L.F. LS L.F. EACH EACH EACH EACH EACH EACH EACH EACH	2728 530 16 1968 19900 450 4 450 2 1005 330 48 4 4 1007 60
-06.15 -05.71 -05.71 -05.71 -05.71 -05.71 -02.02 -04.01 -05.01 -05.03 -06.01 -07.03 -16.01 -07.03 -16.01 -01.02 -02.14 -06 -11.02 -11.05 -11.05 -11.02	LATERAL UNDERDRAIN LATERAL UNDERDRAIN ENDWALL (6:1) 51IN SINGLE SLOPE CONCRETE BARRIER WALL TRAFFIC CONTROL INTERCONNECTED PORTABLE BARRIER RAIL FLEXIBLE DRUMS (CHANNELIZING) WARNING LIGHTS (TYPE A) WARNING LIGHTS (TYPE C) ARROW BOARD (TYPE C) GIGNS (CONSTRUCTION) VERTICAL PANELS TEMPORARY BARRICADES (TYPE III) CHANGEABLE MESSAGE SIGN JNIT CLASS A CONCRETE (FOUNDATION FOR SIGN SUPPORTS) STEEL BAR REINFORCEMENT(FOUNDATION FOR SIGN SUPPORTS) FLEXIBLE DELINEATOR (WHITE) STEEL I-BEAMS & WF-BEAMS(EREAKAWAY) SIGN SUPPORT PERFORATED/KNOCKOUT SQUARE TUBE POST	EACH L.F. EACH EACH EACH EACH C.F. EACH C.Y. LB. EACH LB.	16 1968 1 9900 450 4 450 2 1005 330 48 4 4 1007 60
-05.71 -01 -02.02 -04.01 -05.01 -05.03 -06.03 -06.01 -07.03 -16.01 -01.02 -01.02 -01.02 -01.02 -01.02 -01.02 -01.02 -01.02	TRAFFIC CONTROL INTERCONNECTED PORTABLE BARRIER RAIL FLEXIBLE DRUMS (CHANNELIZING) WARNING LIGHTS (TYPE A) WARNING LIGHTS (TYPE C) ARROW BOARD (TYPE C) GIONS (CONSTRUCTION) VERTICAL PANELS TEMPORARY BARRICADES (TYPE III) CHANGEABLE MESSAGE SIGN JNIT CLASS A CONCRETE (FOUNDATION FOR SIGN SUPPORTS) STEEL BAR REINFORCEMENT(FOUNDATION FOR SIGN SUPPORTS) FLEXIBLE DELINEATOR (WHITE) STEEL I-BEAMS & WF-BEAMS(EREAKAWAY) SIGN SUPPORT PERFORATED/KNOCKOUT SQUARE TUBE POST	L.F. LS L.F. EACH EACH EACH S.F. L.F. EACH C.Y. LB. EACH LB.	1968 1 9900 450 4 450 2 1005 330 48 4 4 1007 60
2-01 2-02.02 2-04.01 2-05.03 2-06.03 2-06.01 2-07.03 2-06.01 2-07.03 2-06.01 2-07.03 2-08.01 2-07.03 2-08.01 2-07.03 2-08.01 2-08.0	TRAFFIC CONTROL INTERCONNECTED PORTABLE BARRIER RAIL FLEXIBLE DRUMS (CHANNELIZING) WARNING LIGHTS (TYPE A) WARNING LIGHTS (TYPE C) ARROW BOARD (TYPE C) SIGNS (CONSTRUCTION) VERTICAL PANELS TEMPORARY BARRICADES (TYPE III) CHANGEABLE MESSAGE SIGN JNIT CLASS A CONCRETE (FOUNDATION FOR SIGN SUPPORTS) STEEL BAR REINFORCEMENT(FOUNDATION FOR SIGN SUPPORTS) FLEXIBLE DELINEATOR (WHITE) STEEL I-BEAMS & WF-BEAMS(EREAKAWAY) SIGN SUPPORT PERFORATED/KNOCKOUT SQUARE TUBE POST	LS L.F. EACH EACH EACH EACH E.F. S.F. L.F. EACH C.Y. LB. EACH LB.	1 9900 450 4 450 2 1005 330 48 4 4
2-02.(2 2-04.(1 2-05.(1 2-05.(3 2-06.(3 2-06.(1 2-07.(3 2-06.(1 2-07.(3 2-16.(1 2-01.(1 2-0	INTERCONNECTED PORTABLE BARRIER RAIL FLEXIBLE DRUMS (CHANNELIZING) WARNING LIGHTS (TYPE A) WARNING LIGHTS (TYPE C) ARROW BOARD (TYPE C) SIGNS (CONSTRUCTION) VERTICAL PANELS TEMPORARY BARRICADES (TYPE III) CHANGEABLE MESSAGE SIGN JNIT CLASS A CONCRETE (FOUNDATION FOR SIGN SUPPORTS) STEEL BAR REINFORCEMENT(FOUNDATION FOR SIGN SUPPORTS) FLEXIBLE DELINEATOR (WHITE) STEEL I-BEAMS & WF-BEAMS(EREAKAWAY) SIGN SUPPORT PERFORATED/KNOCKOUT SQUARE TUBE POST	L.F. EACH EACH EACH EACH S.F. S.F. L.F. EACH C.Y. LB. EACH LB.	9900 450 4 450 2 1005 330 48 4 4 1007
2-04.01 2-05.03 2-06.03 2-08.03 2-08.03 2-08.01 2-07.03 2-16.01 2-01.01 2-01.02 2-02.14 2-06 3-11.02 3-11.05 3-11.05 3-11.02	FLEXIBLE DRUMS (CHANNELIZING) WARNING LIGHTS (TYPE A) WARNING LIGHTS (TYPE C) ARROW BOARD (TYPE C) SIGNS (CONSTRUCTION) VERTICAL PANELS TEMPORARY BARRICADES (TYPE III) CHANGEABLE MESSAGE SIGN JNIT CLASS A CONCRETE (FOUNDATION FOR SIGN SUPPORTS) STEEL BAR REINFORCEMENT(FOUNDATION FOR SIGN SUPPORTS) FLEXIBLE DELINEATOR (WHITE) STEEL I-BEAMS & WF-BEAMS(EREAKAWAY) SIGN SUPPORT PERFORATED/KNOCKOUT SQUARE TUBE POST	EACH EACH EACH EACH E.F. S.F. L.F. EACH C.Y. LB. EACH LB.	450 4 450 2 1005 330 48 4 4 1007 60
2-05.01 2-05.03 2-08.03 2-08.03 2-06.01 2-07.03 2-16.01 2-01.01 2-01.02 2-02.14 2-06 3-11.02 3-11.05 3-11.02 3-11.05 3-11.02	WARNING LIGHTS (TYPE A) WARNING LIGHTS (TYPE C) ARROW BOARD (TYPE C) EIGNS (CONSTRUCTION) VERTICAL PANELS TEMPORARY BARRICADES (TYPE III) CHANGEABLE MESSAGE SIGN JNIT CLASS A CONCRETE (FOUNDATION FOR SIGN SUPPORTS) STEEL BAR REINFORCEMENT(FOUNDATION FOR SIGN SUPPORTS) FLEXIBLE DELINEATOR (WHITE) STEEL I-BEAMS & WF-BEAMS(EREAKAWAY) SIGN SUPPORT PERFORATED/KNOCKOUT SQUARE TUBE POST	EACH EACH EACH E.F. S.F. L.F. EACH C.Y. LB. EACH LB.	4 450 2 1005 330 48 4 4 1007
2-05.C3 2-08.C3 2-06.C1 2-07.C3 2-16.C1 2-07.C3 2-16.C1 2-07.C3 2-16.C1 2-07.C3 2-16.C1 2-07.C3 2-16.C1 2-07.C3 2-16.C1 2-17.C2 2-1	WARNING LIGHTS (TYPE C) ARROW BOARD (TYPE C) SIGNS (CONSTRUCTION) VERTICAL PANELS TEMPORARY BARRICADES (TYPE III) CHANGEABLE MESSAGE SIGN JNIT CLASS A CONCRETE (FOUNDATION FOR SIGN SUPPORTS) STEEL BAR REINFORCEMENT(FOUNDATION FOR SIGN SUPPORTS) FLEXIBLE DELINEATOR (WHITE) STEEL I-BEAMS & WF-BEAMS(EREAKAWAY) SIGN SUPPORT PERFORATED/KNOCKOUT SQUARE TUBE POST	EACH EACH 6.F. S.F. L.F. EACH C.Y. LB. EACH LB.	450 2 1005 330 48 4 4 1007
1-08.C3 1-06.C1 1-07.C3 1-16.C1 1-01.C1 1-01.C2 1-02.14 1-06 1-11.C2 1-11.C5 1-11.C5 1-13.C2	ARROW BOARD (TYPE C) SIGNS (CONSTRUCTION) VERTICAL PANELS TEMPORARY BARRICADES (TYPE III) CHANGEABLE MESSAGE SIGN JNIT CLASS A CONCRETE (FOUNDATION FOR SIGN SUPPORTS) STEEL BAR REINFORCEMENT(FOUNDATION FOR SIGN SUPPORTS) FLEXIBLE DELINEATOR (WHITE) STEEL I-BEAMS & WF-BEAMS(EREAKAWAY) SIGN SUPPORT PERFORATED/KNOCKOUT SQUARE TUBE POST	EACH S.F. S.F. L.F. EACH C.Y. LB. EACH LB.	2 1065 330 48 4 4 1007 60
-06 -06.C1 -07.C3 -16.C1 -01.C1 -01.C2 -02.14 -06 -11.C2 -11.C5 -11.C2	SIGNS (CONSTRUCTION) VERTICAL PANELS TEMPORARY BARRICADES (TYPE III) CHANGEABLE MESSAGE SIGN JNIT CLASS A CONCRETE (FOUNDATION FOR SIGN SUPPORTS) STEEL BAR REINFORCEMENT(FOUNDATION FOR SIGN SUPPORTS) FLEXIBLE DELINEATOR (WHITE) STEEL I-BEAMS & WF-BEAMS(EREAKAWAY) SIGN SUPPORT PERFORATED/KNOCKOUT SQUARE TUBE POST	E.F. S.F. L.F. EACH C.Y. LB. EACH LB.	1065 330 48 4 4 1007 60
-06.C1 -07.C3 -16.C1 -01.C1 -01.C2 -02.14 -06 -11.C2 -11.C5 -11.C2	SIGNS (CONSTRUCTION) VERTICAL PANELS TEMPORARY BARRICADES (TYPE III) CHANGEABLE MESSAGE SIGN JNIT CLASS A CONCRETE (FOUNDATION FOR SIGN SUPPORTS) STEEL BAR REINFORCEMENT(FOUNDATION FOR SIGN SUPPORTS) FLEXIBLE DELINEATOR (WHITE) STEEL I-BEAMS & WF-BEAMS(EREAKAWAY) SIGN SUPPORT PERFORATED/KNOCKOUT SQUARE TUBE POST	E.F. S.F. L.F. EACH C.Y. LB. EACH LB.	330 48 4 4 4 1007 60
-07.C3 -16.C1 -01.C1 -01.C2 -02.14 -06 -11.C2 -11.C5 -11.21 -13.C2	VERTICAL PANELS TEMPORARY BARRICADES (TYPE III) CHANGEABLE MESSAGE SIGN JNIT CLASS A CONCRETE (FOUNDATION FOR SIGN SUPPORTS) STEEL BAR REINFORCEMENT(FOUNDATION FOR SIGN SUPPORTS) FLEXIBLE DELINEATOR (WHITE) STEEL I-BEAMS & WF-BEAMS(EREAKAWAY) SIGN SUPPORT PERFORATED/KNOCKOUT SQUARE TUBE POST	L.F. EACH C.Y. LB. EACH LB.	48 4 4 1007 60
-07.C3 -16.C1 -01.C1 -01.C2 -02.14 -06 -11.C2 -11.C5 -11.21 -13.C2	TEMPORARY BARRICADES (TYPE III) CHANGEABLE MESSAGE SIGN JNIT CLASS A CONCRETE (FOUNDATION FOR SIGN SUPPORTS) STEEL BAR REINFORCEMENT(FOUNDATION FOR SIGN SUPPORTS) FLEXIBLE DELINEATOR (WHITE) STEEL I-BEAMS & WF-BEAMS(EREAKAWAY) SIGN SUPPORT PERFORATED/KNOCKOUT SQUARE TUBE POST	L.F. EACH C.Y. LB. EACH LB.	48 4 4 1007 60
3-01.01 3-01.02 3-02.14 3-06 3-11.02 3-11.05 3-11.21 3-13.02	CLASS A CONCRETE (FOUNDATION FOR SIGN SUPPORTS) STEEL BAR REINFORCEMENT(FOUNDATION FOR SIGN SUPPORTS) FLEXIBLE DELINEATOR (WHITE) STEEL I-BEAMS & WF-BEAMS(EREAKAWAY) SIGN SUPPORT PERFORATED/KNOCKOUT SQUARE TUBE POST	C.Y. LB. EACH LB.	4 1007 60
3-01.01 3-01.02 3-02.14 3-06 3-11.02 3-11.05 3-11.21 3-13.02	CLASS A CONCRETE (FOUNDATION FOR SIGN SUPPORTS) STEEL BAR REINFORCEMENT(FOUNDATION FOR SIGN SUPPORTS) FLEXIBLE DELINEATOR (WHITE) STEEL I-BEAMS & WF-BEAMS(EREAKAWAY) SIGN SUPPORT PERFORATED/KNOCKOUT SQUARE TUBE POST	C.Y. LB. EACH LB.	4 1007 60
3-01.02 3-02.14 3-06 3-11.02 3-11.05 3-13.02	STEEL BAR REINFORCEMENT(FOUNDATION FOR \$IGN SUPPORTS) FLEXIBLE DELINEATOR (WHITE) STEEL I-BEAMS & WF-BEAMS(EREAKAWAY) SIGN SUPPORT PERFORATED/KNOCKOUT SQUARE TUBE POST	LB. EACH LB.	60
3-02.14 3-06 3-11.02 3-11.05 3-11.21 3-13.02	FLEXIBLE DELINEATOR (WHITE) STEEL I-BEAMS & WF-BEAMS(EREAKAWAY) SIGN SUPPORT PERFORATED/KNOCKOUT SQUARE TUBE POST	EACH LB.	60
3-06 3-11.02 3-11.05 3-11.21 3-13.02	STEEL I-BEAMS & WF-BEAMS(EREAKAWAY) SIGN SUPPORT PERFORATED/KNOCKOUT SQUARE TUBE POST	LB.	
3-11.02 3-11.05 3-11.21 3-13.02	PERFORATED/KNOCKOUT SQUARE TUBE POST		2465
1-11.05 1-11.21 1-13.02			428
-11.21 -13.02			
-13.02		LB.	231
	P POST SLIP BASE	EVCH	4
40 00	FLAT SHEET ALUMINUM SIGNS (0.080" THICK)	S.F.	115
-13.C3	FLAT SHEET ALUMINUM SIGNS (0.100" THICK)	S.F.	39
-14	EXTRUDED ALUMINUM PANEL SIGNS	S.F.	205
-15	REMOVAL OF SIGNS, POSTS AND FOOTINGS	LS	1
-01.C5	TEMPORARY RAISED PAVEMENT MARKER	EACH	468
			22
-01.23	SNWPLWBLE PVMT MRKRS (BI-DIR)(2 COLOR)	EACH	169
-02.04	PLASTIC PAVEMENT MARKING(CHANNELIZATION STRIPING)	S.Y.	134
-02.05	PLASTIC PAVEMENT MARKING STOP LINE)	L.F.	120
-02.06	PLASTIC PAVEMENT MARKING TURN LANE ARROW)	EACH	2
-02.07	PLASTIC PAVEMENT MARKING (24" BARRIER LINE)	L.F.	607
-04.04	PLASTIC PAVEMENT MARKING (TRANSVERSE SHOULDER)	L.F.	1944
-04.06	PLASTIC PAVEMENT MARKING (WRONG WAY ARROW)	EACH	2
-05.20	PAINTED PAVEMENT MARKING (6" LINE)	L.M.	10
-08.30	HYDROBLAST REMOVAL OF PAVEMENT MARKING (LINE)	L.M.	2.2
-12.C2	ENHANCED FLATLINE THERMO PVMT MRKNG (6IN LINE)	L.M.	3.5
-12.C5	ENHANCED FLATLINE THERMO PVMT MRKNG (6IN DOTTED LINE)	L.F.	2587
-12.06	ENHANCED FLAT LINE THERMO (8IN LINE)	L.F.	2070
-01	MOBILIZATION	LS	1
-10.03	GEOTEXTILE (TYPE III)(EROSION CONTROL)	S.Y.	344
-11.01	TEMPORARY SEDIMENT TUBE (IN	L.F.	1531
-01	SEEDING (WITH MULCH)	UNIT	83
-01.C7	TEMPORARY SEEDING (WITH MULCH)	UNIT	133
-03	WATER (SEEDING & SODDING)	M.G.	7
-12.C1	EROSION CONTROL BLANKET (TYPE I)	S.Y.	7363
5- 5- 5- 5- 5- 5- 5- 5- 5- 5- 5- 5- 5- 5	01.22 01.23 02.04 02.05 02.06 02.07 04.06 05.20 08.30 12.02 12.05 10.03 11.01 01.07 03.00	01.05 TEMPORARY RAISED PAVEMENT MARKER 01.22 SNWPLWBLE PVMT MRKRS (MONO-DIR)(1 COLOR) 01.23 SNWPLWBLE PVMT MRKRS (BI-DIR)(2 COLOR) 02.04 PLASTIC PAVEMENT MARKING (CHANNELIZATION STRIPING) 02.05 PLASTIC PAVEMENT MARKING ISTOP LINE) 02.06 PLASTIC PAVEMENT MARKING ITURN LANE ARRCW) 02.07 PLASTIC PAVEMENT MARKING ITURN LANE ARRCW) 02.09 PLASTIC PAVEMENT MARKING ITWANGVERSE SHOULDER) 04.04 PLASTIC PAVEMENT MARKING IWRONG WAY ARROW) 05.20 PAINTED PAVEMENT MARKING IWRONG WAY ARROW) 05.20 PAINTED PAVEMENT MARKING (6" LINE) 06.830 HYDROBLAST REMOVAL OF PAVEMENT MARKING (LINE) 07.12.05 ENHANCED FLATLINE THERMO PVMT MRKNG (6IN LINE) 08.10 ENHANCED FLATLINE THERMO PVMT MRKNG (6IN DOTTED LINE) 09.11 MOBILIZATION 19.03 GEOTEXTILE (TYPE III)(EROSION CONTROL) 19.01 TEMPORARY SEDIMENT TUBE 8IN 19.01 SEEDING (WITH MULCH) 19.01 WATER (SEEDING & SODDING)	O1.05 TEMPORARY RAISED PAVEMENT MARKER O1.22 SNWPLWBLE PVMT MRKRS (MONO-DIR)(1 COLOR) EACH O1.23 SNWPLWBLE PVMT MRKRS (BIDIR)(2 COLOR) EACH O2.04 PLASTIC PAVEMENT MARKING (CHANNELIZATION STRIPING) S.Y. O2.05 PLASTIC PAVEMENT MARKING ISTOP LINE) L.F. O2.06 PLASTIC PAVEMENT MARKING ITURN LANE ARRCW) EACH O2.07 PLASTIC PAVEMENT MARKING 17 BARRIER LINE) L.F. O4.04 PLASTIC PAVEMENT MARKING 17 BARRIER LINE) L.F. O4.05 PLASTIC PAVEMENT MARKING 18 BARRIER LINE) L.F. O4.06 PLASTIC PAVEMENT MARKING 18 WRONG WAY ARROW) EACH O5.20 PAINTED PAVEMENT MARKING (6" LINE) L.M. O5.20 PAINTED PAVEMENT MARKING (6" LINE) L.M. O5.21 ENHANCED FLATLINE THERMO PVMT MRKNG (6IN LINE) L.M. O5.22 ENHANCED FLATLINE THERMO PVMT MRKNG (6IN DOTTED LINE) L.F. O5.04 MOBILIZATION L.F. O5.05 GEOTEXTILE (TYPE III)(EROSION CONTROL) S.Y. O5.07 SEEDING (WITH MULCH) UNIT O5.08 WATER (SEEDING & SODDING) M.G.

TYPE	YEAR	PROJECT NO.	SHEET NO.
CONST.	2015	BR-I -75-3(155)	2A

I-75 07100-3125-94

CAMPBELL CO. (CONST.)

- 1) SEE SUBSECTION 209.07 OF THE STANDARD SPECIFICATIONS FOR MAINTENANCE REPLACEMENT.
- (2) SEE SHEET NO. 15A AND 15B FOR CONSTRUCTION SIGN LOCATIONS.
 (3) TO BE INCREASED AND DECREASED AS DIRECTED BY T.D.O.T. SUPERVISOR.
- (4) FOR TEMPORARY PAVEMENT MARKING ON INTERMEDIATE LAYERS.
- (5) TO BE USED FOR TEMPORARY CONSTRUCTION EXIT.
- (6) THIS ITEM SHALL BE A PORTABLE ENERGY ABSORBING TERMINAL MEETING THE REQUIRMENTS OF NCHRP 350 FOR TEST LEVEL 3. EXAMPLES WOULD BE A QUAD-GUARD, A REACT 350 OR A TRACC, THE PAY ITEM WILL INCLUDE FURNISHING AND INSTALLING ALL COMPONENTS AS SHOWN ON THE MANUFACTURER'S DRAWING.
- (7) INCLUDES 29 CY FOR TEMPORARY CONSTRUCTION EXIT 8 INCLUDE 344 SY FOR TEMPORARY CONSTRUCITON EXIT
- 9 TO BE USED FOR S.R. 63
- (10) TO BE USED FOR TEMPORARY PAVEMENT MARKING
- 11) TO BE USED ON I-75
- 12) ITEM TO INCLUDE THE REMOVAL OF ANY EXISTING FLEXIBLE DELINEATOR AS DIRECTED BY THE ENGINEER
- (13) REMOVE SUPPORTS AND FOOTINGS ON SIGN NO.'S 28 AND 30 AND REMOVE SIGNS, SUPPORTS AND FOOTING ON APPROXIMATELY 30 EXISTING SIGNS WITHIN THE PROJECT LIMITS OR AS DIRECTED BY THE ENGINEER.
- (14) ANY DAMAGE TO THE PAVEMENT SURFACE CAUSED BY FAVMENT MARKING REMOVAL SHALL BE REPAIRED BY THE CONTRACTOR AT HIS EXPENSE BY METHODS AND MATERIALS ACCEPTABLE TO THE TDOT SUPERVISOR. THE END RESULT OF THE REMOVAL SHALL NOT CAUSE A CONDITION THAT APPEARS TO BE A LINE THAT CONFLICTS WITH THE CURRENT MARKINGS.
- (15) TO BE USED WITH LATERAL UNDERDRAINS
- (16) INCLUDES COST OF REMOVAL OF GUARDRAIL
- (17) TO BE USED AT BRDIEG DRAINS
- 18 INCLUDES 200 TONS FOR TEMPORARY CONSTRUCITON EXTS AND 499 TONS FOR BRIDGE



STATE OF TENNESSEE DEPARTMENT OF TRANSPORTATION

ESTIMATED ROADWAY QUANTITIES

GENERAL NOTES (CONT.)

CONSTRUCTION WORK ZONE & TRAFFIC CONTROL (CONT.)

- TRAFFIC CONTROL DEVICES SHALL NOT BE DISPLAYED OR ERECTED UNLESS RELATED CONDITIONS ARE PRESENT NECESSITATING WARNING.
- USE OF BARRICADES, PORTABLE BARRIER RAILS, VERTICAL PANELS, AND (2) DRUNS SHALL BE LIMITED TO THE IMMEDIATE AREAS OF CONSTRUCTION WHERE A HAZARD IS PRESENT. THESE DEVICES SHALL NOT BE STORED ALONG THE ROADWAY WITHIN THIRTY (30) FEET OF THE EDGE OF THE TRAVELED WAY BEFORE OR AFTER USE UNLESS PROTECTED BY GUARDRAIL, BRIDGE RAIL, AND/OR BARRIERS INSTALLED FOR OTHER PURPOSES FOR ROADWAYS WITH CURRENT ADT'S LESS THAN 1500 AND DESIGN SPEED OF LESS THAN 60 MPH. THIS DISTANCE SHALL INCREASE TO FORTY-FIVE (45) FEET FOR ROADWAYS WITH CURRENT ADT'S OF 150) OR GREATER AND DESIGN SPEED OF 60 MPH OR GREATER OR ON THE OUTSIDE OF A HORIZONTAL CURVE. THESE DEVICES SHALL BE REMOVED FROM THE CONSTRUCTION WORK ZONE WHEN THE ENGINEER DETERMINES THEY ARE NO LONGER NEEDED. WHERE THERE IS INSUFFICIENT RIGHT-OF-WAY TO PROVIDE FOR THIS REQUIRED SETBACK. THE CONTRACTOR SHALL DETERMINE THE ALTERNATE LOCATIONS AND REQUEST THE ENGINEER'S APPROVAL TO USE THEM.
- THE CONTRACTOR SHALL NOT BE PERMITTED TO PARK ANY VEHICLES OR CONSTRUCTION EQUIPMENT DURING PERIODS OF INACTIVITY, WITHIN THIRTY (30) FEET OF THE EDGE OF PAVEMENT WHEN THE LANE IS OPEN TO TRAFFIC UNLESS PROTECTED BY GUARDRAIL, BRIDGE RAIL, AND/OR BARRIERS INSTALLED FOR OTHER PURPOSES FOR ROADWAYS WITH CURRENT ADT'S LESS THAN 1500 AND DESIGN SPEED OF LESS THAN 60 MPH. THIS DISTANCE SHALL BE INCREASED TO FORTY-FIVE (45) FEET FOR ROADWAYS WITH CURRENT ADT'S OF 1500 OR GREATER AND DESIGN SPEED OF 60 MPH OR GREATER OR ON THE OUTSIDE OF A HORIZONTAL CURVE. PRIVATELY OWNED VEHICLES SHALL NOT BE ALLOWED TO PARK WITHIN THIRTY (30) FEET CF A OPEN TRAFFIC LANE AT ANY TIME UNLESS PROTECTED AS DESCRIBED ABOVE FOR ROADWAYS WITH CURRENT ADT'S LESS THAN 1500 AND DESIGN SPEED OF LESS THAN 60 MPH. THIS DISTANCE SHALL BE INCREASED TO FORTY-FIVE (45) FEET FOR ROADWAYS WITH CURRENT ADT'S OF 1500 OR GREATER AND DESIGN SPEED OF 60 MPH OR GREATER OR ON THE OUTSIDE OF A HORIZONTAL CURVE.. WHERE THERE IS INSUFFICIENT RIGHT-OF-WAY TO PROVIDE FOR THIS REQUIRED SETBACK, THE CONTRACTOR SHALL DETERMINE THE ALTERNATE LOCATIONS AND REQUEST THE ENGINEER'S APPROVAL TO USE THEM.
- ALL DETOUR AND CONSTRUCTION SIGNING SHALL BE IN STRICT ACCORDANCE WITH THE MANUAL ON UNIFORM TRAFFIC CONTROL
- ALL DETOURS SHALL BE PAVED, STRIPED, SIGNED AND THE VERTICAL PANELS ARE TO BE INPLACE BEFORE IT IS OPENED TO TRAFFIC.

EROSION PREVENTION AND SEDIMENT CONTROL DISTURBED AREA

- AREAS TO BE UNDISTURBED SHALL BE CLEARLY MARKED IN THE FIELD BEFORE CONSTRUCTION ACTIVITIES BEGIN.
- PRE-CONSTRUCTION VEGETATIVE GROUND COVER SHALL NOT BE DESTROYED, REMOVED OR DISTURBED (I.E. CLEARING AND GRUBBING INITIATED) MORE THAN 15 CALENDAR DAYS PRIOR TO GRADING OR EARTH MOVING ACTIVITIES UNLESS THE AREA IS MULCHED, SEEDED WITH MULCH OR OTHER TEMPORARY COVER IS INSTALLED.
- CLEARING, GRUBBING, AND OTHER DISTURBANCE TO RIPARIAN VEGETATION SHALL BE LIMITED TO THE MINIMUM NECESSARY FOR SLOPE CONSTRUCTION AND EQUIPMENT OPERATIONS. EXISTING VEGETATION SHOULD BE PRESERVED TO THE MAXIMUM EXTENT POSSIBLE. UNNECESSARY VEGETATION REMOVAL IS PROHIBITED.
- ALL DISTURBED AREAS SHALL BE PROPERLY STABILIZED AS SOON AS PRACTICABLE. PRIORITY SHALL BE GIVEN TO FINISHING OPERATIONS AND PERVANENT EPSC MEASURES OVER TEMPORARY EPSC MEASURES ON ALL PROJECTS.
- CONSTRUCTION SHALL BE SEQUENCED AND STAGED TO MINIMIZE THE EXPOSURE TIME OF GRADED OR DENUDED SOIL AREAS, PRESERVE TOPSOIL, AND MINIMIZE SOIL COMPACTION.
- NO MORE THAN 50 ACRES OF ACTIVE SOIL DISTURBANCE IS ALLOWED AT ANY TIME DURING THE CONSTRUCTION OF THE PROJECT. OFF-SITE BORROW OR WASTE AREAS ARE TO BE INCLUDED IN THE TOTAL DISTURBED AREA IF THE BORROW OR WASTE AREA IS EXCLUSIVE TO THE PROJECT PER TDOT'S WASTE AND BORROW MANUAL

SEDIMENT CONTROL

- EPSC MEASURES SHALL BE INSTALLED AND FUNCTIONAL PRIOR TO ANY EARTH MOVING OPERATIONS, AND SHALL BE MAINTAINED THROUGHOUT THE CONSTRUCTION PERIOD.
- THE CONTRACTOR SHALL ESTABLISH AND MAINTAIN A PROACTIVE METHOD (8) TO PREVENT THE OFF-SITE MIGRATION OR DEPOSIT OF SEDIMENT ON ROADWAYS USED BY THE GENERAL PUBLIC. IF SEDIMENT ESCAPES THE CONSTRUCTION SITE, OFF-SITE ACCUMULATIONS OF SEDIMENT THAT HAVE NOT REACHED A STREAM MUST BE REMOVED AT A FREQUENCY SUFFICIENT TO MINIMIZE OFF-SITE MPACTS (E.G., FUGITIVE SEDIMENT THAT HAS ESCAPED THE CONSTRUCTION SITE AND HAS COLLECTED IN A STREET MUST BE REMOVED SO THAT IT IS NOT SUBSEQUENTLY WASHED INTO STORM SEWERS AND STREAMS BY THE NEXT RAIN AND/OR SO THAT IT DOES NOT POSE A SAFETY HAZARD TO USERS OF PUBLIC STREETS). ARRANGEMENTS CONCERNING REMOVAL OF SEDIMENT ON ADJOINING PROPERTY MUST BE SETTLED WITH THE ADJOINING PROPERTY OWNER BEFORE REMOVAL OF SEDIMENT.
- WATER PUMPED FROM WORK AREAS AND EXCAVATION MUST BE HELD IN SETTLING BASINS OR TREATED BY FILTRATION OR CHEMICAL TREATMENT PRIOR TO ITS DISCHARGE INTO SURFACE WATERS. ALL PHYSICAL AND/OR CHEMICAL TREATMENT WILL BE APPLIED IN ACCORDANCE WITH MANUFACTURER'S GUIDELINES AND FULLY DESCRIBED IN THE EPSC PLANS. WATER MUST BE HELD IN SETTLING BASINS UNTIL AT LEAST AS CLEAR AS THE RECEIVING WATERS. SETTLING BASINS SHALL NOT BE LOCATED CLOSER THAN 20 FEET FROM THE TOP BANK OF A STREAM. SETTLING BASINS AND SEDIMENT TRAPS SHALL BE PROPERLY DESIGNED ACCORDING TO THE SIZE OF THE DRAINAGE AREAS OR VOLUME OF WATER TO BE TREATED. TREATED WATER MUST BE DISCHARGED THROUGH A PIPE OR WELL- VEGETATED OR LINED CHANNEL, SO THAT THE DISCHARGE DOES NOT CAUSE EROSION OR SEDIMENT TRANSPORT. DISCHARGES FROM BASINS AND IMPOUNDMENTS SHALL UTILIZE OUTLET STRUCTURES THAT ONLY WITHDRAW WATER FROM NEAR THE SURFACE OF THE BASIN OR IMPOUNDMENT. DISCHARGES MUST NOT CAUSE AN OBJECTIONABLE COLOR CONTRAST WITH THE RECEIVING STREAM.
- (10)CHECK DAMS SHALL BE USED WHERE RUNOFF IS CONCENTRATED. CLEAN ROCK, BRUSH, GABION, OR SANDBAG CHECK DAMS SHALL BE PROPERLY CONSTRUCTED TO REDUCE VELOCITY AND CONTROL EROSION.
- FOR AN OUTFALL IN A DRAINAGE AREA OF 10 ACRES OR MORE, A TEMPORARY (OR PERMANENT) SECIMENT BASIN OR EQUIVALENT CONTROL MEASURES THAT PROVIDES STORAGE FOR A CALCULATED VOLUME OF RUNOFF FROM A MINIMUM 2-YEAR/ 24-HOUR STORM EVENT, SHALL BE PROVIDED UNTIL FINAL STABILIZATION OF THE SITE. THE ENVIRONMENTAL AND ROADWAY DESIGN DIVISIONS MAY BE CONTACTED TO REVIEW AND CONCUR WITH ANY REVISION OF THE SWPPP BEFORE DISTURBANCE OF THE OUTFALL PROCEEDS.
- IF PERMANENT OR TEMPORARY VEGETATION IS TO BE USED AS AN EPSC MEASURE, THEN THE TIMING OF PLANTING OF VEGETATION SHALL BE SHOWN IN THE SWPPP. DELAYING PLANTING OF COVER VEGETATION UNTIL WINTER MONTHS OR DRY MONTHS SHOULD BE AVOIDED, IF POSSIBLE.
- OFFSITE VEHICLE TRACKING OF SEDIMENTS AND THE GENERATION OF DUST SHALL BE MINIMIZED. A STABILIZED CONSTRUCTION ACCESS (A POINT OF ENTRANCE/EXIT TO THE CONSTRUCTION PROJECT) SHALL BE PROVIDED, AS NEEDED, TO REDUCE THE TRACKING OF MUD AND DIRT ONTO PUBLIC ROADS BY CONSTRUCTION VEHICLES.
- TEMPORARY EPSC MEASURES MAY BE REMOVED AT THE BEGINNING OF THE WORKDAY, BUT MUST BE REPLACED AT THE END OF THE WORKDAY.

STREAM/WETLAND

- (15) SOIL MATERIALS MUST BE PREVENTED FROM ENTERING WATERS OF THE STATE/U.S. EPSC MEASURES TO PROTECT WATER QUALITY MUST BE MAINTAINED THROUGHOUT THE CONSTRUCTION PERIOD. APPROPRIATE EPSC MEASURES MUST BE INSTALLED ALONG THE BASE OF ALL FILLS AND CUTS, ON THE DOWNHILL SIDE OF STOCKPILED SOIL, AND ALONG STREAM BANKS IN CLEARED AREAS TO PREVENT SEDIMENT MIGRATION INTO STREAMS IN ACCORDANCE WITH TOOT STANDARDS. THEY MUST BE INSTALLED ON THE CONTOUR, ENTRENCHED AND STAKED, AND EXTEND THE WIDTH OF THE AREA TO BE CLEARED.
- NEW CHANNEL CONSTRUCTION SHALL BE COMPLETED IN THE DRY AND STABILIZED FOR AT LEAST 72 HOURS PRIOR TO DIVERTING WATER FROM THE EXISTING AND/OR TEMPORARY CHANNEL
- INSTREAM EPSC DEVICES REQUIRE THE ENVIRONMENTAL DIVISION'S PERMITS SECTION REVIEW AND MUST BE PROCESSED BY THE PERMITS SECTION TO OBTAIN TDEC, USACE, AND TVA PERMITS.
- THE OPERATION OF EQUIPMENT IN WATERS OF THE STATE/U.S., INCLUDING WETLANDS, SHALL BE ONLY AS SHOWN ON THE PROJECT PLANS AND/OR

AS SO SPECIFIED IN THE ARAP/401, SECTION 404 PERMIT(S) AND/OR TVA26A), IF APPLICABLE. ANY ADDITIONAL PERMITS REQUIRED BY THE CONTRACTOR'S METHOD OF OPERATION SHALL BE THE RESPONSIBILITY OF THE CONTRACTOR TO OBTAIN, AFTER RECEIVING THE APPROVAL OF TDOT ENVIRONMENTAL DIVISION.

THE WIDTH OF THE FILL ASSOCIATED WITH TEMPORARY CROSSINGS SHALL BE LIMITED TO THE MINIMUM NECESSARY FOR THE ACTUAL CROSSING.

CAMPBELL CO.

PROJECT NO.

BR-I-75-3(155)

07100-3125-94

TYPE

CONST.

YEAR

(CONST.

2D


- STREAM BEDS SHALL NOT BE USED AS TRANSPORTATION ROUTES FOR CONSTRUCTION EQUIPMENT. TEMPORARY CROSSINGS MUST BE LIMITED TO ONE POINT PER STREAM AND EPSC MEASURES MUST BE USED WHERE THE STREAM BANKS ARE DISTURBED. WHERE THE STREAMBED IS NOT COMPOSED OF BEDROCK, A PAD OF CLEAN ROCK MUST BE USED AT THE CROSSING POINT AND CULVERTED TO PREVENT THE IMPOUNDMENT OF WATER FLOW. CLEAN ROCK IS ROCK OF VARIOUS TYPE AND SIZE, DEPENDING UPON APPLICATION, WHICH CONTAINS NO FINES, SOILS, OR OTHER WASTES OR CONTAMINANTS. OTHER MATERIALS USED FOR ALL TEMPORARY FILLS MUST BE COMPLETELY REMOVED IN THEIR ENTIRETY AFTER THE WORK IS COMPLETED AND THE AFFECTED AREAS RETURNED TO THEIR PREEXISTING ELEVATION, ALL TEMPORARY CROSSINGS MUST BE CONSTRUCTED IN ACCORDANCE WITH STD. DWG. EC-STR-25 UNLESS SPECIFICALLY ADDRESSED IN THE EPSC PLANS. ALTERNATIVELY, PLACING A TEMPORARY BRIDGE (BAILEY BRIDGE OR EQUIVALENT, TIMBERS, ETC.) FROM TOP OF BANK TO TOP OF BANK OR THE APPROPRIATE USE OF BARGES AT THE CROSSING TO AVOID DISTURBANCE OF THE STREAMBED IS AN ACCEPTABLE OPTION.
- HEAVY EQUIPMENT WORKING IN WETI ANDS MUST BE PLACED ON MATS, OR OTHER MEASURES MUST BE TAKEN TO MINIMIZE SOIL DISTURBANCE UNLESS SPECIFICALLY ADDRESSED IN THE EPSC PLANS, ANY MATS AND OTHER MEASURES USED FOR HEAVY EQUIPMENT MUST BE REMOVED IN THEIRENTIRETY AFTER THE WORK IS COMPLETED.
- WETLANDS SHALL NOT BE USED AS EQUIPMENT STORAGE, STAGING, OR TRANSPORTATION AREAS, UNLESS PROVIDED FOR IN THE PLANS.

SPECIES

NO ACTIVITY MAY SUBSTANTIALLY DISRUPT THE MOVEMENT OF THOSE SPECIES OF AQUATIC LIFE INDIGENOUS TO THE WATER BODY, INCLUDING THOSE SPECIES THAT NORMALLY MIGRATE THROUGH THE AREA. THE SWPPP SHALL BE MODIFIED TO INCLUDE EPSC MEASURES TO PREVENT NEGATIVE IMPACTS TO LEGALLY PROTECTED STATE OR FEDERAL FAUNA OR FLORA OR AS INDICATED IN THE ECOLOGICAL STUDIES OR ON THE

INSPECTION, MAINTENANCE, REPAIR

- EPSC CONTROLS WILL BE MAINTAINED IN ACCORDANCE WITH TDOT STANDARD DRAWINGS AND GOOD ENGINEERING PRACTICES.
- INSPECTION, REPAIR, AND MAINTENANCE OF EPSC MEASURES/STRUCTURES IS TO BE PERFORMED ON A REGULAR BASIS. SEDIMENT SHALL BE REMOVED FROM SEDIMENT CONTROL STRUCTURES WHEN THE DESIGN CAPACITY HAS BEEN REDUCED BY FIFTY PERCENT (50%), DURING SEDIMENT REMOVAL, THE CONTRACTOR SHALL TAKE CARE TO ENSURE THAT STRUCTURAL COMPONENTS OF EPSC MEASURES ARE NOT DAMAGED AND THUS MADE INEFFECTIVE. IF DAMAGE DOES OCCUR, THE CONTRACTOR SHALL REPAIR THE STRUCTURES AT THE CONTRACTOR'S OWN EXPENSE.
- SEDIMENT REMOVED FROM SEDIMENT CONTROL STRUCTURES SHALL BE PLACED AND BE TREATED IN A MANNER SO THAT THE SEDIMENT IS CONTAINED WITHIN THE PROJECT LIMITS AND DOES NOT MIGRATE INTO WATERS OF THE STATE/U.S. COST FOR THIS TREATMENT IS TO BE INCLUDED IN PRICE BID FOR ITEM NO. 209-05 SEDIMENT REMOVAL, C.Y.
- (27) THE CONTRACTOR SHALL INSTALL A RAIN GAUGE EVERY LINEAR MILE AT ALL SITES WHERE CLEARING, GRUBBING, EXCAVATION, GRADING CUTTING OR FILLING IS BEING ACTIVELY PERFORMED, OR EXPOSED SOIL HAS NOT YET BEEN PERMANENTLY STABILIZED. IF THE PROJECT LENGTH IS LESS THAN ONE LINEAR MILE, ONE RAIN GAUGE SHALL BE INSTALLED AT THE CENTER OF THE PROJECT OR AS INDICATED BY THE TDOT EPSC INSPECTOR. THE CONTRACTOR SHALL ENSURE THAT EACH GAUGE IS MAINTAINED IN GOOD WORKING CONDITION TOOT AND/OR THE CONTRACTOR SHALL RECORD DAILY PRECIPITATION AND FORECASTED PERCENTAGE OF PRECIPITATION IN DETAILED RECORDS OF RAINFALL EVENTS INCLUDING DATES, AMOUNTS OF RAINFALL PER GAUGE, THE ESTIMATED DURATION (OR STARTING AND ENDING TIMES), AND FORECASTED PERCENTAGE OF PRECIPITATION FOR THE PROJECT. THIS INFORMATION SHALL BE PROVIDED TO THE ENGINEER ON A MONTHLY BASIS. THE COST FOR THE RAIN GAUGES IS TO BE INCLUDED IN THE UNIT BID PRICES FOR OTHER ITEMS. RAIN GAUGES SHALL BE AS SPECIFIED IN THE APPROVED TOOT RAINFALL MONITORING PLAN.



STATE OF TENNESSEE DEPARTMENT OF TRANSPORTATION

GENERAL NOTES (CONT.)

INSPECTION, MAINTENANCE, REPAIR (CONT.)

- (1) INSPECTION OF EPSC MEASURES SHALL BE DONE AT LEAST TWICE PER CALENDAR WEEK AT LEAST 72 HOURS APART. A CALENDAR WEEK IS DEFINED AS SUNDAY THROUGH SATURDAY. QUALITY ASSURANCE/QUALITY CONTROL SITE ASSESSMENT OF EPSC SHALL BE PERFORMED PER THE TDOT ENVIRONMENTAL DIVISION'S COMFREHENSIVE INSPECTION OFFICE GUIDELINES.
- (2) OUTFALL POINTS SHALL BE INSPECTED TO ASCERTAIN WHETHER EPSC MEASURES ARE EFFECTIVE IN PREVENTING SIGNIFICANT IMPACTS TO SURROUNDING WATERS. WHERE DISCHARGE LOCATIONS ARE INACCESSIBLE, NEARBY DOWNSTREAM LOCATIONS SHALL BE INSPECTED. LOCATIONS WHERE VEHICLES ENTER AND EXIT THE SITE SHALL BE INSPECTED FOR EVIDENCE OF OFF-SITE ROADWAY SEDIMENT TRACKING.
- (3) UPON CONCLUSION OF THE INSPECTIONS, EPSC MEASURES FOUND TO BE INEFFECTIVE SHALL BE REPAIRED, REPLACED, OR MODIFIED BEFORE THE NEXT RAIN EVENT, IF POSSIBLE, BUT IN NO CASE MORE THAN 24 HOURS AFTER THE INSPECTION OR WHEN THE CONDITION IS IDENTIFIED. IF THE REPAIR, REPLACEMENT OR MODIFICATION IS NOT PRACTICAL WITHIN THE TIMEFRAME, WRITTEN DOCUMENTATION MUST BE PROVIDED IN THE FIELD BOOK AND AN ESTIMATED REPAIR, REPLACEMENT OR MODIFICATION SCHEDULE SHALL BE DOCUMENTED WITHIN 24 HOURS AFTER IDENTIFICATION.
- (4) THE TDOT PROJECT SUPERVISOR (OR THEIR DESIGNEE) AND THE CONTRACTOR'S SITE SUPERINTENDENT ARE RESPONSIBLE FOR INSPECTIONS. MAINTENANCE AND REPAIR ACTIVITIES ARE THE RESPONSIBILITY OF THE CONTRACTOR. THE TDOT PROJECT SUPERVISOR OR THEIR DESIGNEE WILL COMPLETE THE INSPECTION REPORTS AND DISTRIBUTE COPIES PER THE CONTRACT.

MATERIALS

(5) WASTE AND BORROW AREAS SHALL BE LOCATED IN NON-WETLAND AREAS AND ABOVE THE 100-YEAR FEDERAL EMERGENCY MANAGEMENT AGENCY FLOODPLAIN. BORROW AND WASTE DISPOSAL AREAS SHALL NOT AFFECT ANY WATERS OF THE STATE/U.S. UNLESS THESE AREAS ARE SPECIFICALLY COVERED BY AN ARAP, 404, OR NPDES PERMIT, OBTAINED SOLELY BY THE CONTRACTOR.

SWPPP, PERMITS, PLANS, RECORDS

- (6) THE CONTRACTOR SHALL BE SOLELY RESPONSIBLE FOR AND OBTAIN ANY NECESSARY ENVIRONMENTAL PERMITS OR APPROVALS, NCLUDING BUT NOT LIMITED TO TDEC ARAP/401, USACE SECTION 404, TVA SECTION 26A, AND TDEC NPDES PERMITS, FROM FEDERAL, STATE AND/OR LOCAL AGENCIES REGARDING THE OPERATION OF ANY PROJECT-DEDICATED ASPHALT AND/OR CONCRETE PLANTS.
- (7) ANY DISAGREEMENT BETWEEN THE PROJECT PLANS, THE PROJECT AS CONSTRUCTED, AND THE PERMIT(S) ISSUED FOR THE PROJECT, SHALL BE BROUGHT TO THE ATTENTION OF THE TDOT PROJECT ENGINEER. THE ENVIRONMENTAL DIVISION. ROADWAY DESIGN DIVISION. AND HEADQUARTERS CONSTRUCTION OFFICE SHALL BE CONTACTED IN THESE INSTANCES AND DECIDE WHICH HAS PRECEDENCE AND WHETHER PERMIT OR PLANS REVISIONS ARE NEEDED. IN GENERAL, PERMIT CONDITIONS WILL PREVAIL.
- (8) THE FOLLOWING INFORMATION SHALL BE MAINTAINED ON CR NEAR THE SITE: DATES THAT MAJOR GRADING ACTIVITIES OCCUR, DATES WHERE CONSTRUCTION ACTIVITIES TEMPORARILY OR PERMANENTLY CEASE ON A PORTION OF THE SITE, DATES WHEN STABILIZATION MEASURES ARE INITIATED, EPSC INSPECTION RECORDS, QUALITY ASSURANCE SITE ASSESSMENT RECORDS, FRECIPITATION RECORDS, SWPPP, PROJECT ENVIRONMENTAL PERMITS, AND A COPY OF THE PROJECT EPSC INSPECTOR'S TDEC LEVEL 1 CERTIFICATION.
- (9) ALL WATER QUALITY AND STORM WATER PERMITS, INCLUDING A COPY OF THE NOC WITH NPDES PERMIT TRACKING NUMBER AND THE LOCATION OF THE SWPPP, SHALL BE FOSTED NEAR THE MAIN ENTRANCE OF THE CONSTRUCTION SITE ACCESSIBLE TO THE PUBLIC. THE NAME, COMPANY NAME, EMAIL ADDRESS, TELEPHONE NUMBER AND ADDRESS OF THE PROJECT SITE OWNER, DPERATOR, OR A LOCAL CONTACT PERSON WITH A BREIF DESCRIPTION OF THE PROJECT SHALL ALSO BE PCSTED. IF POSTING THIS INFORMATION NEAR A MAIN ENTRANCE IS INFEASIBLE. THE INFORMATION SHALL BE PLACED IN A PUBLICLY ACCESSIBLE LOCATION NEAR WHERE THE CONSTRUCTION IS ACTIVELY UNDERWAY AND MOVED AS NECESSARY. THIS LOCATION SHALL BE POSTED AT THE CONSTRUCTION SITE. ALL POSTINGS SHALL BE MAINTAINED IN LEGIBLE CONDITION.
- (10) IF A CHANGE IN PROJECT SCOPE OCCURS DURING CONSTRUCTION, INCLUDING VALUE ENGINEERING, THE ENVIRONMENTAL DIVISION SHALL BE

- CONTACTED TO DETERMINE WHETHER PERMIT REVISIONS OR MODIFICATIONS OF THE SWPPP ARE NEEDED. THE ROADWAY DESIGN DIVISION SHALL BE CONTACTED TO DETERMINE IF ANY PLAN REVISIONS ARE NEEDED.
- (11) THE SWPPP SHALL BE UPDATED BY CONSTRUCTION WHENEVER EPSC INSPECTIONS INDICATE, OR WHERE STATE OR FEDERAL OFFICIALS DETERMINE EPSC MEASURES ARE PROVING INEFFECTIVE IN ELIMINATING OR SIGNIFICANTLY MINIMIZING POLLUTANT SOURCES OR ARE OTHERWISE NOT ACHIEVING THE GENERAL OBJECTIVES OF CONTROLLING POLLUTANTS IN STORM WATER DISCHARGES ASSOCIATED WITH THE CONSTRUCTION ACTIVITY. THE ENVIRONMENTAL DIVISION SHALL BE CONTACTED WHEN MAJOR DESIGN REVISIONS ARE REQUESTED BY CONSTRUCTION. THE ENVIRONMENTAL DIVISION MAY BE CONTACTED FOR GUIDANCE ON SPECIFIC SWPPP NEEDS. A COPY OF ANY CORRESPONDENCE REGARDING THE EFFECTIVENESS OF THE SWPPP OR EPSC CONTROLS SHALL BE RETAINED IN THE SWPPP.
- (12) THE SWPPP SHALL BE UPDATED BY CONSTRUCTION WHENEVER A CHANGE IN CHEMICAL TREATMENT METHODS IS MADE INCLUDING USE OF A DIFFERENT CHEMICAL, DIFFERENT DOSAGE OR APPLICATION RATE, OR A DIFFERENT AREA OF APPLICATION.
- (13) IF A TMDL IS DEVELOPED FOR THE RECEIVING WATERS FOR A POLLUTANT OF CONCERN (SILTATION AND/OR HABITAT ALTERATION) THE SWPPP SHALL BE MODIFIED OR UPDATED.
- (14) PROJECT INSPECTORS AND SUPERVISORS (INCLUDING TDOT STAFF, CONSULTANTS AND CONTRACTOR STAFF) RESPONSIBLE FOR THE IMPLEMENTATION AND MAINTENANCE OF EPSC PLANS SHALL SUCCESSFULLY COMPLETE THE TDEC "LEVEL 1 FUNDAMENTALS OF EROSION PREVENTION AND SEDMENT CONTROL FOR CONSTRUCTION SITES" COURSE AND ANY REFRESHER COURSES AS REQUIRED TO MAINTAIN CERTIFICATION. A COPY OF CERTIFICATION RECORDS FOR THE COURSES 31 IALL DE KEFT ON SITE AND AVAILABLE UPON REQUEST.

LITTER, DEBRIS, WASTE, PETROLEUM

- 15) THE CONTRACTOR SHALL ESTABLISH AND MAINTAIN A PROACTIVE METHOD TO PREVENT LITTER, CONSTRUCTION DEBRIS, AND CONSTRUCTION WASTES FROM ENTERING WATERS OF THE STATE/U.S. THESE MATERIALS WILL BE PICKED UP AND REMOVED FROM STORMWATER EXPOSURE PRIOR TO ANTICIPATED STORM EVENTS. AFTER USE, MATERIALS USED FOR EPSC WILL BE REMOVED FROM THE SITE.
- (16) THE CONTRACTOR SHALL TAKE APPROPRIATE STEPS TO ENSURE THAT PETROLEUM PRODUCTS OR OTHER CHEMICAL PCLLUTANTS ARE PREVENTED FROM ENTERING WATERS OF THE STATE/U.S. ALL EQUIPMENT REFUELING, SERVICING, AND STAGING AREAS SHALL COMPLY WITH ALL LOCAL, STATE, AND FEDERAL LAWS, RULES, REGULATIONS, AND ORDINANCES, INCLUDING THOSE OF THE NATIONAL FIRE PROTECTION ASSOCIATION (NFPA). APPROPRIATE CONTAINMENT MEASURES FOR THESE AREAS SHALL BE USED. ALL SPILLS MUST BE REPORTED TO THE APPROPRIATE AGENCY, AND MEASURES SHALL BE TAKEN IMMEDIATELY TO PREVENT THE POLLUTION OF WATERS OF THE STATE/U.S., INCLUDING GROUNDWATER SHOULD A SPILL OCCUR.

SPECIAL NOTES

PAVEMENT MARKINGS

(1) TEMPORARY PAVEMENT LINE MARKINGS ON INTERMEDIATE LAYERS OF PAVEMENT 31 IALL BE REFLECTIVE TAPE OR REFLECTORIZED PAINT INSTALLED TO PERMANENT STANDARDS BEFORE OPENING TRAFFIC. SHORT, UNMARKED SECTIONS SHALL NOT BE ALLOWED. THESE MARKINGS WILL BE MEASURED AND PAID FOR UNDER ITEM NO. 716-05.20, PAINTED PAVEMENT MARKING (6" LINE), L.M.

EROSION PREVENTION AND SEDIMENT CONTROL NPDES

(1) REFER TO THE EROSION PREVENTION AND SEDIMENT CONTROL PLAN, SHEET 8, FOR NOTES REGARDING SEASONAL WORK LIMITATION OR LIMITATION ON THE TOTAL AREA OF EXPOSED SOIL.

ENVIRONMENTAL

ECOLOGY

(1) STAFF FROM THE TDOT ENVIRONMENTAL DIVISION OR A DESIGNEE WILL ADVISE THE CONTRACTOR DURING THE PRE-CONSTRUCTION MEETING CONCERNING WHEN ENVIRONMENTAL DIVISION PERSONNEL OR DESIGNATED CONSULTANT WILL NEED TO BE ON-SITE FOR WORK BEING DONE WHICH COULD AFFECT THE STREAM OR SPECIES.

(2)	STAFF FROM THE TDOT ENVIRONMENTAL DIVISION OR A DESIGNEE WILL ATTEND THE PRE-CONSTRUCTION MEETING FOR ALL PROJECTS WHICH HAVE THREATENED OR ENDANGERED SPECIES OR CRITICAL HABITAT PROXIMAL TO SCHEDULED BRIDGE WORK. THIS WILL PROVIDE THE OPPORTIJINITY TO ENSUIRE THAT PERSONNEI INCI LIDING THE CONTRACTOR'S PERSONNEL AND SUBCONTRACTORS ARE MADE AWARE
	OF THE NECESSARY PRECAUTIONS WHICH MUST BE FOLLOWED.

1176	ILAR	PROJECT NO.	NO.
CONST.	2015	BR-I -75-3(155)	2E

I-75 CAMPBELL CO. 07100-3125-94 (CONST.)


(3) ALL BRIDGE PROJECTS WITH THREATENED OR ENDANGERED SPECIES OR CRITICAL HABITAT IDENTIFIED MUST HAVE MEASURES IN PLACE TO CONTAIN CONCRETE DUST, CEMENT DUST AND ALL OTHER MATERIALS. THESE MATERIALS ARE NOT ALLOWED TO ENTER THE STREAM.

STREAM RELOCATION

 ONCE WATER IS DIVERTED INTO A NEWLY CONSTRUCTED AND STABILIZED RELOCATED STREAM / CHANNEL THE ECCLOGY SECTION MUST BE NOTIFIED. THE STREAM NAME, STREAM NUMBER, AND DATE THE WATER WAS DIVERTED INTO THE STREAM / CHANNEL IS TO BE SUPPLIED WITH THE NOTIFICATION.

SCOPE OF WORK

- (1) THIS PROJECT INCLUDES THE GRADING, DRAINAGE, MEDIAN BARRIER WALL, BASE, AND PAVEMENT FOR I-75 AND SR 63 TO LINES AND GRADES AS INDICATED ON THE TYPICAL CROSS-SECTIONS AND PLAN AND PROFILE SHEETS AS DIRECTED BY T.D.O.T. SUPERVISOR.
- 2) CONSTRUCITON OF ALL STORM SEWER, DITCHES, APPLICATION OF EROSION PREVENTION AND SEDIMENT CONTROL DEVICES, INSTALLATION OF TRAFFIC CONTROL DEVICES, PAVEMENT MARKINGS, SIGNING, SEEDING AND OTHER DESIGN FEATURES AS INDICATED ON THE PLANS OR AS DIRECTED BY THE T.D.O.T. SUPERVISOR.
- (3) CONSTRUCTION OF A MEDIAN CONCRETE BARRIER WALL AS DIRECTED ON THE PLANS OR AS DIRECTED BY THE T.D.O.T. SUPERVISOR.
- (4) THE COST OF GUARDRAIL REMOVAL WILL BE INCLUDED IN THE COST OF ITEM 705-02.02.



STATE OF TENNESSEE
DEPARTMENT OF TRANSPORTATION

GENERAL NOTES, SPECIAL NOTES, & SCOPE OF WORK

EROSION PREVENTION AND SEDIMENT CONTROL NOTES

STREAM/WETLAND

- 1) ANY WORK WITHIN THE STREAM CHANNEL AREA (E.G., FOR PIER FOOTING, RIP-RAP PLACEMENT, MULTI-BARREL CULVERT/BRIDGE CONSTRUCTION, ETC.) SHALL BE SEPARATED FROM FLOWING WATER OR EXPECTED FLOW PATH AND PERFORMED DURING LOW FLOW CONDITIONS. ALL ITEMS USED WITHIN THE STREAM CHANNEL AREA FOR DIVERSION OF FLOW (OR EXPECTED FLOW), UNLESS SPECIFIED IN THE PLANS, SHALL NOT BE PAID FOR DIRECTLY BUT \$HALL BE INCLUDED IN THE COST OF OTHER ITEMS. THIS NOTE EXCLUDES ANY ITEMS SPECIFIED IN THE PLANS FOR THE TEMPORARY DIVERSION CHANNELS, EC-STR-31 AND TEMPORARY DIVERSION CULVERTS, EC-STR-32 FOR SINGLE BARREL CULVERT CONSTRUCTION.
- A 30 FOOT NATURAL RIPARIAN BUFFER ZONE ADJACENT TO AND ON BOTH SIDES OF THE RECEIVING STREAM SHALL BE PRESERVED, TO THE MAXIMUM EXTENT PRACTICABLE, DURING CONSTRUCTION ACTIVITIES AT THE SITE. BUFFER ZONES ARE NOT SEDIMENT CONTROL MEASURES AND SHOULD NOT BE RELIED UPON AS PRIMARY SEDIMENT CONTROL MEASURES. THE RIPARIAN EUFFER ZONE SHALL BE ESTABLISHED BETWEEN THE TOP OF THE STREAM BANK AND THE DISTURBED CONSTRUCTION AREA. THE 30 FOOT CRITERION FOR THE WIDTH OF THE BUFFER ZONE CAN BE ESTABLISHED ON AN AVERAGE WIDTH BASIS AT A PROJECT, AS LONG AS THE WINIMUM WIDTH OF THE BUFFER ZONE IS MORE THAN 15 FEET AT ANY MEASURED LOCATION. EVERY ATTEMPT SHALL BE MADE FOR CONSTRUCTION ACTIVITIES NOT TO TAKE PLACE WITHIN THE BUFFERZONES BEST MANAGEMENT PRACTICES (3MPS) PROVIDING EQUIVALENT PROTECTION AS THE NATURAL RIPARIAN ZONE MAY BE USED. A JUSTIFICATION FOR USE AND DESIGN EQUIVALENCY SHALL BE DOCUMENTED WITHIN THE SWPPP. THE ENVIRONMENTAL AND ROADWAY DESIGN DIVISIONS SHALL REVIEW AND APPROVE THIS REVISION OF THE SWPPP BEFORE DISTURBANCE OF THE SITE PROCEEDS, UNLESS PREVIOUSLY EXEMPT IN THE NPDES CONSTRUCTION GENERAL PERMIT. WHERE ISSUED, ARAP/401 REQUIREMENTS WILL PREVAIL IF IN CONFLICT WITH THESE BUFFER ZONE REQUIREMENTS.

NPDES

- (3) NO WORK SHALL BE STARTED UNTIL THE CONTRACTOF'S PLAN FOR THE STAGING OF THEIR OPERATIONS, INCLUDING THE PLANFOR STAGING OF TEMPORARY AND PERMANENT EPSC MEASURES, HAS EEEN ACCEPTED BY THE ENGINEER. THE CONTRACTOR'S EPSC PLAN SHALL INCORPORATE AND SUPPLEMENT, AS ACCEPTABLE, THE BASIC EPSC DEVICES ON THE EPSC PLAN CONTAINED IN THE APPROVED SWPPP.
- (4) THE EPSC MEASURES AND/OR PLAN SHALL BE MODIFIED AS NECESSARY SO THAT THEY ARE EFFECTIVE AT ALL TIMES THROUGHOUT THE COURSE OF THE PROJECT.
- (5) THE ACCEPTED EPSC PLAN SHALL REQUIRE THAT EPSC MEASURES BE IN PLACE BEFORE CLEARING, GRUBBING, EXCAVATION, GRADING, CUTTING OR FILLING OCCURS, EXCEFT AS SUCH WORK MAY BE NECESSARY TO INSTALL EPSC MEASURES, INCLUDING WITHOUT LIMITATION AS FOLLOWS:
 - A. INITIAL CLEARING AND GRUBBING SHALL BE LIMITED TO THAT NECESSARY FOR THE INSTALLATION OF APPLICABLE EPSC MEASURES INACCORDANCE WITH THE ACCEPTED EPSC PLAN INCORPORATED INTO THE SWPPP.
 - B. NO OTHER CLEARING AND GRUBBING OPERATIONS SHALL BE STARTED BEFORE APPLICABLE EPSC MEASURES ARE IN PLACE IN ACCORDANCE WITH THE ACCEPTED EPSC PLAN NCORFORATED INTO THE SWPPP.
 - C. NO CULVERT OR BRICGE CONSTRUCTION SHALL BE STARTED BEFORE APPLICABLE EPSC MEASURES ARE IN PLACE IN ACCORDANCE WITH THE ACCEPTED EPSC PLAN NCORFORATED INTO THE SWPPP.
 - D. NO GRADING, EXCAVATION, CUTTING, FILLING, OR OTHER EARTHWORK SHALL BE STARTED BEFORE EPSC MEASURES ARE IN PLACE IN ACCORDANCE WITH THE ACCEPTED EFSC PLAN INCORPORATED INTO THE SWPPP.
- (6) PERMANENT EPSC MEASURES SHALL BE INITIATED WITHIN 14 CALENDAR DAYS AFTER FINAL GRADING OF ANY SEQUENCE OR PHASE. TEMPORARY OR PERMANENT STABILIZATION SHALL BE INITIATED WITHIN 14 CALENDAR DAYS AFTER FINAL GRADING OR WHEN CONSTRUCTION ACTIVITIES ON A PORTION OF THE SITE ARE TEMPORARILY CEASED AND EARTH DISTURBING ACTIVITIES WILL NOT RESUME UNTIL AFTER 14 CALENDAR DAYS. PERMANENT STABILIZATION WITH PERENNIAL VEGETATION OR OTHER PERMANENTLY STABLE NON-ERODING SURFACE SHALL REPLACE ANY TEMPORARY MEASURES AS SOON AS PRACTICABLE. UNPACKED

- GRAVEL CONTAINING FINES (SILT AND CLAY SIZED PARTICLES) OR CRUSHER-RUN WILL NOT BE CONSIDERED A NON-ERODIBLE SURFACE.
- (7) STEEP SLOPES (A NATURAL OR CREATED SLOPE OF 35% GRADE (2.8H:1V)
 OR GREATER REGARDLESS OF HEIGHT) SHALL BE TEMPORARILY
 STARII IZED NO LATER THAN 7 CALENDAR DAYS AFTER CONSTRUCTION
 ACTIVITY ON THE SLOPE HAS TEMPORARILY OR PERMANENTLY CEASED.
- (8) FOR STORMWATER DISCHARGES ASSOCIATED WITH CONSTRUCTION SUPPORT ACTIVITIES; TDOT PROJECTS ARE COVERED UNDER THE "WASTE AND BORROW" MANUAL PER THE SSWMP.
- (9) EXCEPT AS OTHERWISE SPECIFIED, THERE ARE NO KNOWN SPECIAL ENVIRONMENTAL FACTORS PRESENT ON THIS PROJECT THAT INDICATE A NEED FOR SEASONAL LIMITATIONS ON THE CLEARING, GRUBBING, EXCAYATION, GRADINO, GUTTING OR FILLING OPERATIONS OR ON THE TOTAL AREA OF EXPOSED SOIL.


UTILITY RELOCATION

- (10) RAIN WATER WHICH COLLECTS IN THE UTILITY TRENCH SHALL BE PUMPED INTO A DEWATERING STRUCTURE OR SEDIMENT FILTER BAG AND MAINTAINED.
- (11) SILT FENCE SHALL BE INSTALLED ON THE DOWNSTREAM SIDE OF STOCKPILED SOIL. TRENCHING ACROSS WET WEATHER CONVEYANCES SHALL BE DONE DURING NO FLOW CONDITIONS AND STABILIZED BYTHE END OF THE WORK DAY
- (12) UTILITY CROSSINGS FOR PERENNIAL STREAMS SHALL BE CONSTRUCTED IN ACCORDANCE WITH TDOT STANDARDS AND NO WORK SHALL BE CONDUCTED IN FLOWING WATERS. TENNESSEE DEPARTMENT OF ENVIRONMENT AND CONSERVATION (TDEC) REGULATIONS APPLY TO UTILITIES IN THIS PROJECT IN REGARD TO EROSION PREVENTION AND SEDIMENT CONTROL (EPSC). THE STATE CONTRACTOR SHALL COMPLY WITH ALL REQUIREMENTS OF THE STORM WATER POLLUTION PREVENTION PLANS (SWPPP).
- (13) IT IS THE RESPONSIBILITY OF THE STATE UTILITY CONTRACTOR INSTALLER TO PROTECT FROM EROSION EXPOSED EARTH RESULTING FROM THEIR OPERATIONS AND TO PROVIDE FOR CONTAINMENT OF SEDIMENT THAT MAY RESULT FROM THEIR WORK, PRIOR TO BEGINNING WORK, ADEQUATE MEASURES MUST BE IN PLACE TO TRAP ANY SECIMENT THAT MAY TRAVEL OFF-SITE IN THE EVENT OF RAIN. DURING THE PROGRESSION OF THEIR WORK, EXPOSED EARTH AREAS SHALL BE STABILIZED AS SOON AS POSSIBLE TO PREVENT EROSION. AT NO TIME SHALL EXPOSED EARTH RESULTING FROM THEIR OPERATIONS HAVE UNPROTECTED ACCESS TO FLOWING OFF-SITE AND ENTERING WATERS OF THE STATE/U.S.
- (14) FOR THE INSTALLATION OF BURIED UTILITIES (PIPES AND CABLES), TRENCHES SHALL BE BACKFILLED DAILY AS CONSTRUCTION PROCEEDS. BACKFILLED TRENCHES SHALL BE SEEDED AND MULCHED OR SODDED DAILY IF POSSIBLE, BUT NO LATER THAN SEVEN DAYS AFTER BEING BACKFILLED. ANY TEMPORARY SPOIL OF EXCAVATED EARTH SHALL BE LOCATED WITHIN TDOT EROSION PREVENTION AND SEDIMENT CONTROL (EPSC) MEASURES OR RECEIVE SEPARATE EPSC MEASURES. IF TRENCHES ARE NOT BACKFILLED OVERNIGHT, APPROPRIATE EPSC MEASURES WILL BE INSTALLED BY THE STATE UTILITY CONTRACTOR UNTIL SUCH TIME AS THE TRENCH IS BACKFILLED.
- (15) IN REGARD TO EROSION PREVENTION AND SEDIMENT CONTROL (EFSC), TENNESSEE DEPARTMENT OF ENVIRONMENT AND CONSERVATION (TDEC) REGULATIONS APPLY TO THE STATE UTILITY CONTRACTORS IN THIS PROJECT, THEREFORE, THE STATE CONTRACTOR SHALL COMPLY WITH ALL REQUIREMENTS OF THE STORM WATER POLLUTIONS PREVENTION PLANS (SWPPP). THE STATE CONTRACTOR IS RESPONSIBLE FOR EPSC MEASURES RELATED TO UTILITY CONSTRUCTION INCLUDED IN THE STATE CONTRACT WORK
- (16) TRENCHES FORMED FOR THE INSTALLATION OF BURIED UTILITIES WAY CAUSE STORM WATER RUNOFF TO CONCENTRATE AT THE TRENCHLINE. ADDITIONAL EROSION PREVENTION AND SEDIMENT CONTROL (EPSC) MEASURES MAY BE REQUIRED TO BE INSTALLED AS APPROVED BY THE TDOT PROJECT ENGINEER.
- (17) FOR THE INSTALLATION OF UNDERGROUND UTILITIES OUTSIDE OF THE TDOT RIGHT-OF-WAY. EROSION PREVENTION AND SEDIMENT CONTROL (EPSC) SHALL BE INSTALLED PRIOR TO CLEARING TRENCHING AND ASSOCIATED BLASTING) IN THOSE AREAS NECESSARY TO PREVENT SEDIMENT FROM LEAVING THE CONSTRUCTION AREA. THESE EPSC MEASURES SHALL REMAIN UNTIL THE BACKFILLED TRENCH IS STABILIZED WITH FINAL VEGETATIVE COVER.

TYPE	YEAR	PROJECT NO.	NO.
UTILITY	2014	BR-I -75-3(155)	8
CONST.	2015	BR-I -75-3(155)	8

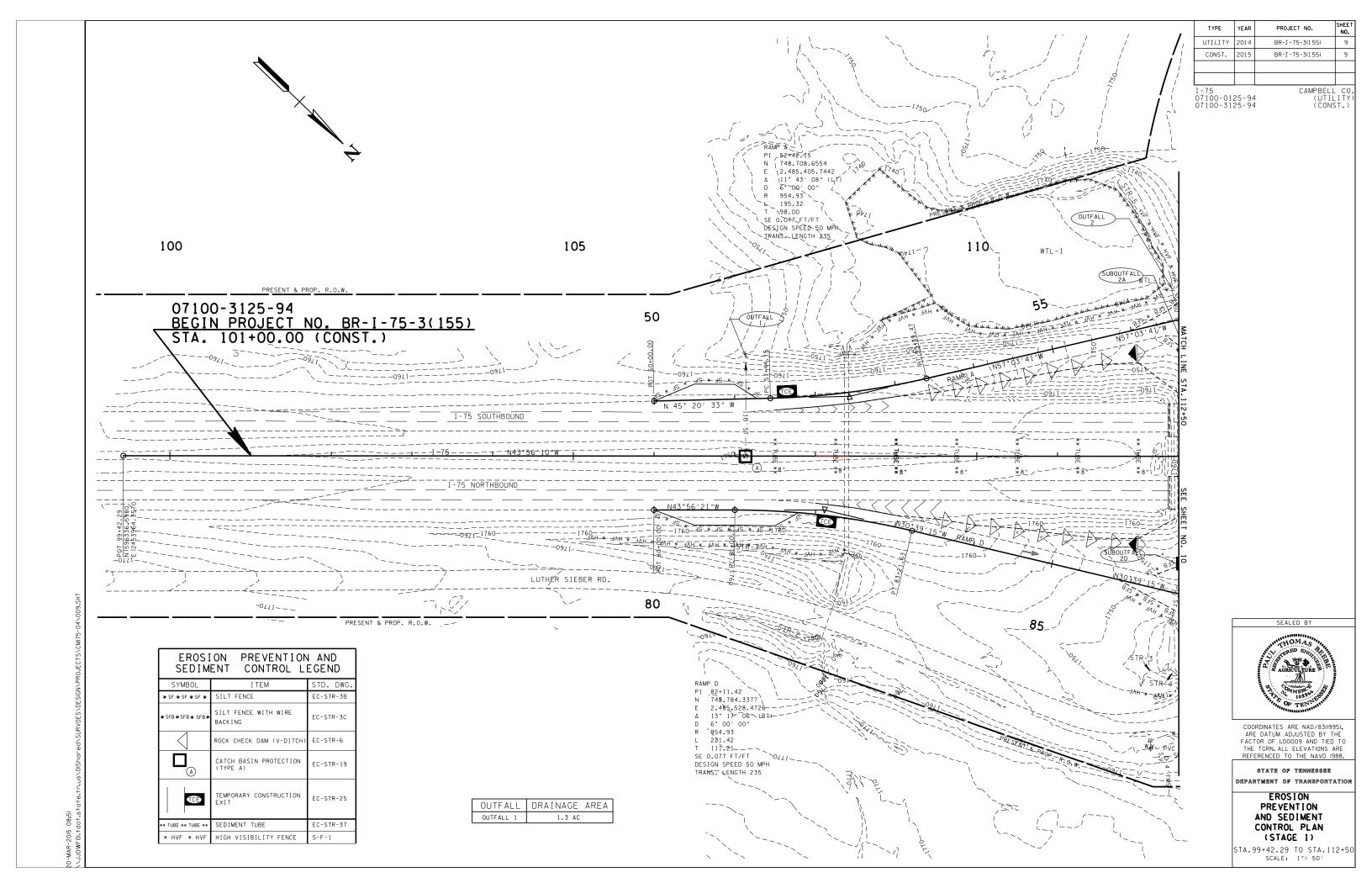
I-75 07100-0125-94 07100-3125-94 CAMPBELL CO. (UTILITY) (CONST.)

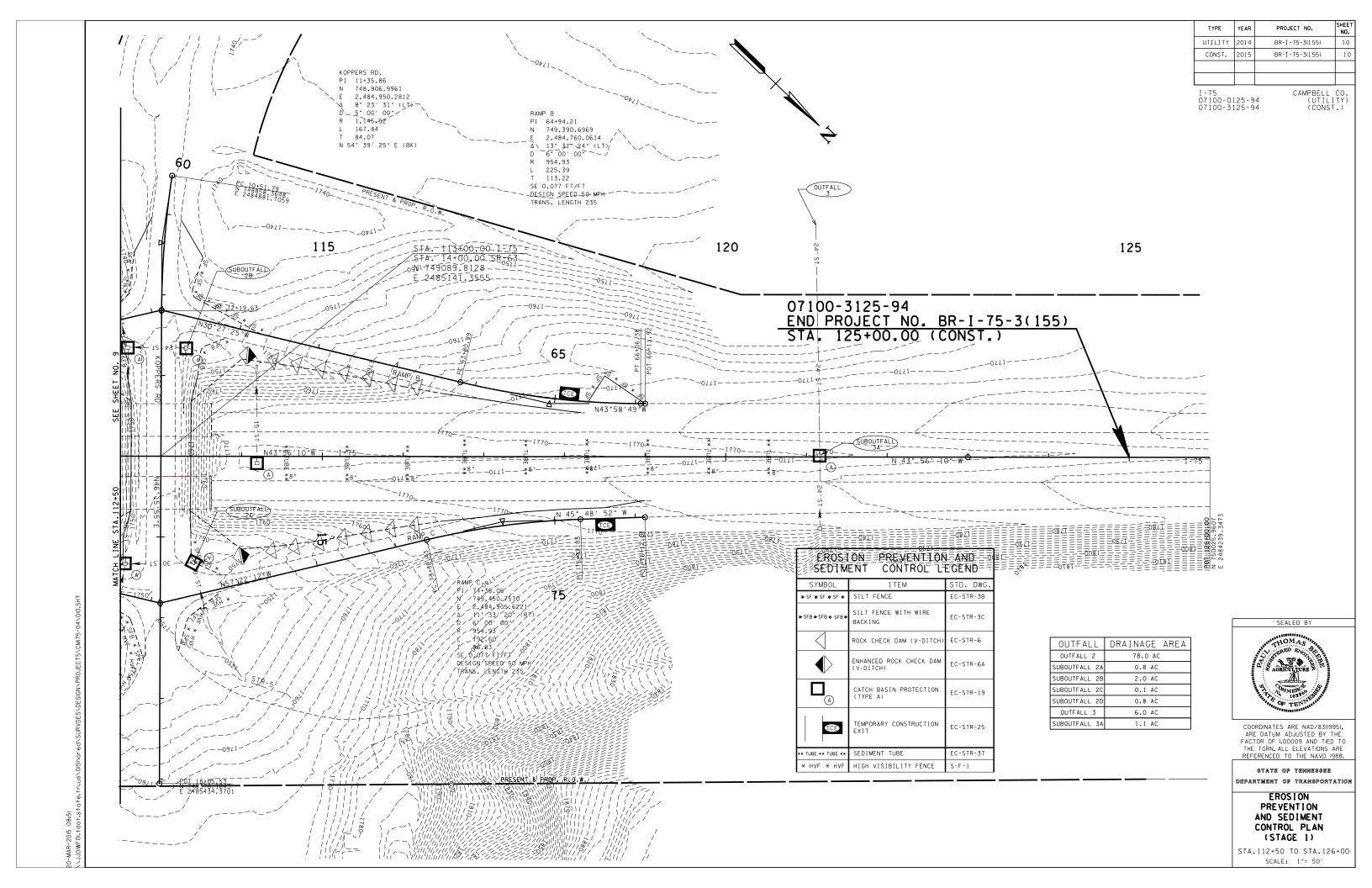
- 18) THE UTILITY CONTRACTOR SHALL RESTORE ALL AFFECTED WET WEATHER CONVEYANCES TO THE EXISTING TOPOGRAPHIC CONDITIONS (AS APPROVED BY THE TDOT PROJECT ENGINEER).
- (19) THE UTILITY CONTRACTOR WILL PROVIDE APPROPRIATE EROSION PREVENTION AND SCHIMENT CONTROL (EPSC) MEASURES TO REPLACE IN-PLACE EPSC MEASURES REMOVED TO FACILITATE THE INSTALLATION OF UTILITIES. REPLACEMENT OF EPSC MEASURES WILL BE COORDINATED WITH THE "DOT PROJECT ENGINEER BEFORE COMMENCING WORK."

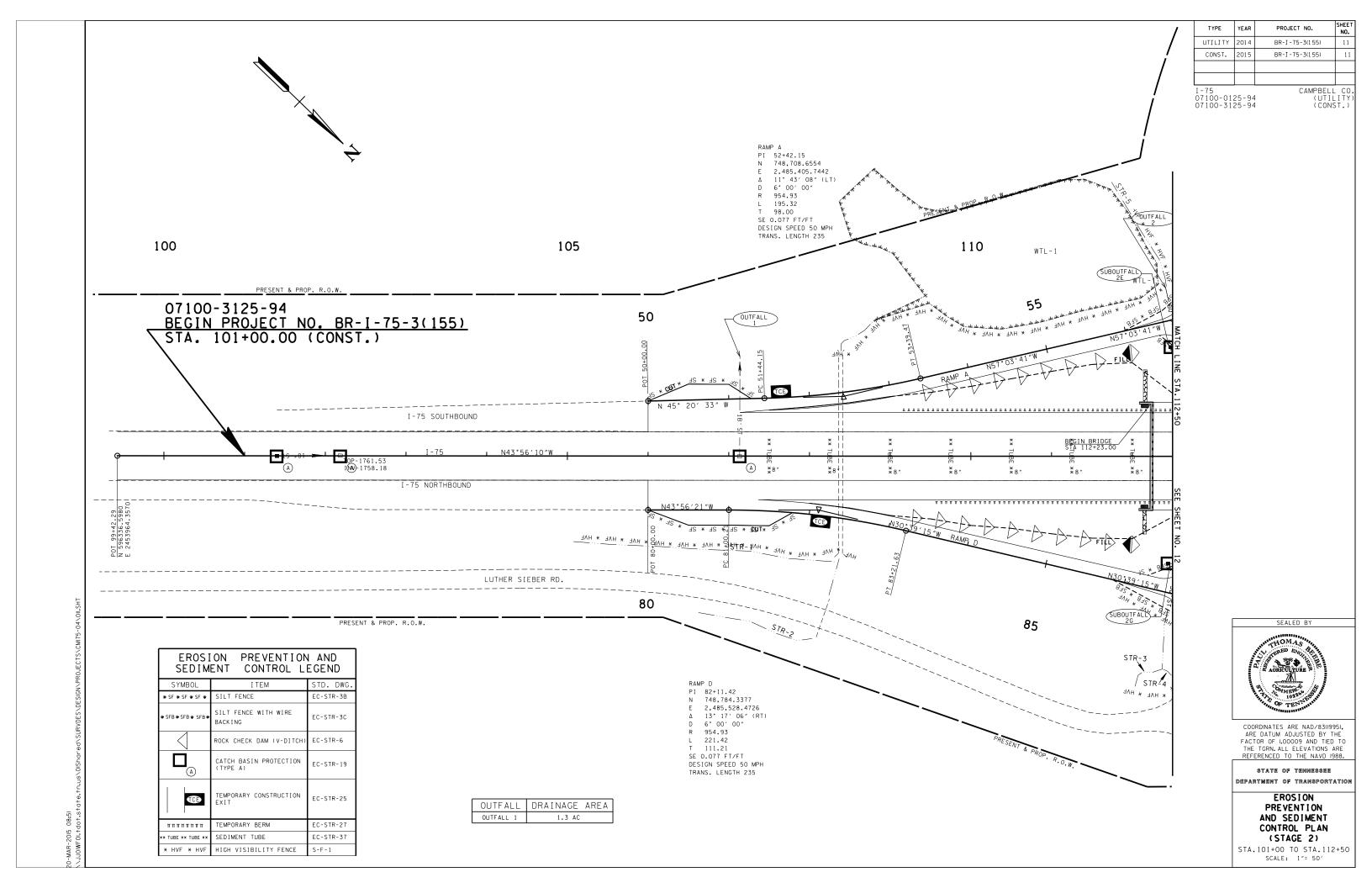


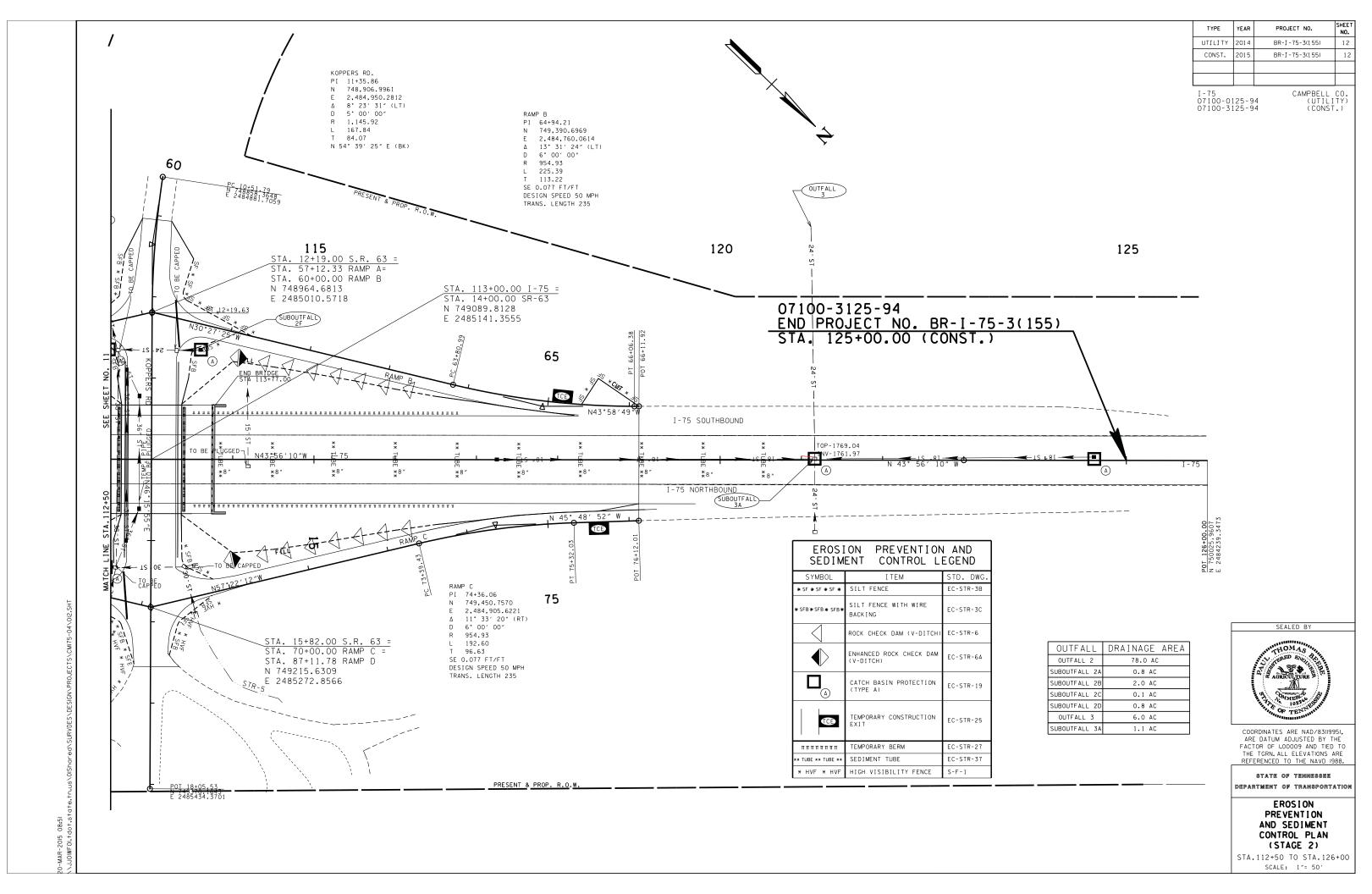
STATE OF TENNESSEE
DEPARTMENT OF TRANSPORTATION

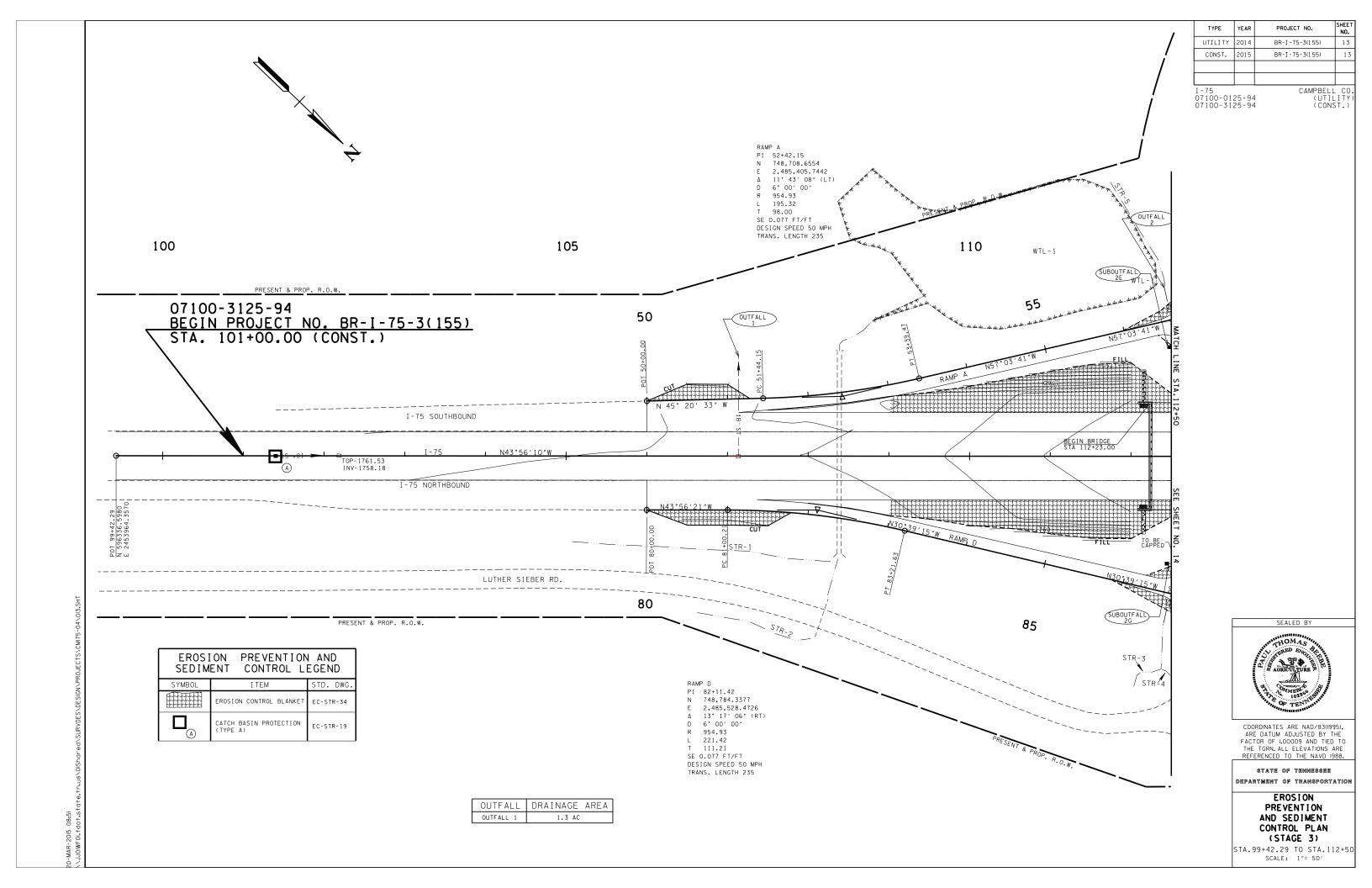
EROSION
PREVENTION
AND SEDIMENT
CONTROL NOTES

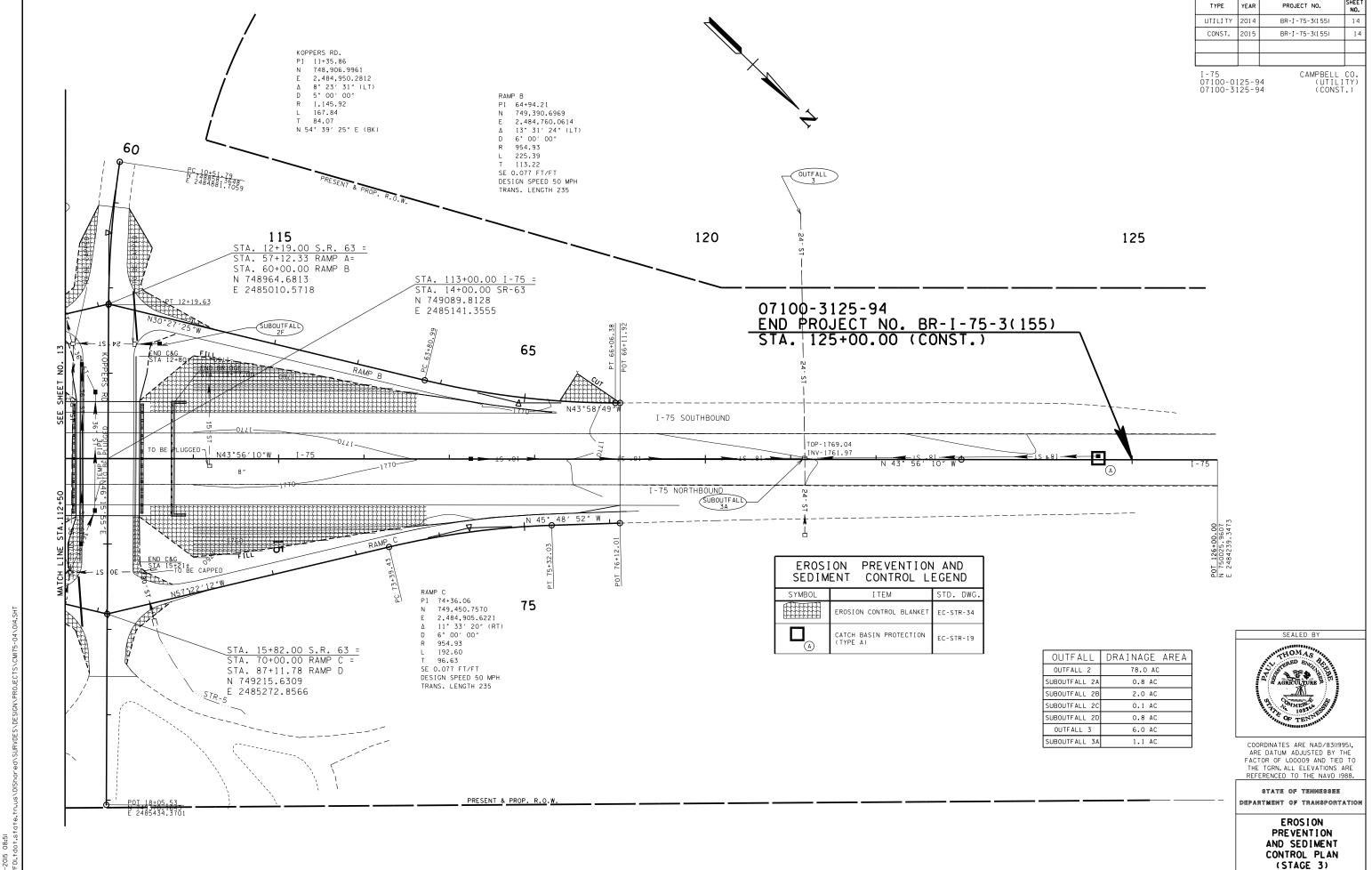












STA.112+50 TO STA.126+00 SCALE: 1"= 50'



Documentation and Permits Binder

Project Name: I-75: Bridge Over Koppers Road (NBL)

and SR-63 (SBL)

Project No.: 07100-1125-94

PIN: 115642.00

Campbell County, Tennessee



Prepared for:
Tennessee Department of Transportation – TDOT

Prepared by:



Consultant Reference No.: 12158.015

DOCUMENTS AND PERMITS BINDER

CHECKLIST

PRC	DJECT N	AME: I-75: Bridge over Koppers Road (NBL) And SR-63 (SBL)
PRC		• • •
1.	⊠ IND	EX OF REVISIONS
2.	⊠ RAII	NFALL RECORD SHEETS
3.	⊠ EPS	C INSPECTION REPORTS
4.	⊠ NOI	AND □ NOC
5.	⊠ BLA	NK NOT
6.	⊠ CON	ISTRUCTION GENERAL PERMIT (CGP)
7.	7.1 \(\text{PE} \) 7.2 PE a. b. c.	DNMENTAL PERMITS PERMIT APPLICATION LETTER RMITS TDEC ARAP CORPS OF ENGINEERS (COE) TVA 26A OTHER
8.	⊠ ECO	LOGY REPORT
9.	TRAINI	NG CERTIFICATIONS
	c.	TDEC LEVEL I ☐ EPSC INSPECTOR ☐ TDOT PROJECT SUPERVISOR ☐ TDOT PROJECT SUPERVISOR MANAGER ☐ CONTRACTOR PROJECT SUPERVISOR
	e.	TDEC LEVEL II ☐ TDOT PROJECT SUPERVISOR MANAGER
10.	TMDL I	NFORMATION REQUIRED
	a.	□Yes
	b.	⊠ No



	Index of SWPPP Revisions							
			Revision on		Signature of TDOT Project			
Revision #	Date	Revision Description	EC Sheet #	Signature of Contractor	Signature of TDOT Project Supervisor			

State/US Route or Road Name:	



TDOT	Construction No.	
111111	CONSTRUCTION NO.	

TDOT	Contract No.:	
1001	CONTRACT NO	

TDOT EPSC Inspection Monthly Rainfall Data Log – ____

Date	Day of Week ¹	Predicted Precipitation (%) ²	Rainfall Gauge 1 (in)	Rainfall Gauge 2 (in)	Rainfall Gauge 3 (in)	Rainfall Gauge 4 (in)	Rainfall Gauge 5 (in)	Rainfall Gauge 6 (in)	Duration (hr)

Day of Week= Su,M,Tu,W,Th,F,Sa
 Predicted Precipitation Source:
 Southern Regional Climate Center (SRCC); R = Gauge Removed



NOAA Atlas 14, Volume 2, Version 3 Location name: Pioneer, Tennessee, US* Latitude: 36.3783°, Longitude: -84.2457° Elevation: 1747 ft*

* source: Google Maps



POINT PRECIPITATION FREQUENCY ESTIMATES

G.M. Bonnin, D. Martin, B. Lin, T. Parzybok, M.Yekta, and D. Riley NOAA, National Weather Service, Silver Spring, Maryland

PF tabular | PF graphical | Maps & aerials

PF tabular

1 1 500 5151										
PDS-based point precipitation frequency estimates with 90% confidence intervals (in inches) ¹										
Duration	Average recurrence interval (years)									
	1	2	5	10	25	50	100	200	500	1000
5-min	0.343 (0.313-0.378)	0.407 (0.372-0.449)	0.479 (0.438-0.528)	0.540 (0.491-0.593)	0.625 (0.565-0.686)	0.694 (0.623-0.760)	0.767 (0.683-0.838)	0.844 (0.743-0.922)	0.950 (0.825-1.04)	1.04 (0.892-1.14)
10-min	0.547 (0.500-0.604)	0.650 (0.595-0.717)	0.767 (0.702-0.845)	0.864 (0.785-0.949)	0.996 (0.900-1.09)	1.11 (0.993-1.21)	1.22 (1.09-1.33)	1.34 (1.18-1.46)	1.50 (1.30-1.64)	1.64 (1.41-1.79)
15-min	0.684 (0.625-0.755)	0.818 (0.748-0.902)	0.971 (0.888-1.07)	1.09 (0.993-1.20)	1.26 (1.14-1.39)	1.40 (1.26-1.53)	1.54 (1.37-1.68)	1.69 (1.49-1.84)	1.89 (1.64-2.07)	2.06 (1.76-2.25)
30-min	0.938 (0.857-1.03)	1.13 (1.03-1.25)	1.38 (1.26-1.52)	1.58 (1.44-1.74)	1.87 (1.69-2.05)	2.11 (1.89-2.31)	2.36 (2.10-2.58)	2.63 (2.31-2.87)	3.01 (2.61-3.29)	3.33 (2.86-3.65)
60-min	1.17 (1.07-1.29)	1.42 (1.30-1.56)	1.77 (1.62-1.95)	2.06 (1.87-2.27)	2.49 (2.25-2.73)	2.86 (2.56-3.13)	3.25 (2.90-3.55)	3.68 (3.25-4.03)	4.32 (3.75-4.72)	4.86 (4.17-5.32)
2-hr	1.38 (1.26-1.51)	1.66 (1.52-1.83)	2.07 (1.89-2.27)	2.42 (2.21-2.65)	2.93 (2.65-3.21)	3.37 (3.02-3.69)	3.85 (3.43-4.20)	4.38 (3.86-4.78)	5.18 (4.49-5.65)	5.86 (5.02-6.40)
3-hr	1.50 (1.38-1.65)	1.80 (1.66-1.98)	2.23 (2.05-2.45)	2.60 (2.38-2.85)	3.14 (2.85-3.42)	3.60 (3.24-3.92)	4.09 (3.66-4.46)	4.64 (4.11-5.06)	5.45 (4.75-5.95)	6.14 (5.28-6.71)
6-hr	1.87 (1.74-2.04)	2.24 (2.08-2.44)	2.74 (2.53-2.99)	3.17 (2.92-3.44)	3.79 (3.47-4.11)	4.31 (3.92-4.68)	4.88 (4.40-5.29)	5.49 (4.91-5.96)	6.39 (5.63-6.95)	7.16 (6.23-7.81)
12-hr	2.34 (2.18-2.54)	2.80 (2.60-3.04)	3.41 (3.17-3.70)	3.92 (3.63-4.25)	4.66 (4.29-5.04)	5.28 (4.82-5.71)	5.93 (5.38-6.42)	6.64 (5.98-7.20)	7.68 (6.83-8.35)	8.56 (7.51-9.33)
24-hr	2.84 (2.64-3.08)	3.39 (3.15-3.67)	4.14 (3.84-4.49)	4.75 (4.39-5.15)	5.63 (5.17-6.10)	6.34 (5.79-6.90)	7.11 (6.42-7.76)	7.91 (7.08-8.69)	9.07 (7.99-10.0)	10.0 (8.70-11.2)
2-day	3.48 (3.23-3.76)	4.15 (3.86-4.49)	5.08 (4.71-5.50)	5.83 (5.38-6.30)	6.87 (6.31-7.44)	7.72 (7.05-8.39)	8.61 (7.80-9.39)	9.55 (8.58-10.5)	10.9 (9.64-12.0)	11.9 (10.5-13.3)
3-day	3.72 (3.47-4.00)	4.45 (4.15-4.79)	5.42 (5.04-5.83)	6.19 (5.75-6.67)	7.26 (6.69-7.83)	8.12 (7.44-8.78)	9.01 (8.20-9.78)	9.93 (8.97-10.8)	11.2 (10.0-12.4)	12.3 (10.8-13.6)
4-day	3.97 (3.71-4.25)	4.74 (4.44-5.08)	5.76 (5.38-6.17)	6.56 (6.11-7.04)	7.65 (7.08-8.22)	8.52 (7.84-9.17)	9.40 (8.59-10.2)	10.3 (9.36-11.2)	11.6 (10.4-12.7)	12.6 (11.1-13.9)
7-day	4.84 (4.55-5.16)	5.78 (5.43-6.16)	6.97 (6.54-7.43)	7.90 (7.40-8.41)	9.13 (8.52-9.74)	10.1 (9.38-10.8)	11.1 (10.2-11.9)	12.1 (11.1-13.0)	13.4 (12.2-14.6)	14.5 (13.0-15.9)
10-day	5.50 (5.19-5.85)	6.54 (6.17-6.95)	7.81 (7.37-8.30)	8.81 (8.29-9.36)	10.1 (9.50-10.8)	11.2 (10.4-11.9)	12.2 (11.3-13.1)	13.3 (12.2-14.3)	14.7 (13.4-15.9)	15.8 (14.3-17.2)
20-day	7.65 (7.26-8.07)	9.05 (8.58-9.54)	10.6 (10.0-11.1)	11.7 (11.1-12.3)	13.1 (12.4-13.9)	14.2 (13.4-15.0)	15.2 (14.3-16.1)	16.2 (15.1-17.2)	17.4 (16.2-18.6)	18.3 (16.9-19.6)
30-day	9.45 (8.98-9.95)	11.1 (10.6-11.7)	12.8 (12.1-13.4)	14.0 (13.3-14.7)	15.5 (14.7-16.3)	16.6 (15.7-17.5)	17.7 (16.6-18.7)	18.6 (17.5-19.7)	19.8 (18.5-21.1)	20.7 (19.2-22.1)
45-day	11.9 (11.3-12.5)	13.9 (13.2-14.6)	15.8 (15.0-16.6)	17.2 (16.4-18.1)	18.9 (18.0-20.0)	20.2 (19.1-21.3)	21.3 (20.1-22.5)	22.4 (21.1-23.7)	23.7 (22.2-25.2)	24.6 (23.0-26.3)
60-day	14.3 (13.6-15.0)	16.7 (15.9-17.6)	19.0 (18.1-19.9)	20.6 (19.6-21.6)	22.5 (21.4-23.7)	23.9 (22.7-25.2)	25.2 (23.8-26.5)	26.3 (24.8-27.8)	27.7 (26.0-29.4)	28.6 (26.8-30.5)

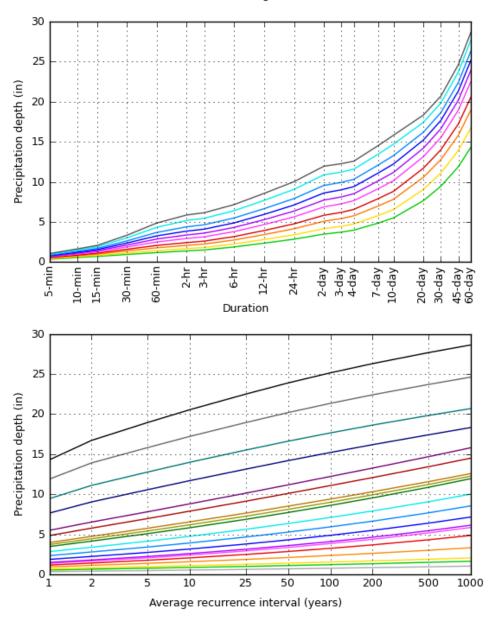
¹ Precipitation frequency (PF) estimates in this table are based on frequency analysis of partial duration series (PDS).

Numbers in parenthesis are PF estimates at lower and upper bounds of the 90% confidence interval. The probability that precipitation frequency estimates (for a given duration and average recurrence interval) will be greater than the upper bound (or less than the lower bound) is 5%. Estimates at upper bounds are not checked against probable maximum precipitation (PMP) estimates and may be higher than currently valid PMP values. Please refer to NOAA Atlas 14 document for more information.

Back to Top


PF graphical

PDS-based depth-duration-frequency (DDF) curves Latitude: 36.3783°, Longitude: -84.2457°



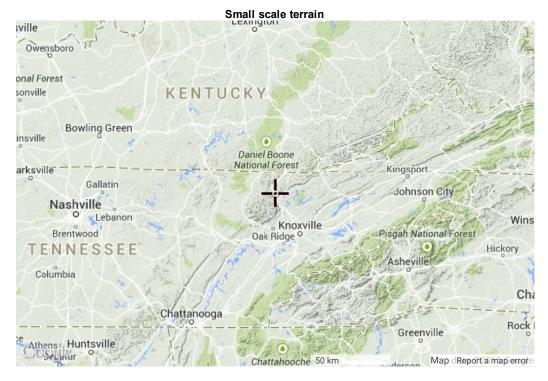
NOAA Atlas 14, Volume 2, Version 3

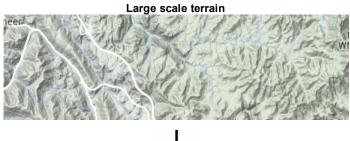
Created (GMT): Tue Mar 24 19:24:16 2015



Back to Top

Maps & aerials











Back to Top

US Department of Commerce
National Oceanic and Atmospheric Administration
National Weather Service
Office of Hydrologic Development
1325 East West Highway
Silver Spring, MD 20910
Questions?: HDSC.Questions@noaa.gov

<u>Disclaimer</u>



CONSTRUCTION DIVISION EPSC DELEGATION OF AUTHORITY

In accordance with Section 7.7.3 (Duly Authorized Representation	tive) of the Tennessee General NPDES Permit for
Discharges of Stormwater Associated with Construction Activities	es, I
(print name of TDOT project supervisor), delegate the report	ting responsibility of coordination with the erosion
prevention and sediment control (EPSC) inspection services cor	nsultant for TDOT contract #
to:	
Name:	(print name of TDOT delegate)
Title:	
Address:	
Phone No.:	
Email Address:	
I am providing delegation of authority as stated above and confin	rm that the TDOT delegate stated above has direct
knowledge of the subject project and the ability to discuss the re	ports and recommendations from the EPSC
inspection services consultant on the subject project directly to t	he contractor.
(signature of T	DOT Project Supervisor)
(signature of T	DOT delegate)
(date)	

The EPSC Delegation of Authority shall be submitted to the local TDEC WPC Environmental Field Office (EFO) address (see table below) for record keeping. A copy shall be placed within the on-site SWPPP Documentation and Permits Binder.

EFO	Street Address	Zip Code	EFO	Street Address	Zip Code
Memphis	8383 Wolf Lake Drive, Bartlett	38133	Cookeville	1221 South Willow Ave.	38506
Jackson	1625 Hollywood Drive	38305	Chattanooga	540 McCallie Avenue STE 550	37402
Nashville	711 R S Gass Boulevard	37243	Knoxville	3711 Middlebrook Pike	37921
Columbia	1421 Hampshire Pike	38401	Johnson City	2305 Silverdale Road	37601



TENNESSEE DEPARTMENT OF TRANSPORTATION EROSION PREVENTION & SEDIMENT CONTROL (EPSC) INSPECTION REPORT

EPSC Inspection Schedule (circle one): 1st Weekly or 2nd Weekly

Date of Inspection:

Site or Project Name (State Rout	Site or Project Name (State Route (SR) / US Route or Road Name and Description):	and Description):	Are corrective (Yes /No):	actions requ	Are corrective actions required by this inspection report (Yes /No):	lion report	Current approximate disturbed acreage:	kimate age:
County(ies):	TDOT PIN:	NPDES Tracking Number: TNR	Number of New Corrective Actions/Deficiencies:	cies:	Number of Recurring Corrective Actions/Deficiencies:	Number of New Sediment Releases:	Number of Un-Corrected Sediment Releases:	Sediment
TDOT Project No.:	TDOT Contract No.: Co	Contractor:						
Please check the box if the following items are on-site:	owing items are on-site:			-				
☐ Notice of Coverage (NOC)	Stormwater Pollution Prevention Plan	(SWPPP)	☐ Twice Weekly Inspection Documentation	spection Do		Site Contact Information		☐ Rain Gauge(s)
☐ Off-site Reference Rain Gauge Location:	e Location:		Has daily rain	fall been ch	ecked/documented	Has daily rainfall been checked/documented on the TDOT Monthly Rainfall Log? □Yes [y Rainfall Log?]Yes ∏No
Best Management Practices (BMPs)	Best Management Practices (BMPs) Are the Frosion Prevention and Sediment Controls (FPSCs) functioning correctly: If "No " see attached page(s) for description	ees "ON" H "No " see) abad badaata	s) for descri		TDOT/Contractor Agrees with EPSC Inspect NO or YES. If No. Explain and initial comment:	Agrees with EPSC Inspection Report: Explain and initial comment:	on Report:
1. Are all applicable (EPSCs) ins	Are all applicable (EPSCs) installed and maintained per the SWPPP?) ioi decori	9	-		
	Are EPSC's functioning correctly at all disturbed areas/material storage areas per section 4.1.5 of the CGP?	ge areas per section 4.1.5 of the CG	3P?	Yes	°N 			
Are EPSC's functioning corre-	Are EPSC's functioning correctly at outfall/discharge points such that there is no objectionable color contrast in the receiving stream, and no other water quality impacts per section 5.3.2 of the CGP?	there is no objectionable color control of the CGP?	rast in the	□Yes	°N 🗆			
4. Are EPSC's functioning corre	Are EPSC's functioning correctly at ingress/egress points such that there is no evidence of track out?	nere is no evidence of track out?		□Yes	°N□			
If construction activity at any I 5. days per section 3.5.3.2 of the states(s)	If construction activity at any location on-site has temporarily/permanently ceased, was the area stabilized within 14 days per section 3.5.3.2 of the CGP? If, "No," refer to the attached page(s) for each location and measures taken to stabilize the area(s)	ently ceased, was the area stabilizer age(s) for each location and measur	d within 14 res taken to	□Yes	°N			
Have pollution prevention me pollutants from equipment and CGP? If "No," refer to the atta	Have pollution prevention measures been installed, implemented, and maintained to minimize the discharge of pollutants from equipment and vehicle washing, wheel and wash water and other wash waters per section 4.1.5 of the CGP? If "No," refer to the attached page(s) for measures to be implemented to address deficiencies.	d maintained to minimize the discha er and other wash waters per sectio mented to address deficiencies.	irge of in 4.1.5 of the	□Yes	°Z □			
If applicable, have discharges 7. Section 4.1.4 of the CGP? If address deficiencies.	If applicable, have discharges from dewatering activities been managed by appropriate controls per Section 4.1.4 of the CGP? If "No," refer to the attached page(s) for measures to be implemented to address deficiencies.	jed by appropriate controls per neasures to be implemented to	N/A	□Yes	o _N			
If a concrete washout facility i "No," refer to the attached pag	If a concrete washout facility is located on site, is it clearly identified on the project and main "No," refer to the attached page(s) for measures to be implemented to address deficiencies.	on the project and maintained? If address deficiencies.	N/A	∏Yes	oN 🗆	(Additional pages may be attached, if needed)	oe attached, if nec	eded)
Certification and Signature (mu	Certification and Signature (must be signed by the certified inspector and the	tor and the permittees per Sections 3.5.8.2 (g) and 7.7.2 of the CGP	ions 3.5.8.2 (g) a	ind 7.7.2 of				,
This document was prepared in accordance with a system designated and availated personnel properly gathered and availated	This document was prepared in accordance with a system designed to assure that qualified personnel properly dethered and evaluated		and Company (print or type): Signature:	 O		Date:
information presented. Based on projective the person(s) who manage the system, or those persons directly responsible for galt the information, I certify that inspections of storm water discharge	information presented. Based on my inquiry of the person(s) who manage the system, or those persons directly responsible for gathering the information, I certify that inspections of storm water discharge points	. ON EDSC Certification No						
(outfalls) and of erosion and sediment controls have been performed and recorded. I certify that erosion and sediment controls in the	and sediment controls in the	Contractor (Secondary Permittee) Name and Title (print or type):	nittee) Name and	Title (print o	or Signature:	ä		Date:
designed in working order as recorded in the table above. I certify, under benalty of law that this document and all attachments	in were instanted as planned and ded in the table above. his document and all attachments							
were prepared by me, or under my direction or supervision. The submitted information is to the best of my knowledge and belief, true, accurate, and complete. I am aware there are significant penalties for submitting felosi information including the possibility of fine and	direction or supervision. The of my knowledge and belief, true, e there are significant penalties for any the possibility of fine and	TDOT Project Supervisor or Designee (Primary Permittee) Name and Title (print or type):	Designee (Prima):	ary Permitte	s) Signature:	ö		Date:
imprisonment. As specified in Tennessee Code annotated section 39-16-702(a) (4), this declaration is made under penalty of perjury.	ng the possibility of file and ressee Code annotated section 39- ade under penalty of perjury.							
TDOT EPSC Inspection Form (Rev. 08-13)	. 08-13)						Ŗ	Page 1 of

, OF T	ENVENT.
30	
	W.S.

Date of Inspection:
TDOT Contract No.:
TDOT Project No.:
State/US Route or Road Name:

Corrective Action(s) or Comment(s)					
Objectionable Color Contrast Discharge to Receiving Stream or Other Water Quality Impacts? Y, N, N/A					
Condition Codes *					
Existing EPSC Control Measures Codes *					
Date of Stabilization and Code T=Temporary P=Permanent					
Date Last Disturbed					
LT, RT, CL					
Approx. Station No. From/To					
Rain Gauge No.					
Outfall Name or Station No.					

EROSION PREVENTION AND SEDIMENT CONTROL MEASURE CODES

Temporary Seeding with Mulch Temporary Mulching Erosion Control Blanket **Temporary Silt Fence**

- Temporary Diversion Berm or Ditch
 - Temporary Slope Drain
 - Rock Check Dams **Brush Barrier**
- Sediment Removal
- Rock Filter Ring / Rock Ring
 - Sand Bags ω.
- Sediment Trap / Basin
- Temporary Sediment Filter Bag / Dewatering 0.
 - 11. Polyethylene Sheeting
 - 12. Machined Rip Rap13. Geotextile
- 14. Permanent Seeding with Mulch or Sod

- 29. Excess Dirt Removed from Rdwy. Daily
 30. Haul Roads Dampened for Dust Control
 31. Ditch Liner
 32. Rock Silt Screen
 33. Temporary Silt Fence with Backing
 34. Enhanced Silt Fence
 35. Sediment Tube
 36. Sediment Dam
 37. Concrete Washout, other pollution issues
 38. Berm (soil, riprap, rock)
 39. Gabion
 40. Sheet Piling
 41.

- Concrete Washout, other pollution issues

Curb, Gutter, or Storm Sewer Protection Temporary Construction Exit / Entrance

18. 20. 22. 22. 23. 25. 26.

Riprap Energy / Velocity Dissipater

Catch Basin / Storm Inlet Protection

Riprap Outlet Structure Flexible Channel Liner

Preserve Natural Resource / Buffer Zone

Temporary Stream Diversion Temporary Stream Crossing Turbidity Barrier / Silt Boom

Mineral Aggregate Base on Subgrade

CONDITION CODES

- Active (Under Construction)
- Cleaning Needed-Maintenance Future Maintenance ΕM
 - Final Stabilized
- Increase Measures
- Repair and/or Replace-Maintenance Repeat Occurrence 80 ~
 - SR Sediment Release
- Upgrade Needed (Failure Noted) W Too Wet to Work Conditions Stable (No Action Needed)
 - Other (#2): _Other (#3): _ Other (#1):

CIRCULAR LETTER

SECTION: 209.01 Number: 209.01-04

SUBJECT: TDOT INSPECTION OF CONTRACTOR WASTE & BORROW SITES

DATE: MAY 1, 2012

Effective with the June 18, 2010 Letting, Waste & Borrow Sites for TDOT projects will be subject to the requirements of the <u>Procedures for Providing Offsite Waste and Borrow on TDOT Construction Projects</u>.

After the contractor has secured approval for use of an Exclusive waste and/or borrow site, he/she is responsible for performing twice weekly EPSC Inspections of that site. The contractor must have a certified EPSC inspector as required by the TDEC Construction General Permit (CGP). The certified EPSC inspector must document the inspections on the inspection form in the CGP or on TDOT's inspection report (see CL 209.01-02).

TDOT is responsible for ensuring that EPSC inspections are being performed by the contractor and shall perform a weekly review of the contractor's EPSC inspection reports. This review shall be documented using the attached form "TDOT Construction Exclusive Waste/Borrow Site Weekly EPSC Inspection Review Report" (Inspection Review Report). The TDOT EPSC representative will perform the weekly review, and shall sign a copy of the Inspection Review Report. The contractor's certified EPSC inspector shall sign a copy of the Inspection Review Report and shall be responsible for initiating and completing corrective actions for any deficiencies found during the review.

A copy of the completed Inspection Review Report shall be posted in the TDOT EPSC folder for the appropriate project on the TDOT VPN (see CL 209.01-02 for posting instructions).

TDOT Construction Exclusive Waste/Borrow Site Weekly EPSC Inspection Review Report

Date of Review:	County:				
TDOT Project Description:					
TDOT Contract Number:	Contractor:				
Contractor's Waste/Borrow Area Name/Description:					
Waste/Borrow NPDES Number:					
Contractor's Certified EPSC Inspector: Inspector's Certification Number:					
Location of Contractor's Waste/Borrow Area Permits:					
Dates of Contractor's EPSC inspections (since last review):					
Name of TDOT Representative Completing Documentation Review	:				

Instructions: This checklist covers the basic erosion prevention and sediment control and other stormwater construction requirements for Exclusive Waste/Borrow Areas used for TDOT projects. This report shall be completed weekly by the TDOT EPSC Representative verifying the documentation of the contractor's previous week's twice weekly EPSC inspection reports. Questions that are not applicable for the site must be marked as "N/A". Checks placed under the "No" column that indicate a deficiency requires a written explanation and/or a written corrective action and required completion date in the "TDOT EPSC Representative's Comments and Corrective Actions" section of this form. Both the TDOT EPSC Representative and the Contractor's Certified EPSC Inspector should sign the form immediately following each review.

General Information - Only need to complete during first review unless there are changes to report at subsequent reviews

	Yes	No	N/A	
1.				Is the waste/borrow area exclusive to the above referenced TDOT project? (If not exclusive or if exempt
				exclusive, do not complete or answer any other questions.)
2.				Is the NOC posted on site?
3.				Are the SWPPP and other required CGP information available on site?
4.				Are rain gages present and installed per requirements?
5.				Are Streams/Wetlands/Sinkholes present on site?
6.				If 5 is "Yes", have the applicable permits been obtained for the impacts (ARAP, USACE, TVA)?
7.				If 5 is "Yes", are Streams/Wetlands/Sinkholes shown in the SWPPP with appropriate buffers noted?
8.				Do the EPSC measures shown in the SWPPP and installed in the field appear adequate for the site?
9.				Are outfall locations shown in the SWPPP? Are there outfalls in the field that aren't included in the SWPPP?
10.				Are on-site outfall drainage areas included in the SWPPP?
11.				Is a sediment basin required at any on-site outfalls per the TN CGP?
12.				If 11 is "Yes", are a sediment basin and its calculations included in the SWPPP?
13.				Does the SWPPP limit the disturbed area of the Waste/Borrow site to less than 50 acres at one time?
14.				Does the SWPPP include at least two separate EPSC plan sheets (sites disturbing < 5 acres) or at least 3
				separate EPSC plan sheets (sites disturbing > 5 acres) as required by TN CGP?

W&B Inspection Review Checklist
209.01-04

May 2012

Site Specific Information - Complete during each review Yes No N/A 15. 🗌 🗎 🔲 Have EPSC inspections been documented twice weekly and at least 72 hours apart? 16. □ □ □ Do the EPSC inspection reports document daily rainfall for the site? 17. \square \square Do the EPSC inspection reports document that the project outfalls have been inspected? 18. □ □ □ Did the EPSC inspection report document sediment deposits off the permitted area? 19. \square If 18 is "Yes", did the EPSC inspection report the sediment release was into a Stream or Wetland? 20. If 19 is "Yes", did the EPSC inspection report document that contractor self-reported the sediment release to TDEC EFO? 21. \square If 19 is "No", did the EPSC inspection report document that the off site sediment was removed or stabilized? 22. \square \square Have any new project outfalls been added according to the EPSC inspection reports? 23. 🗌 🗎 🗎 If 22 is "Yes", have new project outfalls been updated in the SWPPP? 24. Do the EPSC inspection reports document that EPSC measures have been installed per the SWPPP in all active areas? 25. \square \square Do the EPSC inspection reports document that the installed EPSC measures appear to be adequate for the 26. 🗌 🗎 🔲 Do the EPSC inspection reports document that the EPSC measures are being maintained according to the SWPPP and the CGP? 27. \square \square Do the EPSC inspection reports document any new EPSC measures being installed? 28. □ □ □ If 27 is "Yes", has the SWPPP been updated to reflect the new EPSC measures? 29. \square Have the dates of major grading activities been documented in accordance with the SWPPP? 30. 🗌 🗎 🗎 Have the dates when construction activities temporarily or permanently ceased been documented in accordance with the SWPPP? 31. \square Do the EPSC inspection reports document that disturbed areas idle for more than 14 days have been temporarily or permanently stabilized? 32. 🔲 🔲 🔲 Do the EPSC inspection reports document that temporary stabilization has been applied to any areas of the site? 33. 🔲 🔲 🔲 Do the EPSC inspection reports document that permanent stabilization has been applied to any areas of the site? 34. \square \square Do the EPSC inspection reports document that steep slope areas have been stabilized in 7 days? 35. \square \square Do the inspection reports document the total disturbed acreage, including haul roads, stockpile areas, and other disturbances?

TDOT EPSC Representative's Comments and Corrective Actions

Signatures - Complete during each review I certify that I have completed the inspection review documented in this report. TDOT EPSC Representative's Signature Date I certify that any EPSC deficiency noted in the twice-weekly inspection report will be addressed in conformance with the requirements of the TN CGP. I also agree that items listed above are accurate and that any discrepancies to this report are listed below in the comments section. Contractor's Certified Inspector Signature Date Contractor's Certified Inspector's Comments



Fee(s):

TENNESSEE DEPARTMENT OF ENVIRONMENT AND CONSERVATION

Division of Water Resources

William R. Snodgrass Tennessee Tower, 312 Rosa L. Parks Avenue, 11th Floor, Nashville, Tennessee 37243 1-888-891-8332 (TDEC)

Notice of Intent (NOI) for General NPDES Permit for Stormwater Discharges from Construction Activities (TNR100000)

1 totice of intent (1 tot) for General 1	T DES I C	i mit ioi Stoi miii ai	ici Discilai Sco ii (m constructio	11 1 1 1 1 1 1 1 1 1 1 1 1 1 1 1	(1111100000)
Site or Project Name: I-75:Bridge Over I	Koppers	Road (NBL) and	SR-63 (SBL)	Existing NPDES Number: TNR	Tracking	,
Street Address or Caryville, TN		/DINI	115642.00\	Start date: Ma	ay 2015	
Location: Caryville, IN		(PIN	115642.00)	Estimated end d	ate: May 2	020
Site Activity Duides Condo Dunio Ma	dia a Dam	-:		Latitude (dd.ddd		
Site Activity Description: Bridge, Grade, Drain, Me	dian Bari	rier wall and Gu	ardraii	Longitude (dd.d		
County(ies): Common all		MS4	O T	Acres Disturbed: 4.9		
County(ies): Campbell		Jurisdiction: T.D.	0.1.	Total Acres:	32.7	
Does a topographic map show dotted or solid b If wetlands are located on-site and may be impa If an Aquatic Resource Alteration Permit has b	acted, attach	wetlands delineation	report.		e? :No.: NRS15	5.040
Receiving waters: Unnamed Tributaries	to Titus	Creek				
Attach the SWPPP with the NOI	■ SWI	PPP Attached	Attach a site location map	Map Attac	ched	
Site Owner/Developer Entity (<i>Primary Permit</i> and specifications): Tennessee Department			entity that has opera	tional or design c	ontrol over con	nstruction plans
Site Owner/Developer Signatory (V.P. level/higresponsible for site - signs certification below):			Signatory's Title of below): Director	or Position (V.P. le or- Environme	evel/higher - si ental Divisio	gns certification on
Mailing Address: 900 James K. Polk Bui	Iding 505	5 Deadrick St	City: Nashville		State: TN	Zip: 37243-0334
Phone: (615) 741-5373	Fax: N/	/A	E-mail: Enviror	nmental.NPD	ES TDOT@t	n.gov
Optional Contact: DJ Wiseman			Title or Position:	Senior Transp	ortation P	roject Specialist
Mailing Address: 900 James K. Polk Bui	lding 505	5 Deadrick St	City: Nashville		State: TN	^{Zip:} 37243-033
Phone: (615) 532-4554	Fax: N/	/A	E-mail: DJ.Wise	man@TN.gov	V	·
Owner or Developer Certification (must be si	gned by pre	esident, vice-president	or equivalent, or ra	nking elected office	cial) (Primary	Permittee)
I certify under penalty of law that this document and a my knowledge and belief, true, accurate, and complet imprisonment. As specified in Tennessee Code Anno	e. I am awar	e that there are significa-	nt penalties for submit	ting false informatio	n, including the	
Owner or Developer Name: (print or type) Jim	Ozment		Signature:	L 0-	_	Date: 04-06-2015
Contractor(s) Certification (must be signed by	y president,	vice-president or equ	ivalent, or ranking	lected official) (Se	econdary Perm	
I certify under penalty of law that I have reviewed thi owner/developer identified above and/or my inquiry of am aware that this NOI, if approved, makes the above are thereby regulated.	of the person	directly responsible for a	assembling this NOI ar	nd SWPPP, I believe	the information	submitted is accurate. I
Contractor company name (print or type):						
Contractor signatory (print/type): (V.P. level or	higher)		Signature:			Date:
Mailing Address:			City:		State:	Zip:
Phone: Fax:			E-mail:			
Other Contractor company name (print or type)):					
Other Contractor signatory (print/type): (V.P. le	evel or high	er)	Signature:			Date:
Mailing Address:			City:		State:	Zip:
Phone:	Fax:		E-mail:		· I	1
OFFICIAL STATE USE ONLY						
OFFICIAL STATE USE ONLY Received Date: Reviewer:	Fie	eld Office:	Parmit Number TNP		Exceptional	TN Water:

Impaired Receiving Stream:

Notice of Coverage Date:

T & E Aquatic Flora and Fauna:

Notice of Intent (NOI) for General NPDES Permit for Stormwater Discharges from Construction Activities (TNR100000)

<u>Purpose of this form:</u> A completed notice of intent (NOI) must be submitted to obtain coverage under the Tennessee General NPDES Permit for Discharges of Stormwater Associated with Construction Activity (permit). **Requesting coverage under this permit means that an applicant has obtained and examined a copy of this permit, and thereby acknowledges applicant's claim of ability to be in compliance with permit terms and conditions.** This permit is required for stormwater discharge(s) from construction activities including clearing, grading, filling and excavating (including borrow pits) of one or more acres of land. This form should be submitted at least 30 days prior to the commencement of land disturbing activities, or no later than 48 hours prior to when a new operator assumes operational control over site specifications or commences work at the site.

<u>Permit application fee:</u> (see table below) must accompany the NOI and is based on total acreage to be disturbed by an entire project, including any associated construction support activities (e.g. equipment staging yards, material storage areas, excavated material disposal areas, borrow or waste sites).

Acres Disturbed	= or > 150 acres	= or > 50 < 150 acres	= or $> 20 < 50$ acres	= or > 5 < 20 acres	= or $>$ 1 $<$ 5 acres	Subsequent coverage*
Fee	\$10,000	\$6,000	\$3,000	\$1,000	\$250	\$100

^{*}Subsequent Primary Operators seeking coverage under an actively covered larger common plan of development or sale

Who must submit the NOI form: Per Section 2 of the permit, all site operators must submit an NOI form. "Operator" for the purpose of this permit and in the context of stormwater associated with construction activity means any person associated with a construction project who meets either or both of the following two criteria: (1) The person has operational or design control over construction plans and specifications, including the ability to make modifications to those plans and specifications. This person is typically the owner or developer of the project or a portion of the project (e.g. subsequent builder), or the person that is the current land owner of the construction site. This person is considered the primary permittee; or (2) The person has day-to-day operational control of those activities at a project which are necessary to ensure compliance with a SWPPP for the site or other permit conditions. This person is typically a contractor or a commercial builder who is hired by the primary permittee, and is considered a secondary permittee.

Owners, developers and all contractors that meet the definition of the operator in subsection 2.2 of the permit shall apply for permit coverage on the same NOI, insofar as possible. After permit coverage has been granted to the primary permittee, any subsequent NOI submittals must include the site's previously assigned permit tracking number and the project name. The comprehensive site-specific SWPPP shall be prepared in accordance with the requirements of part 3 of the permit and must be submitted with the NOI unless the NOI being submitted is to only add a contractor (secondary permittee) to an existing coverage.

Notice of Coverage: The division will review the NOI for completeness and accuracy and prepare a notice of coverage (NOC). Stormwater discharge from the construction site is authorized as of the effective date of the NOC.

Complete the form: Type or print clearly, using ink and not markers or pencil. Answer each item or enter "NA," for not applicable, if a particular item does not fit the circumstances or characteristics of your construction site or activity. If you need additional space, attach a separate piece of paper to the NOI form. The NOI will be considered incomplete without a permit fee, a map, and the SWPPP.

Describe and locate the project: Use the legal or official name of the construction site. If a construction site lacks street name or route number, give the most accurate geographic information available to describe the location (reference to adjacent highways, roads and structures; e.g. intersection of state highways 70 and 100). Latitude and longitude (expressed in decimal degrees) of the center of the site can be located on USGS quadrangle maps. The quadrangle maps can be obtained at the USGS World Wide Web site: http://www.usgs.gov/; latitude and longitude information can be found at numerous other web sites. Attach a copy of a portion of a 7.5 minute quad map, showing location of site, with boundaries at least one mile outside the site boundaries. Provide estimated starting date of clearing activities and completion date of the project, and an estimate of the number of acres of the site on which soil will be disturbed, including borrow areas, fill areas, stockpiles and the total acres. For linear projects, give location at each end of the construction area.


MS4 Jurisdiction: If this construction site is located within a Municipal Separate Storm Sewer System (MS4), please list name of MS4. A current list of MS4s in Tennessee may be found at http://www.state.tn.us/environment/water.duality_storm-water.shtml

Give name of the receiving waters: Trace the route of stormwater runoff from the construction site and determine the name of the river(s), stream(s), creek(s), wetland(s), lake(s) or any other water course(s) into which the stormwater runoff drains. Note that the receiving water course may or may not be located on the construction site. If the first water body receiving construction site runoff is unnamed ("unnamed tributary"), determine the name of the water body that the unnamed tributary enters.

ARAP permit may be required: If your work will disturb or cause alterations of a stream or wetland, you must obtain an appropriate Aquatic Resource Alteration Permit (ARAP). If you have a question about the ARAP program or permits, contact your local Environmental Field Office (EFO).

<u>Submitting the form and obtaining more information:</u> Note that this form must be signed by the company President, Vice-President, or a ranking elected official in the case of a municipality, for details see subpart 2.5. For more information, contact your local EFO at the toll-free number 1-888-891-8332 (TDEC). Submit the completed NOI form (keep a copy for your records) to the appropriate EFO for the county(ies) where the construction activity is located, addressed to **Attention: Stormwater NOI Processing**.

EFO	Street Address	Zip Code	EFO	Street Address	Zip Code
Memphis	8383 Wolf Lake Drive, Bartlett	38133-4119	Cookeville	1221 South Willow Ave.	38506
Jackson	1625 Hollywood Drive	38305-4316	Chattanooga	540 McCallie Avenue STE 550	37402-2013
Nashville	711 R S Gass Boulevard	37243	Knoxville	3711 Middlebrook Pike	37921
Columbia	1421 Hampshire Pike	38401	Johnson City	2305 Silverdale Road	37601





TENNESSEE DEPARTMENT OF ENVIRONMENT AND CONSERVATION (TDEC)

Division of Water Resources William R. Snodgrass Tennessee Tower, 312 Rosa L. Parks Ave., 11th Floor, Nashville, TN 37243 1-888-891-TDEC (8332)

Notice of Termination (NOT) for General NPDES Permit for Stormwater Discharges from Construction Activities (CGP)

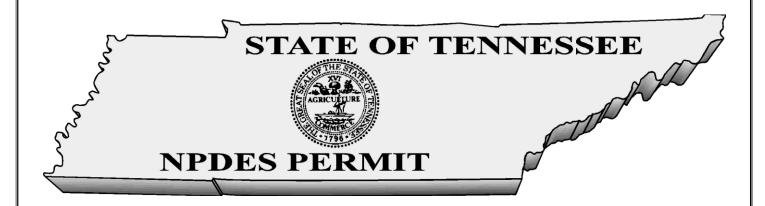
This form is required to be submitted when requesting termination of coverage from the CGP. The purpose of this form is to notify the TDEC that either all stormwater discharges associated with construction activity from the portion of the identified facility where you, as an operator, have ceased or have been eliminated; or you are no longer an operator at the construction site. Submission of this form shall in no way relieve the permittee of permit obligations required prior to submission of this form. Please submit this form to the TDEC Nashville, TN address depicted below. For more information, contact your local EFO at the toll-free number 1-888-891-8332 (TDEC).

Type or print clearly, using ink.

Type of print clearly, using fix.						
Site or Project Name:				NPDES Tracking Number: TNR		
Street Address or Location:				County(ies):		
Name of Permittee Requesting Termination of Coverage: Tennessee Department of Transportation						
Permittee Contact Name:		Title or Position:				
Mailing Address:		City:	: State		Zip:	
Pho (ne:		E-mail:			
Che	eck the reason(s) for terminatio	n of permit coverage:				
	Stormwater discharge associated with construction activity is no longer occurring and the permitted area has a uniform 70% permanent vegetative cover OR has equivalent measures such as rip rap or geotextiles, in areas not covered with impervious surfaces.			permanent		
	You are no longer the operator at the	ne construction site (i.e., termina	tion of site-wide, primary or	secondary p	permittee covera	ge).
Certification and Signature: (must be signed by president, vice-president or equivalent ranking elected official) I certify under penalty of law that either: (a) all stormwater discharges associated with construction activity from the portion of the identified facility where I was an operator have ceased or have been eliminated or (b) I am no longer an operator at the construction site. I understand that by submitting this notice of termination, I am no longer authorized to discharge stormwater associated with construction activity under that general permit, and that discharging pollutants in stormwater associated with construction activity to waters of the United States is unlawful under the Clean Water Act where the discharge is not authorized by a NPDES permit. I also understand that the submittal of this notice of termination does not release an operator from liability for any violations of this permit or the Clean Water Act. For the purposes of this certification, elimination of stormwater discharges associated with construction activity means that all stormwater discharges associated with construction activities from the identified site that are authorized by a NPDES general permit have been eliminated from the portion of the construction site where the operator had control. Specifically, this means that all disturbed soils at the portion of the construction site where the operator had control have been finally stabilized, the temporary erosion and sediment control measures have been removed, and/or subsequent operators have obtained permit coverage for the site or portions of the site where the operator had control. I certify under penalty of law that this document and all attachments were prepared by me, or under my direction or supervision. The submitted information is to the best of my knowledge and belief, true, accurate, and complete. I am aware that there are significant penalties for submitting false information, including the possibility of fine and imprisonment. As specified in Tennessee Code						
decl	declaration is made under penalty of perjury.					
Pern	nittee name (print or type):		Signature:		Date:	
		Tennessee Department of Env	ironment and Conservation			

Tennessee Department of Environment and Conservation Division of Water Resources Attn: Storm Water NOI Processing William R. Snodgrass Tennessee Tower 312 Rosa L. Parks Avenue, 11th Floor Nashville, TN 37243

CN-1175 (Rev. 2-13) RDA 2366



GENERAL NPDES PERMIT FOR DISCHARGES OF STORMWATER ASSOCIATED WITH CONSTRUCTION ACTIVITIES

PERMIT NO. TNR100000

Under authority of the Tennessee Water Quality Control Act of 1977 (T.C.A. 69-3-101 et seq.) and the authorization by the United States Environmental Protection Agency under the Federal Water Pollution Control Act, as amended by the Clean Water Act of 1977 (33 U.S.C. 1251, et seq.) and the Water Quality Act of 1987, P.L. 100-4, including special requirements as provided in part 5.4 (Discharges into Impaired or Exceptional Tennessee Waters) of this general permit, operators of point source discharges of stormwater associated with construction activities into waters of the State of Tennessee, are authorized to discharge stormwater associated with construction activities in accordance with the following permit monitoring and reporting requirements, effluent limitations, and other provisions as set forth in parts 1 through 10 herein, from the subject outfalls to waters of the State of Tennessee.

This permit is issued on: May 23, 2011

This permit is effective on: May 24, 2011

This permit expires on: May 23, 2016

for Paul E. Davis, P.E., Director Division of Water Pollution Control

CN-0759 RDAs 2352 and 2366

Table of Contents

1.	COVERAGE UNDER THIS GENERAL PERMIT	1
1.1.	Permit Area	1
1.2.	Discharges Covered by this Permit	1
1.2.1.	Stormwater discharges associated with construction activities	1
1.2.2.	Stormwater discharges associated with construction support activities	1
1.2.3.	Non-stormwater discharges authorized by this permit	
1.2.4.	Other NPDES-permitted discharges	2
1.3.	Limitations on Coverage	2
1.4.	Obtaining Permit Coverage	4
1.4.1.	Notice of Intent (NOI)	4
1.4.2.	Stormwater Pollution Prevention Plan (SWPPP)	5
1.4.3.	Permit application fees	
1.4.4.	Submittal of a copy of the NOC and NOT to the local MS4	
1.4.5.	Permit Coverage through Qualifying Local Program	6
1.5.	Effective Date of Coverage	6
1.5.1.	Notice of Coverage (NOC)	
1.5.2.	Permit tracking numbers	
2.	NOTICE OF INTENT (NOI) REQUIREMENTS	7
2.1.	Who Must Submit an NOI?	7
2.2.	Typical Construction Site Operators	8
2.2.1.	Owner/Developer	
2.2.2.	Commercial builders	
2.2.3.	Contractors	8
2.3.	Responsibilities of Operators	8
2.3.1.	Permittee(s) with design control (owner/developer)	9
2.3.2.	Permittee(s) with day-to-day operational control (contractor – secondary	
	permittee)	9
2.4.	NOI Submittal	10
2.4.1.	Existing site	
2.4.2.	Application for new permit coverage	
2.4.3.	New operator	
2.4.4.	Late NOIs	11
2.5.	Who Must Sign the NOI?	11
2.6	NOI Form	11

2.6.1.	Contents of the NOI form	11
2.6.2.	Construction site map	11
2.6.3.	Application completeness	12
2.7.	Where to Submit the NOI, SWPPP and Permitting Fee?	12
2.8.	List of the TDEC Environmental Field Offices (EFOs) and	
	Corresponding Counties	12
3.	STORMWATER POLLUTION PREVENTION PLAN (SWPPP)	
	REQUIREMENTS	13
3.1.	The General Purpose of the SWPPP	
3.1.1.	Registered engineer or landscape architect requirement	
3.1.2.	Site Assessment	14
3.2.	SWPPP Preparation and Compliance	15
3.2.1.	Existing site	15
3.2.2.	New site	15
3.3.	Signature Requirements, Plan Review and Making Plans Available	15
3.3.1.	Signature Requirements for a SWPPP	
3.3.2.	SWPPP Review	
3.3.3.	Making plans available	
3.4.	Keeping Plans Current	
3.4.1.	SWPPP modifications	
3.5.	Components of the SWPPP	
3.5.1.	Site description	
3.5.2.	Description of stormwater runoff controls	
3.5.3.	Erosion prevention and sediment controls	
3.5.4. 3.5.5.	Stormwater management	
3.5.5. 3.5.6.	Other items needing control	
3.5.7.	Maintenance	
3.5.7.	Inspections	
3.5.9.	Pollution prevention measures for non-stormwater discharges	25
3.5.10.	Documentation of permit eligibility related to Total Maximum Daily Loads	23
0.0110.	(TMDL)	25
4.	CONSTRUCTION AND DEVELOPMENT EFFLUENT GUIDELINES	25
4.1.	Non-Numeric Effluent Limitations	25
4.1.1.	Erosion Prevention and Sediment Controls	
4.1.2.	Buffer zone requirements	
4.1.3.	Soil stabilization	
4.1.4.	Dewatering	
4.1.5.	Pollution prevention measures	
4.1.6.	Prohibited discharges	
4.1.7.	Surface outlets	28

5.	SPECIAL CONDITIONS, MANAGEMENT PRACTICES, AND OTHER NON-NUMERIC LIMITATIONS	28
5.1.	Releases in Excess of Reportable Quantities	
5.2.	Spills	29
5.3.	Discharge Compliance with State Water Quality Standards	29
5.3.1. 5.3.2.	Violation of Water Quality Standards	29
5.4. 5.4.1.	Discharges into Impaired or Exceptional Tennessee Waters Additional SWPPP/BMP Requirements for discharges into impaired or exceptional TN Waters	
5.4.2.	Buffer zone requirements for discharges into impaired or exceptional TN	
	waters	
5.4.3.	Pre-Approved sites	32
6.	RETENTION, ACCESSIBILITY AND SUBMISSION OF RECORDS	32
6.1.	Documents	32
6.2.	Accessibility and Retention of Records	32
6.2.1.	Posting information at the construction site	33
6.3.	Electronic Submission of NOIs, NOTs and Reports	33
7.	STANDARD PERMIT CONDITIONS	33
7.1.	Duty to Comply	33
7.1.1.	Permittee's duty to comply	
7.1.2.	Penalties for violations of permit conditions	
7.1.3. 7.1.4.	Civil and criminal liabilityLiability under state law	
7.2.	Continuation of the Expired General Permit	
7.3.	Need to Halt or Reduce Activity Not a Defense	
7.4.	Duty to Mitigate	35
7.5.	Duty to Provide Information	35
7.6.	Other Information	35
7.7.	Signatory Requirements	35
7.7.1.	Signatory requirements for a Notice of Intent (NOI)	36
7.7.2.	Signatory requirements for reports and other items	
7.7.3.	Duly authorized representative	
7.7.4.	Changes to authorization	
7.7.5. 7.7.6.	Signatory requirements for primary permittees	
7.7.0. 7.8.	Penalties for Falsification of Reports	
7.9.	Oil and Hazardous Substance Liability	

7.10.	Property Rights	38
7.11.	Severability	38
7.12.	Requiring an Individual Permit	38
7.12.1. 7.12.2.	Director can require a site to obtain an individual permit Permittee may request individual permit instead of coverage under this general permit	38
7.12.3.	Individual permit terminates general permit	
7.13.	Other, Non-Stormwater, Program Requirements	39
7.14.	Proper Operation and Maintenance	40
7.15.	Inspection and Entry	40
7.16.	Permit Actions	40
8.	REQUIREMENTS FOR TERMINATION OF COVERAGE	40
8.1.	Termination of Developer and Builder Coverage	40
8.1.1. 8.1.2.	Termination process for primary permittees	
8.2.	Termination of Builder and Contractor Coverage	42
8.2.1.	Termination process for secondary permittees	42
8.3.	NOT certification	42
8.4.	Where to Submit a Notice of Termination (NOT)?	42
9.	AQUATIC RESOURCE ALTERATION PERMITS (ARAP)	42
10.	DEFINITIONS	43
11.	LIST OF ACRONYMS	50
	APPENDIX A – Notice of Intent (NOI) Form APPENDIX B – Notice of Termination (NOT) Form APPENDIX C – Inspection Report Form APPENDIX D – Stormwater Monitoring Report Form	

1. COVERAGE UNDER THIS GENERAL PERMIT

1.1. Permit Area

This construction general permit (CGP) covers all areas of the State of Tennessee.

1.2. Discharges Covered by this Permit

1.2.1. Stormwater discharges associated with construction activities

This permit authorizes point source discharges of stormwater from construction activities including clearing, grading, filling and excavating (including borrow pits and stockpile/material storage areas containing erodible material), or other similar construction activities that result in the disturbance of one acre or more of total land area. Projects or developments of less than one acre of land disturbance are required to obtain authorization under this permit if the construction activities at the site are part of a larger common plan of development or sale that comprise at least one acre of land disturbance. One or more site operators must maintain coverage under this permit for all portions of a site that have not been finally stabilized.

Projects or developments of less than one acre of total land disturbance may also be required to obtain authorization under this permit if:

- a) the director has determined that the stormwater discharge from a site is causing, contributing to, or is likely to contribute to a violation of a state water quality standard;
- b) the director has determined that the stormwater discharge is, or is likely to be a significant contributor of pollutants to waters of the state, or
- c) changes in state or federal rules require sites of less than one acre that are not part of a larger common plan of development or sale to obtain a stormwater permit.

Note: Any discharge of stormwater or other fluid to an improved sinkhole or other injection well, as defined, must be authorized by permit or rule as a Class V underground injection well under the provisions of TDEC Rules, Chapter 1200-4-6.

1.2.2. Stormwater discharges associated with construction support activities

This permit also authorizes stormwater discharges from support activities associated with a permitted construction site (e.g., concrete or asphalt batch plants, equipment staging yards, material storage areas, excavated material disposal areas, borrow areas) provided all of the following are met:

- a) the support activity is primarily related to a construction site that is covered under this general permit;
- b) the operator of the support activity is the same as the operator of the construction site;
- c) the support activity is not a commercial operation serving multiple unrelated construction projects by different operators;
- d) the support activity does not operate beyond the completion of the construction activity of the last construction project it supports; and

e) support activities are identified in the Notice of Intent (NOI) and the Stormwater Pollution Prevention Plan (SWPPP). The appropriate erosion prevention and sediment controls and measures applicable to the support activity shall be described in a comprehensive SWPPP covering the discharges from the support activity areas.

TDOT projects shall be addressed in the <u>Waste and Borrow Manual</u> per the <u>Statewide</u> <u>Stormwater Management Plan (SSWMP)</u>. Stormwater discharges associated with support activities that have been issued a separate individual permit or an alternative general permit are not authorized by this general permit. This permit does not authorize any process wastewater discharges from support activities. Process wastewater discharges from support activities must be authorized by an individual permit or other appropriate general permit.

1.2.3. Non-stormwater discharges authorized by this permit

The following non-stormwater discharges from active construction sites are authorized by this permit provided the non-stormwater component of the discharge is in compliance with section 3.5.9 below (*Pollution prevention measures for non-stormwater discharges*):

- a) dewatering of work areas of collected stormwater and ground water (filtering or chemical treatment may be necessary prior to discharge);
- b) waters used to wash vehicles (of dust and soil, not process materials such as oils, asphalt or concrete) where detergents are not used and detention and/or filtering is provided before the water leaves site;
- c) water used to control dust in accordance with section 3.5.5 below;
- d) potable water sources including waterline flushings from which chlorine has been removed to the maximum extent practicable;
- e) routine external building washdown that does not use detergents or other chemicals;
- f) uncontaminated groundwater or spring water; and
- g) foundation or footing drains where flows are not contaminated with pollutants (process materials such as solvents, heavy metals, etc.).

All non-stormwater discharges authorized by this permit must be free of sediment or other solids and must not cause erosion of soil or the stream bank, or result in sediment impacts to the receiving stream.

1.2.4. Other NPDES-permitted discharges

Discharges of stormwater or wastewater authorized by and in compliance with a different NPDES permit (other than this permit) may be mixed with discharges authorized by this permit.

1.3. Limitations on Coverage

Except for discharges from support activities, as described in section 1.2.2 above and certain non-stormwater discharges listed in section 1.2.3 above, all discharges covered by this permit shall be composed entirely of stormwater. This permit does <u>not</u> authorize the following discharges:

a) <u>Post-Construction Discharges (Permanent Stormwater Management)</u> - Stormwater discharges associated with construction activity that originate from the construction site

- after construction activities have been completed, the site has undergone final stabilization, and the coverage under this permit has been terminated.
- b) <u>Discharges Mixed with Non-Stormwater</u> Discharges that are mixed with sources of non-stormwater, other than discharges which are identified in section 1.2.4 above (*Other NPDES-permitted discharges*) and in compliance with section 3.5.9 below (*Pollution prevention measures for non-stormwater discharges*) of this permit.
- c) <u>Discharges Covered by Another Permit</u> Stormwater discharges associated with construction activity that have been issued an individual permit in accordance with subpart 7.12 below (*Requiring an Individual Permit*).
- d) <u>Discharges Threatening Water Quality</u> Stormwater discharges from construction sites, that the director determines will cause, have the reasonable potential to cause, or contribute to violations of water quality standards. Where such determination has been made, the discharger will be notified by the director in writing that an individual permit application is necessary as described in subpart 7.12 below (*Requiring an Individual Permit*). However, the division may authorize coverage under this permit after appropriate controls and implementation procedures have been included in the <u>SWPPP</u> that are designed to bring the discharge into compliance with water quality standards.
- e) <u>Discharges into Impaired Streams</u> This permit does not authorize discharges that would add loadings of a pollutant that is identified as causing or contributing to the impairment of a water body on the list of impaired waters. Impaired waters means any segment of surface waters that has been identified by the division as failing to support its designated classified uses. Compliance with the additional requirements set forth in sub-part 5.4 is not considered as contributing to loadings to impaired waters or degradation unless the division determines upon review of the SWPPP that there is a reason to limit coverage as set forth in paragraph d) above and the SWPPP cannot be modified to bring the site into compliance.
- f) <u>Discharges into Outstanding National Resource Waters</u> The director shall not grant coverage under this permit for discharges into waters that are designated by the Water Quality Control Board as Outstanding National Resource Waters (ONRWs). Designation of ONRWs are made according to TDEC Rules, <u>Chapter 1200-4-3-.06</u>.
- g) <u>Discharges into Exceptional Quality Waters</u> The director shall not grant coverage under this permit for potential discharges of pollutants which would cause degradation to waters designated by TDEC as exceptional quality waters (see sub-part 5.4 (Discharges into Impaired or Exceptional Tennessee Waters for additional permit requirements). Compliance with the additional requirements set forth in sub-part 5.4 is not considered as contributing to loadings to exceptional quality waters or degradation unless the division determines upon review of the SWPPP that there is a reason to limit coverage as set forth in paragraph d) above and the SWPPP cannot be modified to bring the site into compliance. Identification of exceptional quality waters is made according to TDEC Rules, Chapter 1200-4-3-.06.
- h) <u>Discharges Not Protective of Federal or State listed Threatened and Endangered Species, Species Deemed in Need of Management or Special Concern Species</u> Stormwater discharges and stormwater discharge-related activities that are not protective of legally protected listed or proposed threatened or endangered aquatic fauna or flora (or species proposed for such protection) in the receiving stream(s); or discharges or activities that would result in a "take" of a state or federal listed endangered or threatened aquatic or wildlife species deemed in need of management or special concern species, or such species' habitat. If the division finds that stormwater discharges or stormwater related activities are likely to result in any of the above effects, the director will deny the

- coverage under this general permit unless and until project plans are changed to adequately protect the species.
- i) <u>Discharges from a New or Proposed Mining Operation</u> This permit does not cover discharges from a new or proposed mining operation.
- j) <u>Discharges Negatively Affecting a Property on the National Historic Register</u> -Stormwater discharges that would negatively affect a property that is listed or is eligible for listing in the <u>National Historic Register</u> maintained by the Secretary of Interior.
- k) Discharging into Receiving Waters With an Approved Total Maximum Daily Load Analysis - Discharges of pollutants of concern to waters for which there is an EPAapproved total maximum daily load (TMDL) for the same pollutant are not covered by this permit unless measures or controls that are consistent with the assumptions and requirements of such TMDL are incorporated into the SWPPP. If a specific wasteload allocation has been established that would apply to the discharge, that allocation must be incorporated into the SWPPP and steps necessary to meet that allocation must be implemented. In a situation where an EPA-approved or established TMDL has specified a general wasteload allocation applicable to construction stormwater discharges, but no specific requirements for construction sites have been identified, the permittee should consult with the division to confirm that adherence to a SWPPP that meets the requirements of this permit will be consistent with the approved TMDL. Where an EPAapproved or established TMDL has not specified a wasteload allocation applicable to construction stormwater discharges, but has not specifically excluded these discharges, adherence to a SWPPP that meets the requirements of the CGP will generally be assumed to be consistent with the approved TMDL. If the EPA-approved or established TMDL specifically precludes construction stormwater discharges, the operator is not eligible for coverage under the CGP.

1.4. Obtaining Permit Coverage

Submitting a complete NOI, a SWPPP and an appropriate permitting application fee are required to obtain coverage under this general permit. Requesting coverage under this permit means that an applicant has obtained and examined a copy of this permit, and thereby acknowledges applicant's claim of ability to comply with permit terms and conditions. Upon completing NOI review, the division will:

- a) issue a notice of coverage (NOC) to the operator identified as a primary permittee on the NOI form (see subpart 1.5 below *Effective Date of Coverage*); or
- b) notify the applicant of needed changes to their NOI submittal (see section 2.6.3 below *Application completeness*); or
- c) deny coverage under this general permit (see subpart 7.12 below *Requiring an Individual Permit*).

1.4.1. Notice of Intent (NOI)

Operators wishing to obtain coverage under this permit must submit a completed NOI in accordance with requirements of part 2 below, using the NOI form provided in Appendix A of this permit (or a copy thereof). The division will review NOIs for completeness and accuracy and, when deemed necessary, investigate the proposed project for potential impacts to the waters of the state.

1.4.2. Stormwater Pollution Prevention Plan (SWPPP)

Operators wishing to obtain coverage under this permit must develop and submit a site-specific SWPPP with the NOI. The initial, comprehensive SWPPP, developed and submitted by the site-wide permittee (typically owner/developer who applied for coverage at project commencement¹), should address all construction-related activities from the date construction commences to the date of termination of permit coverage, to the maximum extent practicable. The SWPPP must be developed, implemented and updated according to the requirements in part 3 below (SWPPP Requirements) and subpart 2.3 below (Responsibilities of Operators). The SWPPP must be implemented prior to commencement of construction activities.

If the initial, comprehensive SWPPP does not address all activities until final stabilization of the site, an updated SWPPP or addendums to the plan addressing all aspects of current site disturbance must be prepared. An active, updated SWPPP must be in place for all disturbed portions of a site until each portion has been completed and finally stabilized.

Preparation and implementation of the comprehensive SWPPP may be a cooperative effort with all operators at a site. New operators with design and operational control of their portion of the construction site are expected to adopt, modify, update and implement a comprehensive SWPPP. Primary permittees at the site may develop a SWPPP addressing only their portion of the project, as long as the proposed Best Management Practices (BMPs) are compatible with the comprehensive SWPPP and complying with conditions of this general permit.

1.4.3. Permit application fees

The permit application fee should accompany the site-wide permittee's NOI form. The fee is based on the total acreage planned to be disturbed by an entire construction project for which the site-wide permittee is requesting coverage, including any associated construction support activities (see section 1.2.2 above). *The disturbed area* means the total area presented as part of the development (and/or of a larger common plan of development) subject to being cleared, graded, or excavated during the life of the development. The area cannot be limited to only the portion of the total area that the site-wide owner/developer initially disturbs through the process of various land clearing activities and/or in the construction of roadways, sewers and water utilities, stormwater drainage structures, etc., to make the property marketable. The site-wide owner/developer may present documentation of common areas in the project that will not be subject to disturbance at anytime during the life of the project and have these areas excluded from the fee calculation.

The application fees shall be as specified in the TDEC Rules, <u>Chapter 1200-4-11</u>. The application will be deemed incomplete until the appropriate application fee is paid in full. Checks for the appropriate fee should be made payable to "Treasurer, State of Tennessee." There is no additional fee for subsequent owner/operator to obtain permit coverage (see section 2.4.3 below - *New operator*), as long as the site-wide primary permittee has active permit coverage at the time of receipt of the subsequent operator's application, because the site-wide primary permittee paid the appropriate fee for the entire area of site disturbance. If a project was previously permitted, but permit coverage was terminated (see section 8.1.1 below - Termination process for primary permittees), and subsequent site disturbance or re-development occurs, the new operator must obtain coverage and pay the appropriate fee for the disturbed acreage.

¹ See sub-part 2.1 on page 7 for a definition of an site-wide permittee.

1.4.4. Submittal of a copy of the NOC and NOT to the local MS4

Permittees who discharge stormwater through an NPDES-permitted municipal separate storm sewer system (MS4) who are not exempted in section 1.4.5 below (*Permit Coverage through Qualifying Local Program*) must submit a courtesy copy of the notice of coverage (NOC), and at project completion, a copy of the signed notice of termination (NOT) to the MS4 upon their request. Permitting status of all permittees covered (or previously covered) under this general permit as well as the most current list of all MS4 permits is available at the division's DataViewer web site².

1.4.5. Permit Coverage through Qualifying Local Program

Coverage equivalent to coverage under this general permit may be obtained from a qualifying local erosion prevention and sediment control Municipal Separate Storm Sewer System (MS4) program. A qualifying local program (QLP) is a municipal stormwater program for stormwater discharges associated with construction activity that has been formally approved by the division. More information about Tennessee's QLP program and MS4 participants can be found at: http://tn.gov/environment/wpc/stormh2o/qlp.shtml.

If a construction site is within the jurisdiction of and has obtained a notice of coverage from a QLP, the operator of the construction activity is authorized to discharge stormwater associated with construction activity under this general permit without the submittal of an NOI to the division. The permittee is also not required to submit a SWPPP, a notice of termination or a permit fee to the division. At the time of issuance of this permit, there were no qualifying local erosion prevention and sediment control MS4 programs in Tennessee. Permitting of stormwater runoff from construction sites from federal or state agencies (including, but not limited to the Tennessee Department of Transportation (TDOT) and Tennessee Valley Authority (TVA)) and the local MS4 program itself will remain solely under the authority of TDEC.

The division may require any owner/developer or operator located within the jurisdiction of a QLP to obtain permit coverage directly from the division. The operator shall be notified in writing by the division that coverage by the QLP is no longer applicable, and how to obtain coverage under this permit.

1.5. Effective Date of Coverage

1.5.1. Notice of Coverage (NOC)

The NOC is a notice from the division to the primary permittee, which informs the primary permittee that the NOI, the SWPPP and the appropriate fee were received and accepted, and stormwater discharges from a specified area of a construction activity have been approved under this general permit. The permittee is authorized to discharge stormwater associated with construction activity as of the effective date listed on the NOC.

Assigning a permit tracking number by the division to a proposed discharge from a construction site does <u>not</u> confirm or imply an authorization to discharge under this permit. Correspondence

² http://www.tn.gov/environment/wpc/dataviewer/

with the permittee is maintained through the Site Owner or Developer listed in the NOI, not the optional contact or the secondary permittee.

If any <u>Aquatic Resource Alteration Permits</u> (ARAP) are required for a site in areas proposed for active construction, the NOC will not be issued until ARAP application(s) are submitted and deemed by TDEC to be complete. The treatment and disposal of wastewater (including, but not limited to sanitary wastewater) generated during and after the construction must be also addressed. The issuance of the NOC may be delayed until adequate wastewater treatment and accompanying permits are issued.

1.5.2. Permit tracking numbers

Construction sites covered under this permit will be assigned permit tracking numbers in the sequence TNR100001, TNR100002, etc. An operator presently permitted under a previous construction general permit shall be granted coverage under this new general permit. Permit tracking numbers assigned under a previous construction general permit will be retained (see section 2.4.1 below). An operator receiving new permit coverage will be assigned a new permit tracking number (see section 2.4.2 below).

2. NOTICE OF INTENT (NOI) REQUIREMENTS

2.1. Who Must Submit an NOI?

All site operators must submit an NOI form. "Operator" for the purpose of this permit and in the context of stormwater associated with construction activity means any person associated with a construction project who meets either or both of the following two criteria:

- a) The person has operational or design control over construction plans and specifications, including the ability to make modifications to those plans and specifications. This person is typically the owner or developer of the project or a portion of the project (e.g. subsequent builder), or the person that is the current land owner of the construction site. This person is considered the primary permittee; or
- b) The person has day-to-day operational control of those activities at a project which are necessary to ensure compliance with a SWPPP for the site or other permit conditions.
 This person is typically a contractor or a commercial builder who is hired by the primary permittee, and is considered a secondary permittee.

The site-wide permittee is the first primary permittee to apply for coverage at the site. There may be other primary permittees for a project, but there is only one site-wide permittee. Where there are multiple operators associated with the same project, all operators are required to obtain permit coverage. Once covered by a permit, all such operators are to be considered as copermittees if their involvement in the construction activities affects the same project site, and are held jointly and severally responsible for complying with the permit.

2.2. Typical Construction Site Operators

2.2.1. Owner/Developer

An owner or developer(s) of a project is a primary permittee. This person has operational or design control over construction plans and specifications, including the ability to make modifications to those plans and specifications. This person may include, but is not limited to a developer, landowner, realtor, commercial builder, homebuilder, etc. An owner or developer's responsibility to comply with requirements of this permit extends until permit coverage is terminated in accordance with requirements of part 8 below.

2.2.2. Commercial builders

A commercial builder can be a primary or secondary permittee at a construction site.

A commercial builder who purchases one or more lots from an owner/developer (site-wide permittee) for the purpose of constructing and selling a structure (e.g., residential house, non-residential structure, commercial building, industrial facility, etc.) and has design or operational control over construction plans and specifications is a primary permittee for that portion of the site. A commercial builder may also be hired by the end user (e.g., a lot owner who may not be a permittee). In either case the commercial builder is considered a new operator and must submit a new NOI following requirements in section 2.4.3 below.

The commercial builder may also be hired by the primary permittee or a lot owner to build a structure. In this case, the commercial builder signs the primary permittee's NOI and SWPPP as a contractor (see section 2.2.3 below) and is considered a secondary permittee.

2.2.3. Contractors

A contractor is considered a secondary permittee. This person has day-to-day operational control of those activities at a project which are necessary to ensure compliance with a SWPPP for the site or other permit conditions (e.g., contractor is authorized to direct workers at a site to carry out activities required by the SWPPP or comply with other permit conditions).

A contractor may be, but is not limited to a general contractor, grading contractor, erosion control contractor, sub-contractor responsible for any land disturbing activities and/or erosion prevention and sediment control (EPSC) implementation/maintenance, commercial builder hired by the owner/developer, etc. The contractor may need to include in their contract with the party that hired them specific details for the contractor's responsibilities concerning EPSC measures. This includes the ability of the contractor to make EPSC modifications. The contractor should sign the NOI and SWPPP associated with the construction project at which they will be an operator.

2.3. Responsibilities of Operators

A permittee may meet one or more of the operational control components in the definition of "operator" found in subpart 2.1 above. Either section 2.3.1 or 2.3.2 below, or both, will apply depending on the type of operational control exerted by an individual permittee.

2.3.1. Permittee(s) with design control (owner/developer)

Permittee(s) with <u>design</u> control (i.e., operational control over construction plans and specifications) at the construction site, including the ability to make modifications to those plans and specifications (e.g., owner/developer) must:

- a) Ensure the project specifications they develop meet the minimum requirements of part 3 below (stormwater pollution prevention plan SWPPP) and all other applicable conditions:
- b) Ensure that the SWPPP indicates the areas of the project where they have design control (including the ability to make modifications in specifications), and ensure all other permittees implementing and maintaining portions of the SWPPP impacted by any changes they make to the plan are notified of such modifications in a timely manner;
- c) Ensure that all common facilities (i.e., sediment treatment basin and drainage structures) that are necessary for the prevention of erosion or control of sediment are maintained and effective until all construction is complete and all disturbed areas in the entire project are stabilized, unless permit coverage has been obtained and responsibility has been taken over by a new (replacement) owner/operator.
- d) If parties with <u>day-to-day operational control</u> of the construction site have not been identified at the time the comprehensive <u>SWPPP</u> is initially developed, the permittee with design control shall be considered to be the responsible person until such time the supplemental NOI is submitted, identifying the new <u>operator(s)</u> (see section 2.4.3 below). These new <u>operators</u> (e.g., general contractor, utilities contractors, subcontractors, erosion control contractors, hired commercial builders) are considered secondary permittees. The <u>SWPPP</u> must be updated to reflect the addition of new <u>operators</u> as needed to reflect operational or design control.
- e) Ensure that all operators on the site have permit coverage, if required, and are complying with the SWPPP.

2.3.2. Permittee(s) with day-to-day operational control (contractor – secondary permittee)

Permittee(s) with <u>day-to-day operational control</u> of those activities at a project which are necessary to ensure compliance with the <u>SWPPP</u> for the site or other permit conditions (e.g., general contractor, utilities contractors, sub-contractors, erosion control contractors, hired commercial builders) must:

- a) Ensure that the SWPPP for portions of the project where they are operators meets the minimum requirements of part 3 below (SWPPP Requirements) and identifies the parties responsible for implementation of control measures identified in the plan;
- b) Ensure that the SWPPP indicates areas of the project where they have operational control over day-to-day activities;
- c) Ensure that measures in the SWPPP are adequate to prevent erosion and control any sediment that may result from their earth disturbing activity;
- d) Permittees with operational control over only a <u>portion</u> of a larger construction project are responsible for compliance with all applicable terms and conditions of this permit as it relates to their activities on their portion of the construction site. This includes, but is not limited to, implementation of <u>Best Management Practices (BMPs)</u> and other controls required by the <u>SWPPP</u>. Permittees shall ensure either directly or through coordination with other permittees, that their activities do not render another person's pollution control ineffective. All permittees must implement their portions of a comprehensive <u>SWPPP</u>.

2.4. NOI Submittal

2.4.1. Existing site

An operator presently permitted under the 2005 construction general permit shall be granted coverage under this new general permit. There will be no additional fees associated with an extension of coverage for existing sites under the new permit. The division may, at its discretion, require permittees to confirm their intent to be covered under this new general permit following its effective date through submission of an updated NOI. Should the confirmation be required and is not received, coverage under the new general permit will be terminated. Should a site with terminated coverage be unstable or construction continues, a new NOI, SWPPP and an appropriate fee must be submitted.

2.4.2. Application for new permit coverage

Except as provided in section 2.4.3 below, operators must submit a complete NOI, SWPPP and an appropriate fee in accordance with the requirements described in subpart 1.4 above. The complete application should be submitted at least 30 days prior to commencement of construction activities. The permittee is authorized to discharge stormwater associated with construction activity as of the effective date listed on the NOC. The land disturbing activities shall not start until a NOC is prepared and written approval by the division staff is obtained according to subpart 1.5 above.

2.4.3. New operator

For stormwater discharges from construction sites or portions of the sites where the operator changes (new owner), or projects where an operator is added (new contractor) after the initial NOI and comprehensive SWPPP have been submitted, the supplemental (submitted by a new contractor) or additional (submitted by a new owner) NOI should be submitted as soon as practicable, and always before the new operator commences work at the site. The supplemental NOI must reference the project name and tracking number assigned to the primary permittee's NOI.

If the site under the control of the new owner is inactive and all areas disturbed are completely stabilized, the NOI may not need to be submitted immediately upon assuming operational control. However, the division should be notified if a new operator obtains operational control at a site, but commencement of construction under the direction of the operator at the site is going to be delayed.

If upon the sale or transfer of the site's ownership does not change the signatory requirements for the NOI (see section 7.7.1 below), but the site's owner or developer's company name has changed, a new, updated NOI should be submitted to the division within 30 days of the name change. If the new operator agrees to comply with an existing comprehensive SWPPP already implemented at the site, a copy of the supplemental or modified SWPPP does not have to be submitted with the NOI. There will be no additional fees associated with the sale or transfer of ownership for existing permitted sites.

If the transfer of ownership is due to foreclosure or a permittee filing for bankruptcy proceedings, the new owner (including but not limited to a lending institution) must obtain permit coverage if the property is inactive, but is not stabilized sufficiently. If the property is sufficiently stabilized permit coverage may not be necessary, unless and until construction activity at the site resumes.

2.4.4. Late NOIs

Dischargers are not prohibited from submitting late NOIs. When a late NOI is submitted, and if the division authorizes coverage under this permit, such authorization is only for future discharges; any prior, unpermitted, discharges or permit noncompliances are subject to penalties as described in section 7.1.2 below.

2.5. Who Must Sign the NOI?

All construction site operators as defined in subsection 2.2 above (*Typical Construction Site Operators*) must sign the NOI form. Signatory requirements for a NOI are described in section 7.7.1 below. All signatures must be original. An NOI that does not bear an original signature will be deemed incomplete. The division recommends that signatures be in blue ink.

2.6. NOI Form

2.6.1. Contents of the NOI form

NOI for construction projects shall be submitted on the form provided in Appendix A of this permit, or on a copy thereof. This form and its instructions set forth the required content of the NOI. The NOI form must be filled in completely. If sections of the NOI are left blank, a narrative explaining the omission must be provided as an attachment.

Owners, developers and all contractors that meet the definition of the operator in subsection 2.2 above (*Typical Construction Site Operators*) shall apply for permit coverage on the same NOI, insofar as possible. The NOI is designed for more than one contractor (secondary permittee). The division may accept separate NOI forms from different operators for the same construction site when warranted.

After permit coverage has been granted to the primary permittee, any subsequent NOI submittals must include the site's previously assigned permit tracking number and the project name. The comprehensive site-specific SWPPP shall be prepared in accordance with the requirements of part 3 below, and must be submitted with the NOI unless the NOI being submitted is to only add a contractor (secondary permittee) to an existing coverage.

2.6.2. Construction site map

An excerpt (8 ½" by 11" or 11" by 17") from the appropriate 7.5 minute <u>United States</u> <u>Geological Survey</u> (USGS) topographic map, with the proposed construction site centered, must be included with the NOI. The entire proposed construction area must be clearly identified (outlined) on this map. The total area to be disturbed (in acres) should be included on the map. The map should outline the boundaries of projects, developments and the construction site in relation to major roads, streams or other landmarks. All outfalls where runoff will leave the property should be identified. Stream(s) receiving the discharge, and storm sewer system(s)

conveying the discharge from all site outfalls should be clearly identified and marked on the map. The map should also list and indicate the location of EPSCs that will be used at the construction site. NOIs for linear projects must specify the location of each end of the construction area and all areas to be disturbed. Commercial builders that develop separate SWPPPs that cover only their portion of the project shall also submit a site or plat map that clearly indicates the lots which they purchased and for which they are applying for permit coverage and the location of EPSCs that will be used at each lot.

2.6.3. <u>Application completeness</u>

Based on a review of the NOI or other available information, the division shall:

- 1. prepare a notice of coverage (NOC) for the construction site (see subpart 1.5 above); or
- 2. prepare a deficiency letter stating additional information must be provided before the NOC can be issued; or
- 3. deny coverage under this general permit and require the discharger to obtain coverage under an individual NPDES permit (see subpart 7.12 below).

2.7. Where to Submit the NOI, SWPPP and Permitting Fee?

The applicant shall submit the NOI, SWPPP and permitting fee to the appropriate TDEC Environmental Field Office (EFO) for the county(ies) where the construction activity is located and where stormwater discharges enters waters of the state. If a site straddles a county line of counties that are in areas of different EFOs, the operators shall send NOIs to each EFO. The permitting fee should be submitted to the EFO that provides coverage for the majority of the proposed construction activity.

A list of counties and the corresponding EFOs is provided in subpart 2.8 below. The division's Nashville Central Office will serve as a processing office for NOIs submitted by federal or state agencies (including, but not limited to the Tennessee Department of Transportation (TDOT), Tennessee Valley Authority (TVA) and the local MS4 programs).

2.8. List of the TDEC Environmental Field Offices (EFOs) and Corresponding Counties

EFO Name	List of Counties
<u>Chattanooga</u>	Bledsoe, Bradley, Grundy, Hamilton, Marion, McMinn, Meigs, Polk, Rhea, Sequatchie
<u>Columbia</u>	Bedford, Coffee, Franklin, Giles, Hickman, Lawrence, Lewis, Lincoln, Marshall, Maury,
	Moore, Perry, Wayne
Cookeville	Cannon, Clay, Cumberland, De Kalb, Fentress, Jackson, Macon, Overton, Pickett,
	Putnam, Smith, Van Buren, Warren, White
<u>Jackson</u>	Benton, Carroll, Chester, Crockett, Decatur, Dyer, Gibson, Hardeman, Hardin,
	Haywood, Henderson, Henry, Lake, Lauderdale, Madison, McNairy, Obion, Weakley
Johnson City	Carter, Greene, Hancock, Hawkins, Johnson, Sullivan, Unicoi, Washington
<u>Knoxville</u>	Anderson, Blount, Campbell, Claiborne, Cocke, Grainger, Hamblen, Jefferson, Knox,
	Loudon, Monroe, Morgan, Roane, Scott, Sevier, Union
<u>Memphis</u>	Fayette, Shelby, Tipton
<u>Nashville</u>	Cheatham, Davidson, Dickson, Houston, Humphreys, Montgomery, Robertson,
	Rutherford, Stewart, Sumner, Trousdale, Williamson, Wilson

TDEC may be reached by telephone at the toll-free number 1-888-891-8332 (TDEC). Local EFOs may be reached directly when calling this number from the construction site, using a land line.

3. STORMWATER POLLUTION PREVENTION PLAN (SWPPP) REQUIREMENTS

3.1. The General Purpose of the SWPPP

A comprehensive SWPPP must be prepared and submitted along with the NOI as required in section 1.4.2 above. The primary permittee must implement the SWPPP as written from commencement of construction activity until final stabilization is complete, or until the permittee does not have design or operational control of any portion of the construction site. Requirements for termination of site coverage are provided in part 8 below.

A site-specific SWPPP must be developed for each construction project or site covered by this permit. The design, inspection and maintenance of Best Management Practices (BMPs) described in SWPPP must be prepared in accordance with good engineering practices. At a minimum, BMPs shall be consistent with the requirements and recommendations contained in the current edition of the Tennessee Erosion and Sediment Control Handbook (the handbook). The handbook is designed to provide information to planners, developers, engineers, and contractors on the proper selection, installation, and maintenance of BMPs. This permit allows the use of innovative or alternative BMPs, whose performance has been documented to be equivalent or superior to conventional BMPs as certified by the SWPPP designer.

Once a definable area has been finally stabilized, the permittee may identify this area on the site-specific SWPPP. No further SWPPP or inspection requirements apply to that portion of the site (e.g., earth-disturbing activities around one of three buildings in a complex are done and the area is finally stabilized, one mile of a roadway or pipeline project is done and finally stabilized, etc).

For more effective coordination of BMPs a cooperative effort by the different operators at a site to prepare and participate in a comprehensive SWPPP is expected. Primary permittees at a site may develop separate SWPPPs that cover only their portion of the project. In instances where there is more than one SWPPP for a site, the permittees must ensure the stormwater discharge controls and other measures are compatible with one another and do not prevent another operator from complying with permit conditions. The comprehensive SWPPP developed and submitted by the primary permittee must assign responsibilities to subsequent (secondary) permittees and coordinate all BMPs at the construction site. Assignment and coordination can be done by name or by job title.

3.1.1. Registered engineer or landscape architect requirement

The narrative portion of the SWPPP may be prepared by an individual that has a working knowledge of erosion prevention and sediment controls, such as a Certified Professional in Erosion and Sediment Control (CPESC) or a person that successfully completed the "Level II Design Principles for Erosion Prevention and Sediment Control for Construction Sites" course. Plans and specifications for any building or structure, including the design of sediment basins or other sediment controls involving structural, hydraulic, hydrologic or other engineering calculations shall be prepared by a licensed professional engineer or landscape architect and

stamped and certified in accordance with the <u>Tennessee Code Annotated</u>, Title 62, Chapter 2 (see part 10 below) and the rules of the <u>Tennessee Board of Architectural and Engineering Examiners</u>. Engineering design of sediment basins and other sediment controls must be included in <u>SWPPPs</u> for construction sites involving drainage to an outfall totaling 10 or more acres (see subsection 3.5.3.3 below) or 5 or more acres if draining to an impaired or exceptional quality waters (see subsection 5.4.1 below).

3.1.2. Site Assessment

Quality assurance of erosion prevention and sediment controls shall be done by performing site assessment at a construction site. The site assessment shall be conducted at each outfall involving drainage totaling 10 or more acres (see subsection 3.5.3.3 below) or 5 or more acres if draining to an impaired or exceptional quality waters (see subsection 5.4.1 below), within a month of construction commencing at each portion of the site that drains the qualifying acreage of such portion of the site. The site assessment shall be performed by individuals with following qualifications:

- a licensed professional engineer or landscape architect;
- a Certified Professional in Erosion and Sediment Control (CPESC) or
- a person that successfully completed the "<u>Level II Design Principles for Erosion</u> Prevention and Sediment Control for Construction Sites" course.

As a minimum, site assessment should be performed to verify the installation, functionality and performance of the EPSC measures described in the SWPPP. The site assessment should be performed with the inspector (as defined in part 10 below – Definitions), and should include a review and update (if applicable) of the SWPPP. Modifications of plans and specifications for any building or structure, including the design of sediment basins or other sediment controls involving structural, hydraulic, hydrologic or other engineering calculations shall be prepared by a licensed professional engineer or landscape architect and stamped and certified in accordance with the Tennessee Code Annotated, Title 62, Chapter 2 (see part 10 below) and the rules of the Tennessee Board of Architectural and Engineering Examiners.

The site assessment findings shall be documented and the documentation kept with the SWPPP at the site. At a minimum, the documentation shall include information included in the inspection form provided in Appendix C of this permit. The documentation must contain the printed name and signature of the individual performing the site assessment and the following certification:

"I certify under penalty of law that this report and all attachments are, to the best of my knowledge and belief, true, accurate, and complete. I am aware that there are significant penalties for submitting false information, including the possibility of fine and imprisonment for knowing violations."

The site assessment can take the place of one of the twice weekly inspections requirement from subsection 3.5.8.2 below.

The division may require additional site assessment(s) to be performed if site inspection by division's personnel reveals site conditions that have potential of causing pollution to the waters of the state.

3.2. SWPPP Preparation and Compliance

3.2.1. Existing site

Operator(s) of an existing site presently permitted under the division's previous construction general permit shall maintain full compliance with the current SWPPP. The current SWPPP should be modified, if necessary, to meet requirements of this new general permit, and the SWPPP changes implemented no later than 12 months following the new permit effective date (Error! Reference source not found.), excluding the buffer zone requirements as stated in section 4.1.2 below. The permittee shall make the updated SWPPP available for the division's review upon request.

3.2.2. New site

For construction stormwater discharges not authorized under an NPDES permit as of the effective date of this permit, a SWPPP that meets the requirements of subpart 3.5 below of this permit shall be prepared and submitted along with the NOI and an appropriate fee for coverage under this permit.

3.3. Signature Requirements, Plan Review and Making Plans Available

3.3.1. Signature Requirements for a SWPPP

The SWPPP shall be signed by the operator(s) in accordance with subpart 7.7 below, and if applicable, certified according to requirements in section 3.1.1 above. All signatures must be original. A SWPPP that does not bear an original signature will be deemed incomplete. The division recommends that signatures be in blue ink.

3.3.2. <u>SWPPP Review</u>

The permittee shall make updated plans and inspection reports available upon request to the director, local agency approving erosion prevention and sediment control plan, grading plans, land disturbance plans, or stormwater management plans, or the operator of an MS4.

3.3.3. Making plans available

A copy of the SWPPP shall be retained on-site at the location which generates the stormwater discharge in accordance with part 6 below of this permit. If the site is inactive or does not have an onsite location adequate to store the SWPPP, the location of the SWPPP, along with a contact phone number, shall be posted on-site. If the SWPPP is located offsite, reasonable local access to the plan, during normal working hours, must be provided.

3.4. Keeping Plans Current

3.4.1. **SWPPP** modifications

The permittee must modify and update the SWPPP if any of the following are met:

- a) whenever there is a change in the scope of the project, which would be expected to have a significant effect on the discharge of pollutants to the waters of the state and which has not otherwise been addressed in the SWPPP. If applicable, the SWPPP must be modified or updated whenever there is a change in chemical treatment methods, including the use of different treatment chemical, different dosage or application rate, or different area of application;
- b) whenever inspections or investigations by site operators, local, state or federal officials indicate the SWPPP is proving ineffective in eliminating or significantly minimizing pollutants from sources identified under section 3.5.2 below of this permit, or is otherwise not achieving the general objectives of controlling pollutants in stormwater discharges associated with construction activity. Where local, state or federal officials determine that the SWPPP is ineffective in eliminating or significantly minimizing pollutant sources, a copy of any correspondence to that effect must be retained in the SWPPP;
- c) to identify any new operator (typically contractor and/or subcontractor) as needed to reflect operational or design control that will implement a measure of the SWPPP (see subparts 2.1 and 2.2 above for further description of which operators must be identified);
 and
- d) to include measures necessary to prevent a negative impact to legally protected state or federally listed fauna or flora (or species proposed for such protection – see subpart 1.3 above). Amendments to the SWPPP may be reviewed by the division, a local MS4, the EPA or an authorized regulatory agency; and
- e) a TMDL is developed for the receiving waters for a pollutant of concern (siltation and/or habitat alteration).

3.5. Components of the SWPPP

The SWPPP shall include the following items, as described in sections 3.5.1 to 3.5.10 below: site description, description of stormwater runoff controls, erosion prevention and sediment controls, stormwater management, description of other items needing control, approved local government sediment and erosion control requirements, maintenance, inspections, pollution prevention measures for non-stormwater discharges, and documentation of permit eligibility related to Total Maximum Daily Loads (TMDL). The SWPPP must:

- a) identify all potential sources of pollution which are likely to affect the quality of stormwater discharges from the construction site;
- b) describe practices to be used to reduce pollutants in stormwater discharges from the construction site; and
- c) assure compliance with the terms and conditions of this permit.

3.5.1. <u>Site description</u>

Each plan shall provide a description of pollutant sources and other information as indicated below:

- a) a description of all construction activities at the site (not just grading and street construction);
- b) the intended sequence of major activities which disturb soils for major portions of the site (e.g., grubbing, excavation, grading, utilities and infrastructure installation, etc.);
- c) estimates of the total area of the site and the total area that is expected to be disturbed by excavation, grading, filling, or other construction activities;
- d) a description of the topography of the site including an estimation of the percent slope and the variation in percent slope found on the site; such estimation should be on a basis of a drainage area serving each outfall, rather than an entire project;
- e) any data describing the soil (data may be referenced or summarized) and how the soil type will dictate the needed control measures and how the soil may affect the expected quality of runoff from the site;
- f) an estimate of the runoff coefficient of the site after construction activities are completed and how the runoff will be handled to prevent erosion at the permanent outfall and receiving stream, as well as the estimate of the percentage of impervious area before and after construction:
- g) an erosion prevention and sediment control plan of the site with the proposed construction area clearly outlined. The plan should indicate the boundaries of the permitted area, drainage patterns and approximate slopes anticipated after major grading activities, areas of soil disturbance, an outline of areas which are not to be disturbed, the location of major structural and nonstructural controls identified in the SWPPP, the location of areas where stabilization practices are expected to occur, surface waters including wetlands, sinkholes, and careful identification on the site plan of outfall points intended for coverage under the general permit for stormwater discharges from the site. The erosion control plan must meet requirements stated in section 3.5.2 below;
- h) a description of any discharge associated with industrial activity other than construction stormwater that originates on site and the location of that activity and its permit number;
- identification of any stream or wetland on or adjacent to the project, a description of any anticipated alteration of these waters and the permit number or the tracking number of the <u>Aquatic Resources Alteration Permit</u> (ARAP) or Section 401 Certification issued for the alteration;
- j) the name of the receiving water(s), and approximate size and location of affected wetland acreage at the site;
- k) if applicable, clearly identify and outline the buffer zones established to protect waters of the state located within the boundaries of the project;
- some construction projects, such as residential or commercial subdivisions and/or developments or industrial parks are subdivided. Subdivided lots are sometimes sold to new owners prior to completion of construction. The site-wide developer/owner must describe EPSC measures implemented at those lots. Once the property is sold, the new operator must obtain coverage under this permit;
- m) for projects of more than 50 acres, the construction phases must be described (see subsection 3.5.3.1 below); and
- n) if only a portion of the total acreage of the construction site is to be disturbed, then the protections employed to limit the disturbance must be discussed, i.e., caution fence, stream side buffer zones, etc. Limits of disturbance shall be clearly marked in the

SWPPP and areas to be undisturbed clearly marked in the field before construction activities begin.

3.5.2. <u>Description of stormwater runoff controls</u>

The SWPPP shall include a description of appropriate erosion prevention and sediment controls and other Best Management Practices (BMPs) that will be implemented at the construction site. The SWPPP must clearly describe each major activity which disturbs soils for major portions of the site (e.g., grubbing, excavation, grading, utilities and infrastructure installation, etc.):

- a) appropriate control measures and the general timing for the measures to be implemented during construction activities; and
- b) which permittee is responsible for implementation of which controls.

The SWPPP must include erosion prevention and sediment control (EPSC) plans showing the approximate location of each control measure along with a description of the timing during the construction process for implementing each measure (e.g., prior to the start of earth disturbance, as the slopes are altered and after major grading is finished). The different stages of construction (initial/major grading, installation of infrastructure, final contours, etc.) and the erosion preventions and sediment control measures that will be utilized during each stage should be depicted on multiple plan sheets (see paragraphs below). Half sheets are acceptable. One sheet showing all EPSCs that will be used during the life of the multi-phase project implementing different EPSC controls at each stage will not be considered complete.

For site disturbances less than 5 acres, at least two separate EPSC plan sheets shall be developed. At least two stages shall be identified, with associated EPSC measures addressed. The plan stages shall be addressed separately in plan sheets, with each stage reflecting the conditions and EPSC measures necessary to manage stormwater runoff, erosion and sediment during the initial land disturbance (initial grading) and the conditions and EPSC measures necessary to manage stormwater, erosion and sediment at final grading.

For site disturbances more than 5 acres, at least 3 separate EPSC plan sheets shall be developed. Three stages shall be identified. The first plan sheet should reflect the conditions and EPSC measures necessary to manage stormwater runoff, during the initial land disturbance (initial grading). The second plan sheet shall reflect the conditions and the EPSC measures necessary to manage stormwater runoff from interim land disturbance activities. The third plan sheet shall reflect the conditions and EPSC measures necessary to manage stormwater runoff, erosion and sediment at final grading.

The description and implementation of controls shall address the following minimum components, as described in sections 3.5.3, 3.5.4 and 3.5.5 below. Additional controls may be necessary to comply with section 5.3.2 below.

3.5.3. <u>Erosion prevention and sediment controls</u>

3.5.3.1. General criteria and requirements

a) The construction-phase erosion prevention controls shall be designed to eliminate (or minimize if complete elimination is not possible) the dislodging and suspension of soil in

- water. Sediment controls shall be designed to retain mobilized sediment on site to the maximum extent practicable.
- b) The design, inspection and maintenance of Best Management Practices (BMPs) described in SWPPP must be prepared in accordance with good engineering practices and, at a minimum, shall be consistent with the requirements and recommendations contained in the current edition of the Tennessee Erosion and Sediment Control Handbook. In addition, all control measures must be properly selected, installed, and maintained in accordance with the manufacturer's specifications (where applicable). All control measures selected must be able to slow runoff so that rill and gully formation is prevented. When steep slopes and/or fine particle soils are present at the site, additional physical or chemical treatment of stormwater runoff may be required. Proposed physical and/or chemical treatment must be researched and applied according to the manufacturer's guidelines and fully described in the SWPPP. If periodic inspections or other information indicates a control has been used inappropriately, or incorrectly, the permittee must replace or modify the control for relevant site situations.
- c) If permanent or temporary vegetation is to be used as a control measure, then the timing of the planting of the vegetation cover must be discussed in the SWPPP. Planning for planting cover vegetation during winter months or dry months should be avoided.
- d) If sediment escapes the permitted area, off-site accumulations of sediment that have not reached a stream must be removed at a frequency sufficient to minimize offsite impacts (e.g., fugitive sediment that has escaped the construction site and has collected in a street must be removed so that it is not subsequently washed into storm sewers and streams by the next rain and/or so that it does not pose a safety hazard to users of public streets). Permittees shall not initiate remediation/restoration of a stream without consulting the division first. This permit does not authorize access to private property. Arrangements concerning removal of sediment on adjoining property must be settled by the permittee with the adjoining landowner.
- e) Sediment should be removed from sediment traps, silt fences, sedimentation ponds, and other sediment controls as recommended in the <u>Tennessee Erosion and Sediment Control Handbook</u>, and must be removed when design capacity has been reduced by 50%.
- f) Litter, construction debris, and construction chemicals exposed to stormwater shall be picked up prior to anticipated storm events or before being carried off of the site by wind (e.g., forecasted by local weather reports), or otherwise prevented from becoming a pollutant source for stormwater discharges (e.g., screening outfalls, daily pick-up, etc.). After use, materials used for erosion prevention and sediment control (such as silt fence) should be removed or otherwise prevented from becoming a pollutant source for stormwater discharges.
- g) Erodible material storage areas (including but not limited to overburden and stockpiles of soil etc.) and borrow pits used primarily for the permitted project and which are contiguous to the site are considered a part of the site and shall be identified on the NOI, addressed in the SWPPP and included in the fee calculation. TDOT projects shall be addressed in the Waste and Borrow Manual per the Statewide Stormwater Management Plan (SSWMP).
- h) Pre-construction vegetative ground cover shall not be destroyed, removed or disturbed more than 15 days prior to grading or earth moving unless the area is seeded and/or mulched or other temporary cover is installed.
- i) Clearing and grubbing must be held to the minimum necessary for grading and equipment operation. Existing vegetation at the site should be preserved to the maximum extent practicable.

- j) Construction must be sequenced to minimize the exposure time of graded or denuded areas.
- k) Construction phasing is required on all projects regardless of size as a major practice for minimizing erosion and limiting sedimentation. Construction must be phased to keep the total disturbed area less than 50 acres at any one time. Areas of the completed phase must be stabilized within 15 days (see subsection 3.5.3.2 below). No more than 50 acres of active soil disturbance is allowed at any time during the construction project. This includes off-site borrow or disposal areas that meet the conditions of section 1.2.2 above of this general permit.

The 50 acre limitation does not apply to linear construction projects (such as roadway, pipeline, and other infrastructure construction activities) if the following conditions are met:

- Where no one area of active soil disturbance is greater than 50 acres and the various areas of disturbance have distinct receiving waters; or
- Where contiguous disturbances amount to greater than 50 acres, but no one distinct water is receiving run off from more than 50 disturbed acres; or
- With the department's written concurrence, where more than 50 acres of disturbance is to occur and where one receiving water will receive run-off from more than 50 acres; or
- Where no one area of active soil disturbance is greater than 50 acres and the various areas of disturbance are more than 5 miles apart.

In order for a linear project to take advantage of the 50 acre rule exemption outlined in this paragraph, the contractor shall conduct monthly site assessments as described in section 3.1.2 above until the site is permanently stabilized.

- Erosion prevention and sediment control measures must be in place and functional before earth moving operations begin, and must be constructed and maintained throughout the construction period. Temporary measures may be removed at the beginning of the workday, but must be replaced at the end of the workday.
- m) The following records shall be maintained on or near site: the dates when major grading activities occur; the dates when construction activities temporarily or permanently cease on a portion of the site; the dates when stabilization measures are initiated; inspection records and rainfall records.
- n) Off-site vehicle tracking of sediments and the generation of dust shall be minimized. A stabilized construction access (a point of entrance/exit to a construction site) shall be described and implemented, as needed, to reduce the tracking of mud and dirt onto public roads by construction vehicles.
- o) Permittees shall maintain a rain gauge and daily rainfall records at the site, or use a reference site for a record of daily amount of precipitation.

3.5.3.2. Stabilization practices

The SWPPP shall include a description of interim and permanent stabilization practices, including site-specific scheduling of the implementation of the practices. Site plans should ensure that existing vegetation is preserved where attainable and that disturbed portions of the site are stabilized. Site plans should comply with buffer zone requirements (see sections 4.1.2

and 5.4.2 below), if applicable, in which construction activities, borrow and/or fill are prohibited. Stabilization practices may include: temporary seeding, permanent seeding, mulching, geotextiles, sod stabilization, vegetative buffer strips, protection of trees, preservation of mature vegetation, and other appropriate measures. Use of impervious surfaces for final stabilization in lieu of a permanent vegetative cover should be avoided where practicable. No stabilization, erosion prevention and sediment control measures are to be installed in a stream without obtaining a Section 404 permit and an <u>Aquatic Resources Alteration Permit</u> (ARAP), if such permits are required and appropriate.

Stabilization measures shall be initiated as soon as possible in portions of the site where construction activities have temporarily or permanently ceased. Temporary or permanent soil stabilization at the construction site (or a phase of the project) must be completed no later than 15 days after the construction activity in that portion of the site has temporarily or permanently ceased. In the following situations, temporary stabilization measures are not required:

- a) where the initiation of stabilization measures is precluded by snow cover or frozen ground conditions or adverse soggy ground conditions, stabilization measures shall be initiated as soon as practicable; or
- b) where construction activity on a portion of the site is temporarily ceased, and earth disturbing activities will be resumed within 15 days.

Steep slopes shall be temporarily stabilized not later than 7 days after construction activity on the slope has temporarily or permanently ceased.

Permanent stabilization with perennial vegetation (using native herbaceous and woody plants where practicable) or other permanently stable, non-eroding surface shall replace any temporary measures as soon as practicable. Unpacked gravel containing fines (silt and clay sized particles) or crusher runs will not be considered a non-eroding surface.

3.5.3.3. Structural practices

The SWPPP shall include a description of structural practices to divert flows from exposed soils, store flows or otherwise limit runoff and discharge of pollutants from exposed areas of the site. Such practices may include silt fences, earth dikes, drainage swales, sediment traps, check dams, subsurface drains, pipe slope drains, level spreaders, storm drain inlet protection, rock outlet protection, reinforced soil retaining systems, gabions, and temporary or permanent sediment basins. Structural controls shall not be placed in streams or wetlands except as authorized by a section 404 permit and/or Aquatic Resources Alteration Permit (ARAP).

Erosion prevention and sediment control measures must be prepared in accordance with good engineering practices and the latest edition of the <u>Tennessee Erosion and Sediment Control Handbook</u>. In addition, erosion prevention and sediment controls shall be designed to minimize erosion and maximize sediment removal resulting from a 2-year, 24-hour storm (the design storm – see part 10 below: "2-year and 5-year design storm depths and intensities"), as a minimum, either from total rainfall in the designated period or the equivalent intensity as specified on the following website http://hdsc.nws.noaa.gov/hdsc/pfds/orb/tn pfds.html. When clay and other fine particle soils are present at the construction site, chemical treatment may be used to minimize amount of sediment being discharged.

For an on-site outfall which receives drainage from 10 or more acres, a minimum sediment basin volume that will provide treatment for a calculated volume of runoff from a 2 year, 24 hour storm and runoff from each acre drained, or equivalent control measures as specified in the Tennessee Erosion and Sediment Control Handbook, shall be provided until final stabilization of the site. A drainage area of 10 or more acres includes both disturbed and undisturbed portions of the site or areas adjacent to the site, all draining through the common outfall. Where an equivalent control measure is substituted for a sediment retention basin, the equivalency must be justified to the division. Runoff from any undisturbed acreage should be diverted around the disturbed area and the sediment basin. Diverted runoff can be omitted from the volume calculation. Sediment storage expected from the disturbed areas must be included.

All calculations of drainage areas, runoff coefficients and basin volumes must be provided in the SWPPP. The discharge structure from a sediment basin must be designed to retain sediment during the lower flows. Muddy water to be pumped from excavation and work areas must be held in settling basins or filtered or chemically treated prior to its discharge into surface waters. Water must be discharged through a pipe, well-grassed or lined channel or other equivalent means so that the discharge does not cause erosion and sedimentation. Discharged water must not cause an objectionable color contrast with the receiving stream.

3.5.4. Stormwater management

The SWPPP shall include a description of any measures that will be installed during the construction process to control pollutants in stormwater discharges that will occur <u>after</u> construction operations have been completed.

For projects discharging to waters considered impaired by sediment or habitat alteration due to in-channel erosion, the SWPPP shall include a description of measures that will be installed during the construction process to control pollutants and any increase in the volume of stormwater discharges that will occur after construction operations have been completed. For steep slope sites, the SWPPP shall also include a description of measures that will be installed to dissipate the volume and energy of the stormwater runoff to pre-development levels.

This permit only addresses the installation of stormwater management measures, and not the ultimate operation and maintenance of such structures after the construction activities have been completed, the site has undergone final stabilization, and the permit coverage has been terminated. Permittees are only responsible for the installation and maintenance of stormwater management measures prior to final stabilization of the site, and are not responsible for maintenance after stormwater discharges associated with construction activity have been eliminated from the site. All permittees are encouraged to limit the amount of post construction runoff, if not required by local building regulations or local MS4 program requirements, in order to minimize in-stream channel erosion in the receiving stream.

Construction stormwater runoff management practices may include: stormwater detention structures (including ponds with a permanent pool); stormwater retention structures; flow attenuation by use of open vegetated swales and natural depressions; infiltration of runoff onsite; and sequential systems (which combine several practices).

Velocity dissipation devices shall be placed at discharge locations and along the length of any outfall channel to provide a non-erosive velocity flow from the structure to the receiving stream so that the natural physical and biological characteristics and functions of the stream are

maintained and protected (e.g., there should be no significant changes in the hydrological regime of the receiving water). The SWPPP shall include an explanation of the technical basis used to select the velocity dissipation devices to control pollution where flows exceed pre-development levels. The Tennessee Erosion and Sediment Control Handbook provides measures that can be incorporated into the design or implemented on site to decrease erosive velocities. An Aquatic Resources Alteration Permit (ARAP) may be required if such velocity dissipation devices installed would alter the receiving stream and/or its banks.

3.5.5. Other items needing control

- a) No solid materials, including building materials, shall be placed in waters of the state, except as authorized by a section 404 permit and/or <u>Aquatic Resources Alteration Permit</u> (ARAP)(see part 9 below).
- b) For installation of any waste disposal systems on site, or sanitary sewer or septic system, the SWPPP shall identify these systems and provide for the necessary EPSC controls. Permittees must also comply with applicable state and/or local waste disposal, sanitary sewer or septic system regulations for such systems to the extent these are located within the permitted area.
- c) The SWPPP shall include a description of construction and waste materials expected to be stored on-site. The SWPPP shall also include a description of controls used to reduce pollutants from materials stored on site, including storage practices to minimize exposure of the materials to stormwater, and spill prevention and response.
- d) A description of stormwater sources from areas other than construction and a description of controls and measures that will be implemented at those sites.
- e) A description of measures necessary to prevent "taking" of legally protected state or federal listed threatened or endangered aquatic fauna and/or critical habitat (if applicable). The permittee must describe and implement such measures to maintain eligibility for coverage under this permit.

3.5.6. Approved local government sediment and erosion control requirements

Permittees must comply with any additional erosion prevention, sediment controls and stormwater management measures required by a local municipality or permitted MS4 program.

3.5.7. Maintenance

The SWPPP shall describe procedures to ensure that vegetation, erosion and sediment control measures, buffer zones, and other protective measures identified in the site plan are kept in good and effective operating condition. Maintenance needs identified in inspections or by other means shall be accomplished before the next storm event, but in no case more than 7 days after the need is identified.

3.5.8. <u>Inspections</u>

3.5.8.1. Inspector training and certification

Inspectors performing the required twice weekly inspections must have an active certification by completing the "<u>Fundamentals of Erosion Prevention and Sediment Control Level I</u>" course. A copy of the certification or training record for inspector certification should be kept on site.

3.5.8.2. Schedule of inspections

- a) Inspections described in paragraphs b, c and d below, shall be performed at least twice every calendar week. Inspections shall be performed at least 72 hours apart. Where sites or portion(s) of construction sites have been temporarily stabilized, or runoff is unlikely due to winter conditions (e.g., site covered with snow or ice) or due to extreme drought, such inspection only has to be conducted once per month until thawing or precipitation results in runoff or construction activity resumes. Inspection requirements do not apply to definable areas that have been finally stabilized, as described in subpart 3.1 above. Written notification of the intent to change the inspection frequency and the justification for such request must be submitted to the local Environmental Field Office, or the division's Nashville Central Office for projects of the Tennessee Department of Transportation (TDOT) and the Tennessee Valley Authority (TVA). Should the division discover that monthly inspections of the site are not appropriate due to insufficient stabilization measures or otherwise, twice weekly inspections shall resume. The division may inspect the site to confirm or deny the notification to conduct monthly inspections.
- b) Qualified personnel, as defined in section 3.5.8.1 above (provided by the permittee or cooperatively by multiple permittees) shall inspect disturbed areas of the construction site that have not been finally stabilized, areas used for storage of materials that are exposed to precipitation, structural control measures, locations where vehicles enter or exit the site, and each outfall.
- c) Disturbed areas and areas used for storage of materials that are exposed to precipitation shall be inspected for evidence of, or the potential for, pollutants entering the site's drainage system. Erosion prevention and sediment control measures shall be observed to ensure that they are operating correctly.
- d) Outfall points (where discharges leave the site and/or enter waters of the state) shall be inspected to determine whether erosion prevention and sediment control measures are effective in preventing significant impacts to receiving waters. Where discharge locations are inaccessible, nearby downstream locations shall be inspected. Locations where vehicles enter or exit the site shall be inspected for evidence of offsite sediment tracking.
- e) Based on the results of the inspection, any inadequate control measures or control measures in disrepair shall be replaced or modified, or repaired as necessary, before the next rain event, but in no case more than 7 days after the need is identified.
- f) Based on the results of the inspection, the site description identified in the SWPPP in accordance with section 3.5.1 above and pollution prevention measures identified in the SWPPP in accordance with section 3.5.2 above shall be revised as appropriate, but in no case later than 7 days following the inspection. Such modifications shall provide for timely implementation of any changes to the SWPPP, but in no case later than 14 days following the inspection.
- g) All inspections shall be documented on the Construction Stormwater Inspection Certification form provided in Appendix C of this permit for all construction sites. An alternative inspection form may be used as long as the form contents and the inspection certification language are, at a minimum, equivalent to the division's form (Appendix C) and the permittee has obtained a written approval from the division to use the alternative form. Inspection documentation will be maintained on site and made available to the division upon request. Inspection reports must be submitted to the division within 10 days of the request. If the division requests the Construction Stormwater Inspection Certification form to be submitted, the submitted form must contain the printed name and

- signature of the trained certified inspector and the person who meets the signatory requirements of section 7.7.2 below of this permit.
- h) Trained certified inspectors shall complete inspection documentation to the best of their ability. Falsifying inspection records or other documentation or failure to complete inspection documentation shall result in a violation of this permit and any other applicable acts or rules.
- i) Subsequent operator(s) (primary permittees) who have obtained coverage under this permit should conduct twice weekly inspections, unless their portion(s) of the site has been temporarily stabilized, or runoff is unlikely due to winter conditions or due to extreme drought as stated in paragraph a) above. The primary permittee (such as a developer) is no longer required to conduct inspections of portions of the site that are covered by a subsequent primary permittee (such as a home builder).

3.5.9. Pollution prevention measures for non-stormwater discharges

Sources of non-stormwater listed in section 1.2.3 above of this permit that are combined with stormwater discharges associated with construction activity must be identified in the SWPPP. The plan shall identify and ensure the implementation of appropriate pollution prevention measures for the non-stormwater component(s) of the discharge. Any non-stormwater must be discharged through stable discharge structures. Estimated volume of the non-stormwater component(s) of the discharge must be included in the design of all impacted control measures.

3.5.10. Documentation of permit eligibility related to Total Maximum Daily Loads (TMDL)

The SWPPP must include documentation supporting a determination of permit eligibility with regard to waters that have an approved TMDL for a pollutant of concern, including:

- a) identification of whether the discharge is identified, either specifically or generally, in an approved TMDL and any associated wasteload allocations, site-specific requirements, and assumptions identified for the construction stormwater discharge;
- b) summaries of consultation with the division on consistency of SWPPP conditions with the approved TMDL, and
- c) measures taken to ensure that the discharge of TMDL identified pollutants from the site is consistent with the assumptions and requirements of the approved TMDL, including any specific wasteload allocation that has been established that would apply to the construction stormwater discharge.

4. CONSTRUCTION AND DEVELOPMENT EFFLUENT GUIDELINES

4.1. Non-Numeric Effluent Limitations

Any point source authorized by this general permit must achieve, at a minimum, the effluent limitations representing the degree of effluent reduction attainable by application of best practicable control technology (BPT) currently available and is described in sections 4.1.1 through 4.1.7 below.

4.1.1. Erosion Prevention and Sediment Controls

Design, install and maintain effective erosion prevention and sediment controls to minimize the discharge of pollutants. At a minimum, such controls must be designed, installed and maintained to:

- (1) Control stormwater volume and velocity within the site to minimize soil erosion;
- (2) Control stormwater discharges, including both peak flow rates and total stormwater volume, to minimize erosion at outlets and to minimize downstream channel and streambank erosion;
- (3) Minimize the amount of soil exposed during construction activity;
- (4) Minimize the disturbance of steep slopes;
- (5) Eliminate (or minimize if complete elimination is not possible) sediment discharges from the site. The design, installation and maintenance of erosion prevention and sediment controls must address factors such as the design storm (see sub-section 3.5.3.3 above) and soil characteristics, including the range of soil particle sizes expected to be present on the site;
- (6) Provide and maintain natural buffers around surface waters, direct stormwater to vegetated areas to increase sediment removal and maximize stormwater infiltration, unless infeasible (see section 4.1.2 below); and
- (7) Minimize soil compaction and, unless infeasible, preserve topsoil.

4.1.2. Buffer zone requirements

Buffer zone requirements in this section apply to all streams adjacent to construction sites, with an exception for streams designated as impaired or Exceptional Tennessee waters (see section 5.4.2 below). A 30-foot natural riparian buffer zone adjacent to all streams at the construction site shall be preserved, to the maximum extent practicable, during construction activities at the site. The water quality buffer zone is required to protect waters of the state (e.g., perennial and intermittent streams, rivers, lakes, wetlands) located within or immediately adjacent to the boundaries of the project, as identified using methodology from Standard Operating Procedures for Hydrologic Determinations (see rules to implement a certification program for Qualified Hydrologic Professionals, TN Rules Chapter 0400-40-17). Buffer zones are not primary sediment control measures and should not be relied on as such. Rehabilitation and enhancement of a natural buffer zone is allowed, if necessary, for improvement of its effectiveness of protection of the waters of the state. The buffer zone requirement only applies to new construction sites, as described in section 2.4.2 above.

The riparian buffer zone should be preserved between the top of stream bank and the disturbed construction area. The 30-feet criterion for the width of the buffer zone can be established on an average width basis at a project, as long as the minimum width of the buffer zone is more than 15 feet at any measured location.

Every attempt should be made for construction activities not to take place within the buffer zone. BMPs providing equivalent protection to a receiving stream as a natural riparian zone may be used at a construction site. Such equivalent BMPs shall be designed to be as effective in protecting the receiving stream from effects of stormwater runoff as a natural riparian zone. A justification for use and a design of equivalent BMPs shall be included in the SWPPP. Such equivalent BMPs are expected to be routinely used at construction projects typically located adjacent to surface waters. These projects include, but are not limited to: sewer line construction,

roadway construction, utility line or equipment installation, greenway construction, construction of a permanent outfall or a velocity dissipating structure, etc.

This requirement does not apply to any valid <u>Aquatic Resources Alteration Permit</u> (ARAP), or equivalent permits issued by federal authorities. Additional <u>buffer zone</u> requirements may be established by the local <u>MS4</u> program.

4.1.2.1. Buffer zone exemption based on existing uses

Buffer zones as described in section 4.1.2 above shall not be required to portions of the buffer where certain land uses exist and are to remain in place according to the following:

- A use shall be considered existing if it was present within the buffer zone as of the date of
 the Notice of Intent for coverage under the CGP. Existing uses shall include, but not be
 limited to, buildings, parking lots, roadways, utility lines and on-site sanitary sewage
 systems. Only the portion of the buffer zone that contains the footprint of the existing land
 use is exempt from buffer zones. Activities necessary to maintain uses are allowed provided
 that no additional vegetation is removed from the buffer zone.
- 2. If an area with an existing land use is proposed to be converted to another use or the impervious surfaces located within the buffer area are being removed buffer zone requirements shall apply.

4.1.2.2. Pre-Approved Sites

Construction activity at sites that have been pre-approved before February 1, 2010, are exempt from the buffer requirements of section 4.1.2 above. Evidence of pre-approval for highway projects shall be a final right-of-way plan and for other construction projects, the final design drawings with attached dated, written approval by the local, state or federal agency with authority to approve such design drawings for construction.

4.1.3. <u>Soil stabilization</u>

Stabilization of disturbed areas must, at a minimum, be initiated immediately whenever any clearing, grading, excavating or other earth disturbing activities have temporarily or permanently ceased on any portion of the site, and will not resume for a period exceeding 14 calendar days. Soil stabilization (temporary or permanent) of those of disturbed areas must be completed as soon as possible, but not later than 14 days after the construction activity in that portion of the site has temporarily or permanently ceased. In arid, semiarid, and drought-stricken areas where initiating vegetative stabilization measures immediately is infeasible, alternative stabilization measures (such as, but not limited to: properly anchored mulch, soil binders, matting) must be employed.

4.1.4. Dewatering

Discharges from dewatering activities, including discharges from dewatering of trenches and excavations, are prohibited unless managed by appropriate controls. Appropriate controls include, but are not limited to: weir tank, dewatering tank, gravity bag filter, sand media particulate filter, pressurized bag filter, cartridge filter or other control units providing the level of treatment necessary to comply with permit requirements.

4.1.5. Pollution prevention measures

The permittee must design, install, implement, and maintain effective pollution prevention measures to minimize the discharge of pollutants. At a minimum, such measures must be designed, installed, implemented and maintained to:

- (1) Minimize the discharge of pollutants from equipment and vehicle washing, wheel wash water, and other wash waters. Wash waters must be treated in a sediment basin or alternative control that provides equivalent or better treatment prior to discharge;
- (2) Minimize the exposure of building materials, building products, construction wastes, trash, landscape materials, fertilizers, pesticides, herbicides, detergents, sanitary waste and other materials present on the site to precipitation and to stormwater; and
- (3) Minimize the discharge of pollutants from spills and leaks and implement chemical spill and leak prevention and response procedures.

4.1.6. Prohibited discharges

The following discharges are prohibited:

- (1) Wastewater from washout of concrete, unless managed by an appropriate control;
- (2) Wastewater from washout and cleanout of stucco, paint, form release oils, curing compounds and other construction materials;
- (3) Fuels, oils, or other pollutants used in vehicle and equipment operation and maintenance; and
- (4) Soaps or solvents used in vehicle and equipment washing.

4.1.7. <u>Surface outlets</u>

When discharging from basins and impoundments, utilize outlet structures that only withdraw water from near the surface of the basin or impoundment, unless infeasible.

5. SPECIAL CONDITIONS, MANAGEMENT PRACTICES, AND OTHER NON-NUMERIC LIMITATIONS

5.1. Releases in Excess of Reportable Quantities

The discharge of hazardous substances or oil in the stormwater discharge(s) from a facility shall be prevented or minimized in accordance with the applicable stormwater pollution prevention plan for the facility. This permit does not relieve the permittee of the reporting requirements of 40 CFR 117 and 40 CFR 302. Where a release containing a hazardous substance in an amount

equal to or in excess of a reportable quantity established under either 40 CFR 117 or 40 CFR 302 occurs during a 24 hour period:

- a) the permittee is required to notify the National Response Center (NRC) (800-424-8802) and the Tennessee Emergency Management Agency (emergencies: 800-262-3300; non-emergencies: 800-262-3400) in accordance with the requirements of 40 CFR 117 or 40 CFR 302 as soon as he or she has knowledge of the discharge;
- b) the permittee shall submit, within 14 days of knowledge of the release, a written description of: the release (including the type and estimate of the amount of material released), the date that such release occurred, the circumstances leading to the release, what actions were taken to mitigate effects of the release, and steps to be taken to minimize the chance of future occurrences, to the appropriate Environmental Field Office (see subpart 2.8 above); and
- c) the SWPPP required under part 3 above of this permit must be updated within 14 days of knowledge of the release: to provide a description of the release, the circumstances leading to the release, and the date of the release. This can be accomplished by including a copy of a written description of the release as described in the paragraph b) above. In addition, the SWPPP must be reviewed to identify measures to prevent the reoccurrence of such releases and to respond to such releases, and the plan must be modified where appropriate.

5.2. Spills

This permit does not authorize the discharge of hazardous substances or oil resulting from an onsite spill.

5.3. Discharge Compliance with State Water Quality Standards

5.3.1. <u>Violation of Water Quality Standards</u>

This permit does not authorize stormwater or other discharges that would result in a violation of a state water quality standard (the TDEC Rules, Chapters 1200-4-3, 1200-4-4). Such discharges constitute a violation of this permit.

Where a discharge is already authorized under this permit and the division determines the discharge to cause or contribute to the violation of applicable state water quality standards, the division will notify the operator of such violation(s). The permittee shall take all necessary actions to ensure future discharges do not cause or contribute to the violation of a water quality standard and shall document these actions in the SWPPP.

5.3.2. Discharge quality

- a) The construction activity shall be carried out in such a manner that will prevent violations of water quality criteria as stated in the TDEC Rules, <u>Chapter 1200-4-3-.03</u>. This includes but is not limited to the prevention of any discharge that causes a condition in which visible solids, bottom deposits, or turbidity impairs the usefulness of waters of the state for any of the uses designated for that water body by TDEC Rules, <u>Chapter 1200-4-4</u>. Construction activity carried out in the manner required by this permit shall be considered compliance with the TDEC Rules, <u>Chapter 1200-4-3-.03</u>.
- b) There shall be no distinctly visible floating scum, oil or other matter contained in the stormwater discharge.
- c) The stormwater discharge must not cause an objectionable color contrast in the receiving stream.
- d) The stormwater discharge must result in no materials in concentrations sufficient to be hazardous or otherwise detrimental to humans, livestock, wildlife, plant life, or fish and aquatic life in the receiving stream. This provision includes species covered under subpart 1.3 above.

5.4. Discharges into Impaired or Exceptional Tennessee Waters

5.4.1. Additional SWPPP/BMP Requirements for discharges into impaired or exceptional TN Waters

Discharges that would add loadings of a pollutant that is identified as causing or contributing to an impairment of a water body on the list of impaired waters, or which would cause degradation to waters designated by TDEC as Exceptional Tennessee waters are <u>not</u> authorized by this permit (see subpart 1.3 above). To be eligible to obtain and maintain coverage under this permit, the operator must satisfy, at a minimum, the following additional requirements for discharges into waters impaired by siltation (or discharges upstream of such waters and because of the proximity to the impaired segment and the nature of the discharge is likely to contribute pollutants of concern in amounts measurable in the impaired segment that may affect the impaired waters) and for discharges to waters identified by TDEC as Exceptional Tennessee waters (or discharges upstream of such waters and because of the proximity to the exceptional segment and the nature of the discharge is likely to contribute pollutants of concern in amounts measurable in the exceptional segment that may affect the Exceptional Tennessee waters):

- a) The SWPPP must certify that erosion prevention and sediment controls used at the site are designed to control storm runoff generated by a 5-year, 24-hour storm event (the design storm see part 10 below: "2-year and 5-year design storm depths and intensities"), as a minimum, either from total rainfall in the designated period or the equivalent intensity as specified on the following website http://hdsc.nws.noaa.gov/hdsc/pfds/orb/tn_pfds.html. When clay and other fine particle soils are found on sites, additional physical or chemical treatment of stormwater runoff may be used.
- b) The SWPPP must be prepared by a person who, at a minimum, has completed the department's <u>Level II Design Principles for Erosion Prevention and Sediment Control for Construction Sites</u> course. This requirement goes in effect 24 months following the new permit effective date. A copy of the certification or training record for inspector certification should be included with the SWPPP.

- c) The permittee shall perform inspections described in section 3.5.8 above at least twice every calendar week. Inspections shall be performed at least 72 hours apart.
- d) The permittee must certify on the form provided in Appendix C of this permit whether or not all planned and designed erosion prevention and sediment controls are installed and in working order. The form must contain the printed name and signature of the inspector and the certification must be executed by a person who meets the signatory requirements of section 7.7.2 below of this permit. The record of inspections must be kept at the construction site with a copy of the SWPPP. For record retention requirements, see part 6 below
- e) In the event the division finds that a discharger is complying with the SWPPP, but contributing to the impairment of receiving stream, then the discharger will be notified by the director in writing that the discharge is no longer eligible for coverage under the general permit. The permittee may update the SWPPP and implement the necessary changes designed to eliminate further impairment of the receiving stream. If the permittee does not implement the SWPPP changes within 7 days of receipt of notification, the permittee will be notified in writing that continued discharges must be covered by an individual permit (see subpart 7.12 below). To obtain the individual permit, the operator must file an individual permit application (EPA Forms 1 and 2F). The project must be stabilized immediately until the SWPPP is updated and the individual permit is issued. Only discharges from earth disturbing activities necessary for stabilization are authorized to continue until the individual permit is issued.
- f) For an on-site outfall in a drainage area of a total of 5 or more acres, a minimum temporary (or permanent) sediment basin volume that will provide treatment for a calculated volume of runoff from a 5 year, 24 hour storm and runoff from each acre drained, or equivalent control measures as specified in the Tennessee Erosion and Sediment Control Handbook, shall be provided until final stabilization of the site. A drainage area of 5 or more acres includes both disturbed and undisturbed portions of the site or areas adjacent to the site, all draining through the common outfall. Where an equivalent control measure is substituted for a sediment retention basin, the equivalency must be justified. Runoff from any undisturbed acreage should be diverted around the disturbed area and the sediment basin and, if so, can be omitted from the volume calculation. Sediment storage expected from the disturbed areas must be included and a marker installed signifying a cleanout need.
- g) The director may require revisions to the SWPPP necessary to prevent a negative impact to legally protected state or federally listed aquatic fauna, their habitat, or the receiving waters.

5.4.2. <u>Buffer zone requirements for discharges into impaired or exceptional TN waters</u>

For sites that contain and/or are adjacent to a receiving stream designated as impaired or Exceptional Tennessee waters a 60-foot natural riparian buffer zone adjacent to the receiving stream shall be preserved, to the maximum extent practicable, during construction activities at the site. The water quality buffer zone is required to protect waters of the state (e.g., perennial and intermittent streams, rivers, lakes, wetlands) located within or immediately adjacent to the boundaries of the project, as identified using methodology from Standard Operating Procedures for Hydrologic Determinations (see rules to implement a certification program for Qualified Hydrologic Professionals , TN Rules Chapter 0400-40-17). Buffer zones are not primary sediment control measures and should not be relied on as such. Rehabilitation and enhancement of a natural buffer zone is allowed, if necessary, for improvement of its effectiveness of

protection of the waters of the state. The buffer zone requirement only applies to new construction sites, as described in section 2.4.2 above.

The natural buffer zone should be established between the top of stream bank and the disturbed construction area. The 60-feet criterion for the width of the buffer zone can be established on an average width basis at a project, as long as the minimum width of the buffer zone is more than 30 feet at any measured location.

Every attempt should be made for construction activities not to take place within the buffer zone. BMPs providing equivalent protection to a receiving stream as a natural riparian zone may be used at a construction site. Such equivalent BMPs shall be designed to be as effective in protecting the receiving stream from effects of stormwater runoff as a natural buffer zone. A justification for use and a design of equivalent BMPs shall be included in the SWPPP. Such equivalent BMPs are expected to be routinely used at construction projects typically located adjacent to surface waters. These projects include, but are not limited to: sewer line construction, roadway construction, utility line or equipment installation, greenway construction, construction of a permanent outfall or a velocity dissipating structure, etc.

This requirement does not apply to an area that is being altered under the authorization of a valid Aquatic Resources Alteration Permit (ARAP), or equivalent permits issued by federal authorities. Additional natural buffer zone requirements may be established by the local MS4 program.

5.4.2.1. Buffer zone exemption based on existing uses

Buffer zones as described in section 5.4.2 above shall not be required to portions of the buffer where certain land uses exist and are to remain in place according to the following:

- 1. A use shall be considered existing if it was present within the buffer zone as of the date of the Notice of Intent for coverage under the CGP. Existing uses shall include, but not be limited to, buildings, parking lots, roadways, utility lines and on-site sanitary sewage systems. Only the portion of the buffer zone that contains the footprint of the existing land use is exempt from buffer zones. Activities necessary to maintain uses are allowed provided that no additional vegetation is removed from the buffer zone.
- 2. If an area with an existing land use is proposed to be converted to another use or the impervious surfaces located within the buffer area are being removed buffer zone requirements shall apply.

5.4.3. Pre-Approved sites

Construction activity at sites that have been pre-approved before June 16, 2005, are exempt from the design storm requirements of section 5.4.1 a) and e) above and the buffer requirements of section 5.4.2 above. Evidence of pre-approval for highway projects shall be a final right-of-way plan and for other construction projects, the final design drawings with attached dated, written approval by the local, state or federal agency with authority to approve such design drawings for construction.

6. RETENTION, ACCESSIBILITY AND SUBMISSION OF RECORDS

6.1. Documents

The permittee shall retain copies of stormwater pollution prevention plans and all reports required by this permit, and records of all data used to complete the NOI and the NOT to be covered by this permit, for a period of at least three years from the date the notice of termination is submitted. This period may be extended by written request of the director.

6.2. Accessibility and Retention of Records

The permittee shall retain a copy of the SWPPP required by this permit (including a copy of the permit) at the construction site (or other local location accessible to the director and the public) from the date construction commences to the date of termination of permit coverage. Permittees with day-to-day operational control over pollution prevention plan implementation shall have a copy of the SWPPP available at a central location onsite for the use of all operators and those identified as having responsibilities under the plan whenever they are on the construction site. Once coverage is terminated, the permittee shall maintain a copy of all records for a period of three years.

6.2.1. Posting information at the construction site

The permittee shall post a notice near the main entrance of the construction site accessible to the public with the following information:

- a) a copy of the NOC with the NPDES permit tracking number for the construction project;
- b) name, company name, E-mail address (if available), telephone number and address of the project site owner/operator or a local contact person;
- c) a brief description of the project; and
- d) the location of the SWPPP (see section 3.3.3 above).

The notice must be maintained in a legible condition. If posting this information near a main entrance is infeasible due to safety concerns, or not accessible to the public, the notice shall be posted in a local public building. If the construction project is a linear construction project (e.g., pipeline, highway, etc.), the notice must be placed in a publicly accessible location near where construction is actively underway and moved as necessary. This permit does not provide the public with any right to trespass on a construction site for any reason, including inspection of a site. This permit does not require that permittees allow members of the public access to a construction site.

The permittee shall also retain following items/information in an appropriate location on-site:

- a) a rain gauge;
- b) a copy of twice weekly inspection reports;
- c) a documentation of quality assurance site assessments, if applicable (see section 3.1.2 above); and
- d) a copy of the site inspector's <u>Fundamentals of Erosion Prevention and Sediment Control</u> Level 1 certification.

6.3. Electronic Submission of NOIs, NOTs and Reports

If the division notifies dischargers (directly by mail or E-mail, by public notice, or by making information available on the world wide web) of electronic forms or other report options that become available at a later date (e.g., electronic submission of forms), the operators may take advantage of those options to satisfy the NOI, NOT and other report notification requirements.

7. STANDARD PERMIT CONDITIONS

7.1. Duty to Comply

7.1.1. Permittee's duty to comply

The permittee must comply with all conditions of this permit. Any permit noncompliance constitutes a violation of the Tennessee Water Quality Control Act (TWQCA) and is grounds for enforcement action; for permit termination, revocation and reissuance, or modification; or for denial of a permit renewal application.

7.1.2. Penalties for violations of permit conditions

Pursuant to <u>T.C.A.</u> § 69-3-115 of The Tennessee Water Quality Control Act of 1977, as amended:

- a) any person who violates an effluent standard or limitation or a water quality standard established under this part (T.C.A. § 69-3-101, et. seq.); violates the terms or conditions of this permit; fails to complete a filing requirement; fails to allow or perform an entry, inspection, monitoring or reporting requirement; violates a final determination or order of the board, panel or commissioner; or violates any other provision of this part or any rule or regulation promulgated by the board, is subject to a civil penalty of up to ten thousand dollars (\$10,000) per day for each day during which the act or omission continues or occurs;
- b) any person unlawfully polluting the waters of the state or violating or failing, neglecting, or refusing to comply with any of the provisions of this part (T.C.A. § 69-3-101, et. seq.) commits a Class C misdemeanor. Each day upon which such violation occurs constitutes a separate offense;
- c) any person who willfully and knowingly falsifies any records, information, plans, specifications, or other data required by the board or the commissioner, or who willfully and knowingly pollutes the waters of the state, or willfully fails, neglects or refuses to comply with any of the provisions of this part (T.C.A. § 69-3-101, et. seq.) commits a Class E felony and shall be punished by a fine of not more than twenty-five thousand dollars (\$25,000) or incarceration, or both.

7.1.3. <u>Civil and criminal liability</u>

Nothing in this permit shall be construed to relieve the discharger from civil or criminal penalties for noncompliance. Notwithstanding this permit, the discharger shall remain liable for any damages sustained by the State of Tennessee, including but not limited to fish kills and losses of aquatic life and/or wildlife, as a result of the discharge to any surface or subsurface waters. Additionally, notwithstanding this permit, it shall be the responsibility of the discharger to

conduct stormwater discharge activities in a manner such that public or private nuisances or health hazards will not be created. Furthermore, nothing in this permit shall be construed to preclude the State of Tennessee from any legal action or relieve the discharger from any responsibilities, liabilities, or penalties established pursuant to any applicable state law or the Federal Water Pollution Control Act.

7.1.4. Liability under state law

Nothing in this permit shall be construed to preclude the institution of any legal action or relieve the permittee from any responsibilities, liabilities, or penalties established pursuant to any applicable local, state or federal law.

7.2. Continuation of the Expired General Permit

Permittees shall maintain coverage under this general permit until a new general permit is issued. Permittees who choose not to maintain coverage under the expired general permit, or are required to obtain an individual permit, must submit an application (U.S. EPA NPDES Forms 1 and 2F and any other applicable forms) at least 180 days prior to expiration of this general permit. Permittees who are eligible and choose to be covered by the new general permit must submit an NOI by the date specified in that permit. Facilities that have not obtained coverage under this permit by the permit expiration date cannot become authorized to discharge under the continued permit.

Operator(s) of an existing site permitted under the division's 2005 construction general permit shall maintain full compliance with the existing SWPPP. The existing SWPPP should be modified, if necessary, to meet requirements of this new general permit, and the SWPPP changes implemented no later than 12 months following the new permit effective date. The permittee shall make the updated SWPPP available for the division's review upon request.

7.3. Need to Halt or Reduce Activity Not a Defense

It shall not be a defense for a permittee in an enforcement action that it would have been necessary to halt or reduce the permitted activity in order to maintain compliance with the conditions of this permit.

7.4. Duty to Mitigate

The permittee shall take all reasonable steps to minimize or prevent any discharge in violation of this permit that has a reasonable likelihood of adversely affecting human health or the environment.

7.5. Duty to Provide Information

The permittee shall furnish to the division or an authorized representative of the division, within a time specified by the division, any information that the division may request to determine compliance with this permit or other information relevant to the protection of the waters of the state. The permittee shall also furnish to the division, upon request, copies of records required to be kept by this permit.

7.6. Other Information

When the permittee becomes aware that he or she failed to submit any relevant facts or submitted incorrect information in the Notice of Intent or in any other report to the director, he or she shall promptly submit such facts or information.

7.7. Signatory Requirements

All Notices of Intent (NOIs), stormwater pollution prevention plans (SWPPPs), requests for termination of permit coverage (NOTs), Construction Stormwater Inspection Certifications, Construction Stormwater Monitoring Report forms, reports, certifications or information either submitted to the director or the operator of a large or medium municipal separate storm sewer system and/or any other information either submitted to the division, or that this permit requires be maintained by the permittee, shall be signed as described in sections 7.7.1 and 7.7.2 below and dated.

7.7.1. Signatory requirements for a Notice of Intent (NOI)³

NOI shall be signed as follows:

- a) For a corporation, by a responsible corporate officer. For the purpose of this section, a responsible corporate officer means:
 - (i) a president, secretary, treasurer, or vice-president of the corporation in charge of a principal business function, or any other person who performs similar policy or decision-making functions for the corporation, or
 - (ii) the manager of one or more manufacturing, production, or operating facilities, provided, the manager is authorized to make management decisions which govern the operation of the regulated site including having the explicit or implicit duty of making major capital investment recommendations, and initiating and directing other comprehensive measures to assure long term environmental compliance with environmental laws and regulations; the manager can ensure that the necessary systems are established or actions taken to gather complete and accurate information for permit application requirements; and where authority to sign documents has been assigned or delegated to the manager in accordance with corporate procedures.

NOTE: The division does not require specific assignments or delegations of authority to responsible corporate officers. The division will presume that these responsible corporate officers have the requisite authority to sign permit applications unless the corporation has notified the director to the contrary. Corporate procedures governing authority to sign permit applications may provide for assignment or delegation to applicable corporate positions rather than to specific individuals.

b) For a partnership or sole proprietorship, by a general partner or the proprietor, respectively.

³ As specified in 40 CFR 122.22(a)(1)-(3) [48 FR 14153, Apr. 1, 1983, as amended at 48 FR 39619, Sept. 1, 1983; 49 FR 38047, Sept. 29, 1984; 50 FR 6941, Feb. 19, 1985; 55 FR 48063, Nov. 16, 1990; 65 FR 30907, May 15, 2000]

- c) For a municipality, state, federal, or other public agency, by either a principal executive officer or ranking elected official. For purposes of this section, a principal executive officer of a Federal agency includes:
 - (i) the chief executive officer of the agency, or
 - (ii) a senior executive officer having responsibility for the overall operations of a principal geographic unit of the agency (e.g., Regional Administrators of EPA).

7.7.2. Signatory requirements for reports and other items

SWPPPs, Construction Stormwater Inspection Certification forms, reports, certifications or other information submittals required by the permit and other information requested by the division, including but not limited to Notice of Violation responses, shall be signed by a person described in section 7.7.1 above, or by a duly authorized representative of that person.

7.7.3. <u>Duly authorized representative</u>

For a purpose of satisfying signatory requirements for reports (see section 7.7.2 above), a person is a duly authorized representative only if:

- a) the authorization is made in writing by a person described in section 7.7.1 above;
- b) the authorization specifies either an individual or a position having responsibility for the overall operation of the regulated site or activity such as the position of plant manager, superintendent, position of equivalent responsibility, or an individual or position having overall responsibility for environmental matters for the company; a duly authorized representative may thus be either a named individual or any individual occupying a named position and,
- c) the written authorization is submitted to the director or an appropriate EFO (see section 2.8 above). The written authorization shall be a written document including the name of the newly authorized person and the contact information (title, mailing address, phone number, fax number and E-mail address) for the authorized person. The written authorization shall be signed by the newly authorized person accepting responsibility and by the person described in section 7.7.1 above delegating the authority.

7.7.4. Changes to authorization

If an authorization under sections 7.7.1 above or 7.7.3 above is no longer accurate because a different individual or position has responsibility as the primary or secondary permittee, but the company name (permittee name) remains the same, a new NOI and SWPPP certification shall be submitted to an appropriate EFO (see section 2.8 above) and signed by the new party who meets signatory authority satisfying the requirements of sections 7.7.1 above or 7.7.3 above . The NOI shall include the new individual's information (title, mailing address, phone number, fax number and E-mail address), the existing tracking number and the project name.

7.7.5. Signatory requirements for primary permittees

Primary permittees required to sign an NOI and SWPPP because they meet the definition of an operator (see subpart 2.2 above) shall sign the following certification statement on the NOI and SWPPP:

"I certify under penalty of law that this document and all attachments were prepared under my direction or supervision in accordance with a system designed to assure that qualified personnel properly gather and evaluate the information submitted. Based on my inquiry of the person or persons who manage the system, or those persons directly responsible for gathering the information, the information submitted is, to the best of my knowledge and belief, true, accurate, and complete. I am aware that there are significant penalties for submitting false information, including the possibility of fine and imprisonment for knowing violations."

7.7.6. Signatory requirements for secondary permittees

Secondary permittees (typically construction contractors) required to sign an NOI and SWPPP because they meet the definition of an operator but who are not primarily responsible for preparing an NOI and SWPPP, shall sign the following certification statement on the NOI and SWPPP:

"I certify under penalty of law that I have reviewed this document, any attachments, and the SWPPP referenced above. Based on my inquiry of the construction site owner/developer identified above and/or my inquiry of the person directly responsible for assembling this NOI and SWPPP, I believe the information submitted is accurate. I am aware that this NOI, if approved, makes the above-described construction activity subject to NPDES permit number TNR100000, and that certain of my activities onsite are thereby regulated. I am aware that there are significant penalties, including the possibility of fine and imprisonment for knowing violations, and for failure to comply with these permit requirements."

7.8. Penalties for Falsification of Reports

Knowingly making any false statement on any report or form required by this permit may result in the imposition of criminal penalties as provided for in <u>Section 309 of the Clean Water Act</u> and in <u>T.C.A. §69-3-115</u> of the Tennessee Water Quality Control Act.

7.9. Oil and Hazardous Substance Liability

Nothing in this permit shall be construed to preclude the institution of any legal action or relieve the permittee from any responsibilities, liabilities, or penalties to which the permittee is or may be subject to Section 311 of the Clean Water Act or Section 106 of the Comprehensive Environmental Response, Compensation and Liability Act of 1980 (CERCLA).

7.10. Property Rights

The issuance of this permit does not convey any property rights of any sort, nor any exclusive privileges, nor does it authorize any injury to private property nor any invasion of personal rights, nor any infringement of federal, state or local laws or regulations. The issuance of this permit does not authorize trespassing or discharges of stormwater or non-stormwater across private property.

7.11. Severability

The provisions of this permit are severable, and if any provision of this permit, or the application of any provision of this permit to any circumstance, is held invalid, the application of such provision to other circumstances, and the remainder of this permit shall not be affected thereby.

7.12. Requiring an Individual Permit

7.12.1. Director can require a site to obtain an individual permit

The director may require any person authorized by this permit to apply for and/or obtain an individual NPDES permit in order to obtain adequate protection of designated uses of a receiving stream. Any interested person may petition the director in writing to take action under this paragraph, but must include in their petition the justification for such an action. Where the director requires a discharger authorized to discharge under this permit to apply for an individual NPDES permit, the director shall notify the discharger in writing that an individual permit application is required. This notification will include a brief statement of the reasons for this decision, an application form, a statement setting a deadline for the discharger to file the application, and a statement that coverage under this general permit shall terminate upon the effective date of an individual NPDES permit or denial of coverage under an individual permit. The notification may require stabilization of the site and suspend coverage under this general permit until the individual permit is issued. Individual permit applications shall be submitted to the appropriate Environmental Field Office of the division as indicated in subpart 2.8 above of this permit. The director may grant additional time to submit the application upon request of the applicant. If a discharger fails to submit in a timely manner an individual NPDES permit application as required by the director under this paragraph, then the applicability of this permit to the discharger will be terminated at the end of the day specified by the director for application submittal.

If the decision to require an individual NPDES permit precedes the issuance of coverage under this general permit, earth disturbing activities cannot begin until the individual permit is issued.

7.12.2. Permittee may request individual permit instead of coverage under this general permit

Any discharger authorized by this permit may request to be excluded from the coverage of this permit by applying for an individual permit. Any discharger that knowingly cannot abide by the terms and conditions of this permit must apply for an individual permit. In such cases, the permittee shall submit an individual application in accordance with the requirements of 40 CFR 122.26(c)(1)(ii), with reasons supporting the request, to the appropriate division's Environmental Field Office. The request may be granted by issuance of an individual permit, or alternative general permit, if the reasons cited by the permittee are adequate to support the request.

7.12.3. <u>Individual permit terminates general permit</u>

When an individual NPDES permit is issued to a discharger otherwise subject to this permit, or the discharger is authorized to discharge under an alternative NPDES general permit, the applicability of this permit to the discharger is terminated on the effective date of the individual permit or the date of authorization of coverage under the alternative general permit, whichever the case may be. When an individual NPDES permit is denied to an owner or operator otherwise subject to this permit, or the owner or operator is denied for coverage under an alternative NPDES general permit, the applicability of this permit to the individual NPDES permittee is terminated on the date of such denial, unless otherwise specified by the director. Coverage under the Tennessee Multi-Sector General Permit for the Discharge of Stormwater from an Industrial Activity (TMSP) will not be considered as an alternative general permit under this section without being specified by the director.

7.13. Other, Non-Stormwater, Program Requirements

No condition of this permit shall release the permittee from any responsibility or requirements under other environmental statutes or regulations.

7.14. Proper Operation and Maintenance

The permittee shall at all times properly operate and maintain all facilities and systems of treatment and control (and related equipment) which are installed or used by the permittee to achieve compliance with the conditions of this permit and with the requirements of stormwater pollution prevention plans.

Proper operation and maintenance also includes adequate laboratory quality assurance and quality control procedures. Proper operation and maintenance requires the operation of backup or auxiliary facilities or similar systems, installed by a permittee, when determined by the permittee or the division to be necessary to achieve compliance with the conditions of the permit.

7.15. Inspection and Entry

The permittee shall allow authorized representatives of the Environmental Protection Agency, the director or an authorized representative of the commissioner of TDEC, or, in the case of a construction site which discharges through a municipal separate storm sewer, an authorized representative of the MS4 receiving the discharge, upon the presentation of credentials and other documents as may be required by law:

- a) to enter upon the permittee's premises where a regulated facility or activity is located or conducted or where records must be kept under the conditions of this permit;
- b) to have access to and copy at reasonable times, any records that must be kept under the conditions of this permit; and
- c) to inspect any facilities or equipment (including monitoring and control equipment).

7.16. Permit Actions

This permit may be issued, modified, revoked, reissued or terminated for cause in accordance with this permit and the applicable requirements of <u>T.C.A.</u> § 69-3-108. The filing of a request by the permittee for a permit modification, revocation and reissuance, or termination, or a notification of planned changes or anticipated noncompliance does not stay any permit condition.

8.1.1. Termination of builder and contractor coverage

8. REQUIREMENTS FOR TERMINATION OF COVERAGE

8.1. Termination of Developer and Builder Coverage

8.1.1. <u>Termination process for primary permittees</u>

Primary permittees wishing to terminate coverage under this permit must submit a completed notice of termination (NOT) form, provided in Appendix B of this permit (or copy thereof). Primary permittees who abandon the site and fail to submit the NOT will be in violation of this permit. Signs notifying the public of the construction activity shall be in place until the NOT form has been submitted. Primary permittees may terminate permit coverage only if the conditions described in items 1, 2 or 3 below occur at the site:

- 1. All earth-disturbing activities at the site are completed and, if applicable, construction support activities permitted under section 1.2.2 above, and the following requirements are met:
 - (a) For any areas that
 - were disturbed during construction,
 - are not covered over by permanent structures, and
 - over which the permittee had control during the construction activities the requirements for final vegetative or non-vegetative stabilization described in subsection 3.5.3.2 above are met:
 - (b) The permittee has removed and properly disposed of all construction materials, waste and waste handling devices, and have removed all equipment and vehicles that were used during construction, unless intended for long-term use following termination of permit coverage;
 - (c) The permittee has removed all stormwater controls that were installed and maintained during construction, except those that are intended for long-term use following termination of permit coverage;

- (d) The permittee has removed all potential pollutants and pollutant-generating activities associated with construction, unless needed for long-term use following termination of permit coverage; and
- (e) The permittee must identify who is responsible for ongoing maintenance of any stormwater controls left on the site for long-term use following termination of permit coverage; or
- 2. The permittee has transferred control of all areas of the site for which he is responsible (including, but not limited to, infrastructure, common areas, stormwater drainage structures, sediment control basin, etc.) under this permit to another operator, and that operator has submitted an NOI and obtained coverage under this permit; or
- 3. The permittee obtains coverage under an individual or alternative general NPDES permit.

8.1.2. NOT review

The division will review NOTs for completeness and accuracy and, when necessary, investigate the proposed site for which the NOT was submitted. Upon completing the NOT review, the division will:

- 1) prepare and transmit a notification that a NOT form was received;
- 2) notify the applicant of needed changes to their NOT submittal; or
- 3) deny a request for termination of coverage under this general permit.

The division retains the right to deny termination of coverage under this general permit upon receipt of the NOT. If the local Environmental Field Office has information indicating that the permit coverage is not eligible for termination, written notification will be provided that permit coverage has not been terminated. The notification will include a summary of existing deficiencies. When the site meets the termination criteria, the NOT should be re-submitted.

If any permittee files for bankruptcy or the site is foreclosed on by the lender, the permittee should notify the division of the situation so that the division may assess the site to determine if permit coverage should be obtained by any other person or whether other action is needed.

8.2. Termination of Builder and Contractor Coverage

8.2.1. <u>Termination process for secondary permittees</u>

Secondary permittees (builders/contractors) must request termination of coverage under this permit by submitting an NOT when they are no longer an operator at the construction site. Secondary permittees receive coverage under this permit, but are not normally mailed a Notice of Coverage. Consequently, the division may, but is not required to, notify secondary permittees that their notice of termination has been received. If the division has reason to believe that the secondary permittee's NOT should not have been submitted, the division will deny the secondary permittee's NOT in writing, with specific reasons as to why the NOT should not have been submitted.

8.3. NOT certification

The NOT and the following certification must be signed in accordance with subpart 7.7 above (Signatory Requirements) of this permit:

"I certify under penalty of law that either: (a) all stormwater discharges associated with construction activity from the portion of the identified facility where I was an operator have ceased or have been eliminated or (b) I am no longer an operator at the construction site. I understand that by submitting this notice of termination, I am no longer authorized to discharge stormwater associated with construction activity under this general permit, and that discharging pollutants in stormwater associated with construction activity to waters of the United States is unlawful under the Clean Water Act where the discharge is not authorized by a NPDES permit. I also understand that the submittal of this notice of termination does not release an operator from liability for any violations of this permit or the Clean Water Act."

8.4. Where to Submit a Notice of Termination (NOT)?

The NOT shall be submitted to the Environmental Field Office (EFO) which issued the NOC to the primary permittee. A list of counties and the corresponding EFOs is provided in subpart 2.8 above. The appropriate permit tracking number must be clearly printed on the form.

9. Aquatic Resource Alteration Permits (ARAP)

Alterations to channels or waterbodies (stream, wetland and/or other waters of the state) that are contained on, traverse through or are adjacent to the construction site, may require an Aquatic Resources Alteration Permit (ARAP) (http://www.tn.gov/environment/permits/arap.shtml). It is the responsibility of the developer to provide a determination of the water's status⁴. This determination must be conducted using methodology from Standard Operating Procedures for Hydrologic Determinations (see rules to implement a certification program for Qualified Hydrologic Professionals , TN Rules Chapter 0400-40-17). The permittee can make an assumption that streams/wetlands are present at the site in order to expedite the permit process. In some cases, issuance of coverage under the CGP may be delayed or withheld if the appropriate ARAP has not been obtained. At a minimum, any delay in obtaining an ARAP for water body alteration associated with the proposed project must be adequately addressed in the SWPPP prior to issuance of an NOC. Failure to obtain an ARAP prior to any actual alteration may result in enforcement action for the unauthorized alteration.

10. **DEFINITIONS**

"2-year and 5-year design storm depths and intensities" The estimated design rainfall amounts, for any return period interval (i.e., 2-yr, 5-yr, 25-yr, etc.) in terms of either 24-hour depths or intensities for any duration, can be found by accessing the following NOAA National Weather Service Atlas 14 data for Tennessee:

⁴ The EPA considers inventorying a site's natural features is a technique called fingerprinting. More info can be found in EPA's document - EPA's Developing Your SWPPP – A Guide for Construction Sites (EPA-833-R-06-004 May 2007)

http://hdsc.nws.noaa.gov/hdsc/pfds/orb/tn pfds.html. Other data sources may be acceptable with prior written approval by TDEC Water Pollution Control.

"Best Management Practices" ("BMPs") means schedules of activities, prohibitions of practices, maintenance procedures, and other management practices to prevent or reduce the discharge of pollutants to waters of the state. BMPs also include treatment requirements, operating procedures, and practices to control plant site runoff, spillage or leaks, sludge or waste disposal, or drainage from raw material storage.

"Borrow Pit" is an excavation from which erodible material (typically soil) is removed to be fill for another site. There is no processing or separation of erodible material conducted at the site. Given the nature of activity and pollutants present at such excavation, a borrow pit is considered a construction activity for the purpose of this permit.

"Buffer Zone" is a strip of dense undisturbed perennial native vegetation, either original or reestablished, that borders streams and rivers, ponds and lakes, wetlands, and seeps. Buffer zones
are established for the purposes of slowing water runoff, enhancing water infiltration, and
minimizing the risk of any potential nutrients or pollutants from leaving the upland area and
reaching surface waters. Buffer zones are most effective when stormwater runoff is flowing into
and through the buffer zone as shallow sheet flow, rather than in concentrated form such as in
channels, gullies, or wet weather conveyances. Therefore, it is critical that the design of any
development include management practices, to the maximum extent practical, that will result in
stormwater runoff flowing into and through the buffer zone as shallow sheet flow. Buffer zones
are established for the primary purpose of protecting water quality and maintaining a healthy
aquatic ecosystem in receiving waters.

"Clearing" in the definition of discharges associated with construction activity, typically refers to removal of vegetation and disturbance of soil prior to grading or excavation in anticipation of construction activities. Clearing may also refer to wide area land disturbance in anticipation of non-construction activities; for instance, clearing forested land in order to convert forestland to pasture for wildlife management purposes. Clearing, grading and excavation do not refer to clearing of vegetation along existing or new roadways, highways, dams or power lines for sight distance or other maintenance and/or safety concerns, or cold planing, milling, and/or removal of concrete and/or bituminous asphalt roadway pavement surfaces. The clearing of land for agricultural purposes is exempt from federal stormwater NPDES permitting in accordance with Section 401(1)(1) of the 1987 Water Quality Act and state stormwater NPDES permitting in accordance with the Tennessee Water Quality Control Act of 1977 (T.C.A. 69-3-101 et seq.).

"Commencement of construction" The initial disturbance of soils associated with clearing, grading, or excavating activities or other construction activities.

"Common plan of development or sale" is broadly defined as any announcement or documentation (including a sign, public notice or hearing, sales pitch, advertisement, drawing, permit application, zoning request, computer design, etc.) or physical demarcation (including boundary signs, lot stakes, surveyor markings, etc.) indicating construction activities may occur on a specific plot. A common plan of development or sale identifies a situation in which multiple areas of disturbance are occurring on contiguous areas. This applies because the activities may take place at different times, on different schedules, by different operators.

- "Control measure" As used in this permit, refers to any Best Management Practice (BMP) or other method used to prevent or reduce the discharge of pollutants to waters of the state.
- "CWA" means the Clean Water Act of 1977 or the Federal Water Pollution Control Act (33 U.S.C. 1251, et seq.)
- "Department" means the Department of Environment and Conservation.
- **"Director"** means the director, or authorized representative, of the Division of Water Pollution Control of the State of Tennessee, Department of Environment and Conservation.
- "Discharge of stormwater associated with construction activity" As used in this permit, refers to stormwater point source discharges from areas where soil disturbing activities (e.g., clearing, grading, excavation, etc.), or construction materials or equipment storage or maintenance (e.g., earth fill piles, fueling, waste material etc.) are located.
- "**Division**" means the Division of Water Pollution Control of the State of Tennessee, Department of Environment and Conservation.
- "Final Stabilization" means that all soil disturbing activities at the site have been completed and one of the three following criteria is met:
 - a. A uniform (e.g., evenly distributed, without large bare areas) perennial vegetative cover with a uniform density of at least 70 percent of the (preferably) native vegetative cover for the area has been established on all unpaved areas and areas not covered by permanent structures, and all slopes and channels have been permanently stabilized against erosion, or
 - b. Equivalent permanent stabilization measures (such as the use of riprap; permanent geotextiles, hardened surface materials including concrete, asphalt, gabion baskets, or Reno mattresses) have been employed, or
 - c. For construction projects on land used for agricultural or silvicultural purposes, final stabilization may be accomplished by returning the disturbed land to its preconstruction agricultural or silvicultural use.
- "Exceptional Tennessee waters" are surface waters of the State of Tennessee that satisfy characteristics of exceptional Tennessee waters as listed Chapter 1200-4-3-.06 of the official compilation Rules and Regulations of the State of Tennessee. Characteristics include waters designated by the Water Quality Control Board as Outstanding National Resource Waters (ONRW); waters that provide habitat for ecologically significant populations of certain aquatic or semi-aquatic plants or animals; waters that provide specialized recreational opportunities; waters that possess outstanding scenic or geologic values; or waters where existing conditions are better than water quality standards.
- "Impaired waters" (unavailable conditions waters) means any segment of surface waters that has been identified by the division as failing to support one or more classified uses. For the purpose of this permit, pollutants of concern include, but are not limited to: siltation (silt/sediment) and habitat alterations. Based on the most recent assessment information available

to staff, the division will notify applicants and permittees if their discharge is into, or is affecting, impaired waters. Resources to be used in making this determination include biennial compilations of impaired waters, databases of assessment information, updated <u>GIS</u> coverages (http://tnmap.tn.gov/wpc/), and the results of recent field surveys. <u>GIS</u> coverages of the streams and lakes not meeting water quality standards, plus the biennial list of impaired waters, can be found at http://tn.gov/environment/wpc.

"Improved sinkhole" is a natural surface depression that has been altered in order to direct fluids into the hole opening. Improved sinkhole is a type of injection well regulated under the Underground Injection Control (UIC) program. Underground injection constitutes an intentional disposal of waste waters in natural depressions, open fractures, and crevices (such as those commonly associated with weathering of limestone).

"Inspector" An inspector is a person that has successfully completed (has a valid certification from) the "Fundamentals of Erosion Prevention and Sediment Control Level I" course or equivalent course. An inspector performs and documents the required inspections, paying particular attention to time-sensitive permit requirements such as stabilization and maintenance activities. An inspector may also have the following responsibilities:

- a) oversee the requirements of other construction-related permits, such as <u>Aquatic</u> <u>Resources Alteration Permit</u> (ARAP) or Corps of Engineers permit for construction activities in or around waters of the state;
- b) update field SWPPPs;
- c) conduct pre-construction inspection to verify that undisturbed areas have been properly marked and initial measures have been installed; and
- d) inform the permit holder of activities that may be necessary to gain or remain in compliance with the CGP and other environmental permits.

"Linear Project" – is a land disturbing activity as conducted by an underground/overhead utility or highway department, including but not limited to any cable line or wire for the transmission of electrical energy; any conveyance pipeline for transportation of gaseous or liquid substance; any cable line or wire for communications; or any other energy resource transmission ROW or utility infrastructure, e.g., roads and highways. Activities include the construction and installation of these utilities within a corridor. Linear project activities also include the construction of access roads, staging areas, and borrow/spoil sites associated with the linear project. Land disturbance specific to the development of a residential and/or commercial subdivision or high-rise structures is not considered a linear project.

"Monthly" refers to calendar months.

"Municipal Separate Storm Sewer System" or "MS4" is defined at 40 CFR §122.26(b)(8) to mean a conveyance or system of conveyances (including roads with drainage systems, municipal streets, catch basins, curbs, gutters, ditches, manmade channels, or storm drains):

1. Owned and operated by a state, city, town, borough, county, parish, district, association, or other public body (created by or pursuant to state law) having jurisdiction over disposal of sewage, industrial wastes, stormwater, or other wastes, including special districts under state law such as a sewer district, flood control district or drainage district, or similar entity, or an Indian tribe or an authorized Indian tribal organization, or a designated and approved management agency under section 208 of the CWA that discharges to waters of the United States;

- 2. Designed or used for collecting or conveying stormwater;
- 3. Which is not a combined sewer; and
- 4. Which is not part of a Publicly Owned Treatment Works (POTW) as defined at 40 CFR §122.2.

"NOI" means notice of intent to be covered by this permit (see part 2 above of this permit.)

"NOT" means notice of termination (see part 8 above of this permit).

"Operator" for the purpose of this permit and in the context of stormwater associated with construction activity, means any person associated with a construction project that meets either of the following two criteria:

- a) This person has operational or design control over construction plans and specifications, including the ability to make modifications to those plans and specifications. This person is typically the owner or developer of the project or a portion of the project, and is considered the primary permittee; or
- b) This person has day-to-day operational control of those activities at a project which are necessary to ensure compliance with a SWPPP for the site or other permit conditions.
 This person is typically a contractor or a commercial builder who is hired by the primary permittee, and is considered a secondary permittee.

It is anticipated that at different phases of a construction project, different types of parties may satisfy the definition of "operator."

"Point source" means any discernible, confined, and discrete conveyance, including but not limited to, any pipe, ditch, channel, tunnel, conduit, well, discrete fissure, container, rolling stock, concentrated animal feeding operation, landfill leachate collection system, vessel or other floating craft from which pollutants are or may be discharged. This term does not include introduction of pollutants from non point-source agricultural and silvicultural activities, including stormwater runoff from orchards, cultivated crops, pastures, range lands, and forest lands or return flows from irrigated agriculture or agricultural stormwater runoff.

"Qualifying State, Tribal, or local erosion and sediment control program" is one that includes, as defined in 40 CFR 122.44(s):

- (i) Requirements for construction site operators to implement appropriate erosion and sediment control best management practices;
- (ii) Requirements for construction site operators to control waste such as discarded building materials, concrete truck washout, chemicals, litter, and sanitary waste at the construction site that may cause adverse impacts to water quality;
- (iii) Requirements for construction site operators to develop and implement a stormwater pollution prevention plan. (A stormwater pollution prevention plan includes site descriptions, descriptions of appropriate control measures, copies of approved State, Tribal or local requirements, maintenance procedures, inspection procedures, and identification of non-stormwater discharges); and
- (iv) Requirements to submit a site plan for review that incorporates consideration of potential water quality impacts.

- "Quality Assurance Site Assessment" means documented site inspection to verify the functionality and performance of the SWPPP and for determining if construction, operation and maintenance accurately comply with permit requirements, as presented in the narrative, engineering specifications; maps, plans and drawings; and details for erosion prevention, sediment control and stormwater management.
- "Registered Engineer" and "Registered Landscape Architect" An engineer or landscape architect certified and registered by the <u>State Board of Architectural and Engineer Examiners</u> pursuant to <u>Section 62-202</u>, <u>Tennessee Code Annotated</u>, to practice in Tennessee.
- **"Runoff coefficient"** means the fraction of total rainfall that will appear at the conveyance as runoff. Runoff coefficient is also defined as the ratio of the amount of water that is NOT absorbed by the surface to the total amount of water that falls during a rainstorm.
- "Sediment" means solid material, both inorganic (mineral) and organic, that is in suspension, is being transported, or has been moved from the site of origin by wind, water, gravity, or ice as a product of erosion.
- "Sediment basin" A temporary basin consisting of an embankment constructed across a wet weather conveyance, or an excavation that creates a basin or by a combination of both. A sediment basin typically consists of a forebay cell, dam, impoundment, permanent pool, primary spillway, secondary or emergency spillway, and surface dewatering device. The size and shape of the basin depends on the location, size of drainage area, incoming runoff volume and peak flow, soil type and particle size, land cover, and receiving stream classification (i.e., impaired, HQ, or unimpaired).
- "Sedimentation" means the action or process of forming or depositing sediment.
- "Significant contributor of pollutants to waters of the state" means any discharge containing pollutants that are reasonably expected to cause or contribute to an impairment of receiving stream water quality or designated uses.
- "Soil" means the unconsolidated mineral and organic material on the immediate surface of the earth that serves as a natural medium for the growth of plants.
- "Steep Slope" A natural or created slope of 35% grade or greater. Designers of sites with steep slopes must pay attention to stormwater management in the SWPPP to engineer runoff non-erosively around or over a steep slope. In addition, site managers should focus on erosion prevention on the slope(s) and stabilize the slope(s) as soon as practicable to prevent slope failure and/or sediment discharges from the project.
- "Stormwater" means rainfall runoff, snow melt runoff, and surface runoff and drainage.
- "Stormwater associated with industrial activity" is defined at 40 CFR 122.26(b)(14) and incorporated here by reference. Most relevant to this permit is 40 CFR 122.26(b)(14)(x), which relates to construction activity including clearing, grading, filling and excavation activities (including borrow pits containing erodible material). Disturbance of soil for the purpose of crop production is exempted from permit requirements, but stormwater discharges from agriculture-

related activities which involve construction of structures (e.g., barn construction, road construction, pond construction, etc.) are considered associated with industrial activity. Maintenance performed to maintain the original line and grade, hydraulic capacity, or original purpose of the facility, e.g. re-clearing, minor excavation performed around an existing structure necessary for maintenance or repair, and repaving of an existing road, is not considered a construction activity for the purpose of this permit.

"Stormwater discharge-related activities" include: activities which cause, contribute to, or result in point source stormwater pollutant discharges, including but not limited to: excavation, site development, grading and other surface disturbance activities; and measures to control stormwater including the siting, construction and operation of best management practices (BMPs) to control, reduce or prevent stormwater pollution.

"Stormwater Pollution Prevention Plan" (SWPPP): A written plan required by this permit that includes site map(s), an identification of construction/contractor activities that could cause pollutants in the stormwater, and a description of measures or practices to control these pollutants. It must be prepared and approved before construction begins. In order to effectively reduce erosion and sedimentation impacts, Best Management Practices (BMPs) must be designed, installed, and maintained during land disturbing activities. The SWPPP should be prepared in accordance with the Tennessee Erosion and Sediment Control Handbook. The handbook is designed to provide information to planners, developers, engineers, and contractors on the proper selection, installation, and maintenance of BMPs. The handbook is intended for use during the design and construction of projects that require erosion and sediment controls to protect waters of the state. It also aids in the development of SWPPPs and other reports, plans, or specifications required when participating in Tennessee's water quality regulations.

"Take" of an endangered species means to harass, harm, pursue, hunt, shoot, wound, kill, trap, capture or collect, or attempt to engage in any such conduct.

"Temporary stabilization" is achieved when vegetation and/or a non-erodible surface have been established on the area of disturbance and construction activity has temporarily ceased. Under certain conditions, temporary stabilization is required when construction activities temporarily cease. However, if future construction activity is planned, permit coverage continues.

"Total maximum daily load" (TMDL) The sum of the individual wasteload allocations for point sources and load allocations for nonpoint sources and natural background (40 CFR 130.2(I)). TMDL is a study that: quantifies the amount of a pollutant in a stream, identifies the sources of the pollutant, and recommends regulatory or other actions that may need to be taken in order for the stream to cease being polluted. Some of the actions that might be taken are:

- 1.) Re-allocation of limits on the sources of pollutants documented as impacting streams. It might be necessary to lower the amount of pollutants being discharged under NPDES permits or to require the installation of other control measures, if necessary, to ensure that water quality standards will be met.
- 2.) For sources over which the division does not have regulatory authority, such as ordinary agricultural or forestry activities, provide information and technical assistance to other state and federal agencies that work directly with these groups to install appropriate Best Management Practices (BMPs).

Even for impacted streams, TMDL development is not considered appropriate for all bodies of water: if enforcement has already been taken and a compliance schedule has been developed; or if best management practices have already been installed for non-regulated activities, the TMDL is considered not applicable. In cases involving pollution sources in other states, the recommendation may be that another state or EPA perform the TMDL . TMDLs can also be described by the following equation:

TMDL = sum of non point sources (LA)+ sum of point sources (WLA)+ margin of safety

A list of completed TMDLs that have been approved by EPA cab found at our web site: http://tn.gov/environment/wpc/tmdl/approved.shtml

"Turbidity" is the cloudiness or haziness of a fluid caused by individual particles (suspended solids) that are generally invisible to the naked eye, similar to smoke in air.

"Waters" or "waters of the state" means any and all water, public or private, on or beneath the surface of the ground, which are contained within, flow through, or border upon Tennessee or any portion thereof except those bodies of water confined to and retained within the limits of private property in single ownership which do not combine or effect a junction with natural surface or underground waters.

"Waste site" is an area where material from a construction site is disposed of. When the material is erodible, such as soil, the site must be treated as a construction site.

"Wet weather conveyances" are man-made or natural watercourses, including natural watercourses that have been modified by channelization that flow only in direct response to precipitation runoff in their immediate locality; whose channels are at all times above the ground water table; that are not suitable for drinking water supplies; and in which hydrological and biological analyses indicate that, under normal weather conditions, due to naturally occurring ephemeral or low flow there is not sufficient water to support fish or multiple populations of obligate lotic aquatic organisms whose life cycle includes an aquatic phage of at least two months. (Rules and Regulations of the State of Tennessee, Chapter 1200-4-3-.04(3)).

11. LIST OF ACRONYMS

ONRW

ARAP	Aquatic Resource Alteration Permit
BMP	Best Management Practice
CERCLA	Comprehensive Environmental Response, Compensation and Liability Act
CGP	Construction General Permit
CWA	Clean Water Act
EFO	Environmental Field Office
EPA	(U.S.) Environmental Protection Agency
EPSC	Erosion Prevention and Sediment Control
MS4	Municipal Separate Storm Sewer System
NOC	Notice of Coverage
NOI	Notice of Intent
NOT	Notice of Termination
NPDES	National Pollutant Discharge Elimination System

Outstanding National Resource Waters

POTW Publicly Owned Treatment Works SWPPP Stormwater Pollution Prevention Plan

TDEC Tennessee Department of Environment and Conservation

TDOT Tennessee Department of Transportation

TMDL Total Maximum Daily Load

TMSP Tennessee Multi-Sector General Permit for the Discharge of Stormwater from an

Industrial Activity

TVA Tennessee Valley Authority

TWQCA Tennessee Water Quality Control Act
UIC Underground Injection Control
USGS United States Geological Survey

(End of body of permit; appendices follow.)

APPENDIX A – Notice of Intent (NOI) Form (next page)



TENNESSEE DEPARTMENT OF ENVIRONMENT AND CONSERVATION

Division of Water Pollution Control 6th Floor Annex, L&C Tower, 401 Church Street, Nashville, Tennessee 37243 1-888-891-8332 (TDEC)

Notice of Intent (NOI) for General NPDES Permit for Stormwater Discharges from Construction Activities (TNR100000)

Site or Project Name:				NPDES Tracking Number: TNR		
Street Address or				Construction Start Date:		
Location:				Estimated End Date:		
Site				Latitude (dd.ddd	d):	
Description:				Longitude (-dd.d	ddd):	
County(ies): MS4 Luighteiner				Acres Disturbed:		
		Jurisdiction:	,	Total Acres:		
	ow dotted or solid blue lines [ite and may be impacted, attac		on or adjacent to the report.	ne construction site	?	
If an Aquatic Resource Alte	ration Permit has been obtain	ed for this site, what is	the permit number?	ARAP Numbe	r:	
Receiving waters:						
Attach the SWPPP with the	NOI SW	VPPP Attached	Attach a site location map	Map Attac	hed	
Name of Site Owner or Deplans and specifications)	eveloper (Site-Wide Permitte	e): (person, company,	or legal entity that h	as operational or d	esign contr	ol over construction
Site Owner or Developer Co	ontact Name: (individual responsa	onsible for site)	Title or Position: (the party who sign	s the certif	ication below):
Mailing Address:			City:		State:	Zip:
Phone:	Fax:)	E-mail:			-
Optional Contact:	Optional Contact: Title or Position:					
Mailing Address:			City: State:		State:	Zip:
Phone:	Fax:)	E-mail:			-
Owner or Developer Certi	fication: (must be signed by p	president, vice-presiden	nt or equivalent, or ra	anking elected offic	cial) (Prima	ary Permittee)
qualified personnel properly garesponsible for gathering the in	nat this document and all attachment ther and evaluate the information formation, the information submitting false information, including	submitted. Based on my itted is, to the best of my k	inquiry of the person or mowledge and belief, t	r persons who manag rue, accurate, and co	ge the system	n, or those persons directly
Owner or Developer Name: (print or type)		Signature:		Da	Date:	
Contractor(s) Certification	n: (must be signed by presider	nt, vice-president or equ	uivalent, or ranking	elected official) (S	econdary P	ermittee)
owner/developer identified abo I am aware that this NOI, if app	nat I have reviewed this document ve and/or my inquiry of the perso proved, makes the above-describe aware that there are significant per rements.	n directly responsible for disconstruction activity sul	assembling this NOI ar bject to NPDES permit	nd SWPPP, I believe number TNR10000	the informa 0, and that c	tion submitted is accurate. ertain of my activities on-
Primary contractor name and address: (print or type)		Signature:		Da	Date:	
Other contractor name and address: (print or type)		Signature:		Da	ate:	
Other contractor name and address: (print or type)		Signature: Date:		ate:		
OFFICIAL STATE USE ONLY						
Received Date:		ield Office:	Permit Number Exceptional TN Water: TNR		nal TN Water:	
Fee(s):	T & E Aquatic Flora and Fauna:		Impaired Receiving Stream: Notice of Coverage Date:			f Coverage Date:

CN-0940 (Rev. 4-11) (Instructions on reverse) RDAs 2399 and 2400

CONSTRUCTION ACTIVITY – STORMWATER DISCHARGES NOTICE OF INTENT (NOI) - INSTRUCTIONS

Notice of Intent (NOI) for General NPDES Permit for Stormwater Discharges from Construction Activities (TNR100000)

<u>Purpose of this form</u> A completed notice of intent (NOI) must be submitted to obtain coverage under the Tennessee General NPDES Permit for Discharges of Stormwater Associated with Construction Activity (permit). **Requesting coverage under this permit means that an applicant has obtained and examined a copy of this permit, and thereby acknowledges applicant's claim of ability to be in compliance with permit terms and conditions. This permit is required for stormwater discharge(s) from construction activities including clearing, grading, filling and excavating (including borrow pits) of one or more acres of land. This form should be submitted at least 30 days prior to the commencement of land disturbing activities, or no later than 48 hours prior to when a new operator assumes operational control over site specifications or commences work at the site.**

<u>Permit fee</u> (see table below) must accompany the NOI and is based on total acreage to be disturbed by an entire project, including any associated construction support activities (e.g. equipment staging yards, material storage areas, excavated material disposal areas, borrow or waste sites). There is no fee for sites less than 1 acre.

Acres Disturbed	= or > 150 acres	= or > 50 < 150 acres	= or $>$ 5 $<$ 50 acres	= or > 1 < 5 acres
Fee	\$7,500	\$4,000	\$1,000	\$250

Who must submit the NOI form? Per Section 2 of the permit, all site operators must submit an NOI form. "Operator" for the purpose of this permit and in the context of stormwater associated with construction activity means any person associated with a construction project who meets either or both of the following two criteria: (1) The person has operational or design control over construction plans and specifications, including the ability to make modifications to those plans and specifications. This person is typically the owner or developer of the project or a portion of the project (e.g. subsequent builder), or the person that is the current land owner of the construction site. This person is considered the primary permittee; or (2) The person has day-to-day operational control of those activities at a project which are necessary to ensure compliance with a SWPPP for the site or other permit conditions. This person is typically a contractor or a commercial builder who is hired by the primary permittee, and is considered a secondary permittee.

Owners, developers and all contractors that meet the definition of the operator in subsection 2.2 of the permit shall apply for permit coverage on the same NOI, insofar as possible. After permit coverage has been granted to the primary permittee, any subsequent NOI submittals must include the site's previously assigned permit tracking number and the project name. The comprehensive site-specific SWPPP shall be prepared in accordance with the requirements of part 3 of the permit and must be submitted with the NOI unless the NOI being submitted is to only add a contractor (secondary permittee) to an existing coverage.

<u>Notice of Coverage</u> The division will review the NOI for completeness and accuracy and prepare a notice of coverage (NOC). Stormwater discharge from the construction site is authorized as of the effective date of the NOC.

<u>Complete the form</u> Type or print clearly, using ink and not markers or pencil. Answer each item or enter "NA," for not applicable, if a particular item does not fit the circumstances or characteristics of your construction site or activity. If you need additional space, attach a separate piece of paper to the NOI form. **The NOI will be considered incomplete without a permit fee, a map, and the SWPPP.**

Describe and locate the project Use the legal or official name of the construction site. If a construction site lacks street name or route number, give the most accurate geographic information available to describe the location (reference to adjacent highways, roads and structures; e.g. intersection of state highways 70 and 100). Latitude and longitude (expressed in decimal degrees) of the center of the site can be located on USGS quadrangle maps. The quadrangle maps can be obtained at the USGS World Wide Web site: http://www.usgs.gov/; latitude and longitude information can be found at numerous other web sites. Attach a copy of a portion of a 7.5 minute quad map, showing location of site, with boundaries at least one mile outside the site boundaries. Provide estimated starting date of clearing activities and completion date of the project, and an estimate of the number of acres of the site on which soil will be disturbed, including borrow areas, fill areas, stockpiles and the total acres. For linear projects, give location at each end of the construction area.

Give name of the receiving waters Trace the route of stormwater runoff from the construction site and determine the name of the river(s), stream(s), creek(s), wetland(s), lake(s) or any other water course(s) into which the stormwater runoff drains. Note that the receiving water course may or may not be located on the construction site. If the first water body receiving construction site runoff is unnamed ("unnamed tributary"), determine the name of the water body that the unnamed tributary enters.

ARAP permit may be required If your work will disturb or cause alterations of a stream or wetland, you must obtain an appropriate Aquatic Resource Alteration Permit (ARAP). If you have a question about the ARAP program or permits, contact your local Environmental Field Office (EFO).

<u>Submitting the form and obtaining more information</u> Note that this form must be signed by the company President, Vice-President, or a ranking elected official in the case of a municipality, for details see subpart 2.5. For more information, contact your local EFO at the toll-free number 1-888-891-8332 (TDEC). Submit the completed NOI form (keep a copy for your records) to the appropriate EFO for the county(ies) where the construction activity is located, addressed to **Attention: Stormwater NOI Processing**.

EFO	Street Address	Zip Code	EFO	Street Address	Zip Code
Memphis	8383 Wolf Lake Drive, Bartlett	38133-4119	Cookeville	1221 South Willow Ave.	38506
Jackson	1625 Hollywood Drive	38305-4316	Chattanooga	540 McCallie Avenue STE 550	37402-2013
Nashville	711 R S Gass Boulevard	37243	Knoxville	3711 Middlebrook Pike	37921
Columbia	1421 Hampshire Pike	38401	Johnson City	2305 Silverdale Road	37601

$\label{eq:appendix} \textbf{APPENDIX B} - \textbf{Notice of Termination (NOT) Form}$

(next page)



Columbia

1421 Hampshire Pike

TENNESSEE DEPARTMENT OF ENVIRONMENT AND CONSERVATION (TDEC)

Division of Water Pollution Control (WPC) 6th Floor Annex, L&C Tower, 401 Church Street, Nashville, Tennessee 37243 1-888-891-TDEC (8332)

Notice of Termination (NOT) for General NPDES Permit for Stormwater Discharges from Construction Activities (CGP)

This form is required to be submitted when requesting termination of coverage from the CGP. The purpose of this form is to notify the TDEC that either all stormwater discharges associated with construction activity from the portion of the identified facility where you, as an operator, have ceased or have been eliminated; or you are no longer an operator at the construction site. Submission of this form shall in no way relieve the permittee of permit obligations required prior to submission of this form. Please submit this form to the local WPC Environmental Field Office (EFO) address (see table below). For more information, contact your local EFO at the toll-free number 1-888-891-8332 (TDEC).

Type or print clearly, using ink and not markers or pencil.

Site or Project Name:				NPDES Tracking Number: TNR		
Street Address or Location: County(ies):):			
Name of Permi	Name of Permittee Requesting Termination of Coverage:					
Permittee Contact Name			Title or Position:			
Mailing Addres	s:		City:		State:	Zip:
Phone:			E-mail:			
Check the rea	nson(s) for termination of permit co	verage:	1			
	er discharge associated with construction e cover OR has equivalent measures such					permanent
You are n	o longer the operator at the construction	site (i.e., termin	ation of site-wide, p	primary or secondary	permittee coverag	ge).
Certification and Signature: (must be signed by president, vice-president or equivalent ranking elected official) I certify under penalty of law that either: (a) all stormwater discharges associated with construction activity from the portion of the identified facility where I was an operator have ceased or have been eliminated or (b) I am no longer an operator at the construction site. I understand that by submitting this notice of termination, I am no longer authorized to discharge stormwater associated with construction activity under this general permit, and that discharging pollutants in stormwater associated with construction activity to waters of the United States is unlawful under the Clean Water Act where the discharge is not authorized by a NPDES permit. I also understand that the submittal of this notice of termination does not release an operator from liability for any violations of this permit or the Clean Water Act. For the purposes of this certification, elimination of stormwater discharges associated with construction activity means that all disturbed soils at the portion of the construction site where the operator had control have been finally stabilized, the temporary erosion and sediment control measures have been removed, and/or the site or portions of the site have obtained permit coverage by subsequent operators or that all stormwater discharges associated with construction activities from the identified site that are authorized by a NPDES general permit have otherwise been eliminated from the portion of the construction site where the operator had control. Permittee name (print or type): Signature: Date:						
EFO	Street Address	Zip Code	EFO	Street Address		Zip Code
Memphis	8383 Wolf Lake Drive, Bartlett, TN	38133	Cookeville	1221 South Willow	Ave.	38506
Jackson	1625 Hollywood Drive	38305	Chattanooga	540 McCallie Aven	ue STE 550	37402
Nashville	711 R S Gass Boulevard	37243	Knoxville	3711 Middlebrook	Pike	37921

CN-1175 (Rev. 4-11) RDAs 2399 and 2400

Johnson City

2305 Silverdale Road

37601

38401

APPENDIX C – Twice-Weekly Inspection Report Form (next page)



TENNESSEE DEPARTMENT OF ENVIRONMENT AND CONSERVATION (TDEC)

Division of Water Pollution Control (WPC) 6th Floor Annex, L&C Tower, 401 Church Street, Nashville, Tennessee 37243 1-888-891-8332 (TDEC)

General NPDES Permit for Stormwater Discharges from Construction Activities (CGP) CGP Inspection Worksheet for Twice-Weekly Inspections of Erosion Prevention and Sediment Controls

Site or	r Project Name:	NPDES Tracking Number: TNR				
Prima	ry Permittee Name:	Date of Inspection:				
Currer	nt approximate disturbed acreage: Has daily rainfall been documen Yes No	ted? Name of Inspector:				
Currer	nt weather/site conditions:	Inspector's TNEPSC Cert	ification N	umber:		
□ N	Please check the box if the following items are on-site: Notice of Coverage (NOC) Stormwater Pollution Prevention Plan (SWPPP) Twice weekly inspection documentation Site contact information Rain Gage Off-site Reference Rain Gage Location:					
	Management Practices (BMPs):					
	ne Erosion Prevention and Sediment Controls (EPSCs) functionin	g correctly in the following locations:				
1.	Disturbed areas/material storage areas			□Yes	□No	
2.	Outfall points (or nearest accessible downstream point if an outfall	is inaccessible)		□Yes	□No	
3.	Construction ingress/egress points			□Yes	□No	
	If the answer is "No" for any of the above, please describe the problem and corrective actions to be taken. Otherwise, describe any pertinent observations:					
4.	Are (EPSCs) installed and maintained in the field per SWPPP? If "	No", describe below.		□Yes	□No	
5.	Have site discharges caused an objectionable color contrast in the r			□Yes	□No	
6.	If "Yes", describe below the measures implemented to eliminate co Have discharges from dewatering activities been managed by appro "No", describe below the measures to be implemented to achieve co	priate controls per Section 4.1.4 of the Perm	it? If	□Yes	□No	
7.	If construction activity at any location on-site has temporarily/perm per Section 3.5.3.2? If, "No", describe below each location and mea	anently ceased, was the area stabilized within	n 15 days	□Yes	□No	
8.	Are non-stormwater discharges (per Section 1.2.3) and housekeepin related debris litter, oils, fuels, building products, truck wash (per S "No", describe below the measures to be implemented to achieve of	ng measures such as storing chemicals, constitution 3.5.3.1 (f) and (g)) being properly ma		□Yes	□No	
9.	If a concrete washout facility is located on site, is it clearly identified describe below the measures to be implemented to achieve compliants.	ed on the project and maintained? If "No",	□ N/A	□Yes	□No	
10.	Have all previous deficiencies been addressed? If not, describe the Check if deficiencies/corrective measures have been reported o			□Yes	□No	
Certification and Signature (must be signed by the certified inspector and the permittee per Sections 3.5.8.2 (g) and 7.7.2 of the CGP)						
I certify under penalty of law that this report and all attachments are, to the best of my knowledge and belief, true, accurate, and complete. I am aware that there are significant penalties for submitting false information, including the possibility of fine and imprisonment for knowing violations.						
	tor Name and Title (print or type):	Signature:	Date:		-	
Permit	ttee Name and Title (print or type):	Signature:	Date:			

CGP Inspection Worksheet for Twice-Weekly Inspections of Erosion Prevention and Sediment Controls

Purpose of this form/ Instructions

An inspection, as described in section 3.5.8.2.of the General Permit for Stormwater Discharges from Construction Activities ("Permit"), shall be performed at least twice every calendar week and documented on this form. Inspections shall be performed at least 72 hours apart. Where sites or portion(s) of construction sites have been temporarily stabilized, or runoff is unlikely due to winter conditions (e.g., site covered with snow or ice), such inspection only has to be conducted once per month until thawing results in runoff or construction activity resumes.

Inspectors performing the required twice weekly inspections must have an active certification by completing the "Fundamentals of Erosion Prevention and Sediment Control Level I" course. (http://www.tnepsc.org/). A copy of the certification or training record for inspector certification should be kept on site.

Qualified personnel, as defined in section 3.5.8.1 of the Permit (provided by the permittee or cooperatively by multiple permittees) shall inspect disturbed areas of the construction site that have not been finally stabilized, areas used for storage of materials that are exposed to precipitation, structural control measures, locations where vehicles enter or exit the site, and each outfall.

Disturbed areas and areas used for storage of materials that are exposed to precipitation shall be inspected for evidence of, or the potential for, pollutants entering the site's drainage system. Erosion prevention and sediment control measures shall be observed to ensure that they are operating correctly.

Outfall points (where discharges leave the site and/or enter waters of the state) shall be inspected to determine whether erosion prevention and sediment control measures are effective in preventing significant impacts to receiving waters. Where discharge locations are inaccessible, nearby downstream locations shall be inspected. Locations where vehicles enter or exit the site shall be inspected for evidence of offsite sediment tracking.

Based on the results of the inspection, any inadequate control measures or control measures in disrepair shall be replaced or modified, or repaired as necessary, before the next rain event if possible, but in no case more than 7 days after the need is identified.

Based on the results of the inspection, the site description identified in the SWPPP in accordance with section 3.5.1 of the Permit and pollution prevention measures identified in the SWPPP in accordance with section 3.5.2 of the Permit, shall be revised as appropriate, but in no case later than 7 days following the inspection. Such modifications shall provide for timely implementation of any changes to the SWPPP, but in no case later than 14 days following the inspection.

All inspections shall be documented on this Construction Stormwater Inspection Certification form. Alternative inspection forms may be used as long as the form contents and the inspection certification language are, at a minimum, equivalent to the division's form and the permittee has obtained a written approval from the division to use the alternative form. Inspection documentation will be maintained on site and made available to the division upon request. Inspection reports must be submitted to the division within 10 days of the request. If the division requests the Construction Stormwater Inspection Certification form to be submitted, the submitted form must contain the printed name and signature of the trained certified inspector and the person who meets the signatory requirements of section 7.7.2 of the Permit.

Trained certified inspectors shall complete inspection documentation to the best of their ability. Falsifying inspection records or other documentation or failure to complete inspection documentation shall result in a violation of this permit and any other applicable acts or rules.

(This page intentionally left blank)



STATE OF TENNESSEE DEPARTMENT OF ENVIRONMENT AND CONSERVATION DIVISION OF WATER RESOURCES

William R. Snodgrass - Tennessee Tower 312 Rosa L. Parks Avenue, 11th Floor Nashville, Tennessee 37243-1102

February 27, 2015

Ms. DJ Wiseman Senior Transportation Project Specialist Tennessee Department of Transportation 505 Deaderick St., Ste. 900 J. K. Polk Building Nashville, TN 37243

Subject: General Permit for Construction and Removal of Minor Road Crossings

File # NRS15.040

Tennessee Department of Transportation (TDOT), Project #07100-0125-94 PIN #115642.00 - Interstate 75 Bridge Replacement Over Koppers Road (NBL) and SR 63 (SBL) Over Unnamed

Tributary to Titus Creek (STR-5),

Caryville, Campbell County, Tennessee

Dear Ms. Wiseman:

We have reviewed your proposal to to relocate a 265 linear foot 36 in. concrete pipe culvert into a 269 linear foot 36 in.concrete pipe culvert resulting in a 4 ft. increase in channel length to accommodate new pilings needed for the replacement of an interstate overpass bridge. The attached Notice of Coverage authorizes the work as proposed.

This activity is governed by the *General Permit for Construction and Removal of Minor Road Crossings*. The work must be accomplished in conformance with accepted plans and information submitted in support of application NRS15.040 and the limitations and conditions set forth in the General Permit (enclosed). It is the responsibility of the permittee to ensure that all contractors involved with this project have read and understand the permit conditions before the project begins.

Annual Maintenance and Coverage Termination

Effective July 1, 2014, permit fees for Aquatic Resource Alteration General Permits have been revised. Annual maintenance fees are now required for projects that exceed one year of coverage. For every subsequent year coverage is maintained, the applicant will be assessed this fee, due upon receipt of invoice. Please note that this maintenance fee does not grant the right to extend coverage past the expiration date of the General Permit itself.

Permittees wishing to terminate coverage must submit a completed notice of termination (NOT) form, which is available on the division's webpage at http://www.tn.gov/environment/permits/arap.shtml. The Division will review the NOT for completeness and accuracy and, when necessary, investigate the proposed site for which the NOT was submitted. A complete NOT should include photodocumentation of the finished project area. The division will notify the applicant that either the NOT form was received and accepted, or that the permit coverage is not eligible for termination (due to existing deficiencies) and has not been terminated.

Because the General Permit for Construction and Removal of Minor Road Crossings expires on June 30, 2015 (less than one year after NRS15.040 notice of coverage issuance), the proposed activity covered under this NOC will not be subject to an annual maintenance fee. Authorization under this NOC cannot be extended beyond the

expiration date. If all work is not completed on or before June 30, 2015 it is the applicants responsibility to apply for additional coverage.

Thank you for your time and consideration. If you have any questions please contact the permit coordinator, Ms. Caitlin Elam, by e-mail at *Caitlin.Elam@tn.gov* or by phone at (615) 532-0359.

Sincerely,

Jimmy R. Smith

Manager, Natural Resources Unit

Encl: NOC and copy of General Permit

CC: DWR, Knoxville Environmental Field Office

m.81

U.S. Army Corps of Engineers, Nashville Regulatory Branch

Mr. Robbie Stephens, TDOT Consultant, State of Tennessee robbie.stephens@tn.gov

File copy



Under the Aquatic Resource Alteration

General Permit for Construction and Removal of Minor Road Crossings

Tennessee Department of Environment and Conservation
Division of Water Resources
William R. Snodgrass – Tennessee Tower
312 Rosa L. Parks Avenue, 11th Floor
Nashville, Tennessee 37243

ARAP - NRS15.040

Under authority of the Tennessee Water Quality Control Act of 1977 (TWQCA, T.C.A. 69-3-101 et seq.) the Division of Water Resources has determined the activity described below would not violate applicable water quality standards.

This activity is governed by the *General Permit for Construction and Removal of Minor Road Crossings* (effective July 1, 2010) issued pursuant to the TWQCA. The work must be accomplished in conformance with accepted plans, specifications, data and other information submitted in support of application NRS15.040 and the terms and conditions set forth in the General Permit.

PERMITTEE:

Tennessee Department of Transportation (TDOT)

AUTHORIZED WORK:

Relocate a 265 linear foot 36 in. RCP culvert into a 269 linear foot 36

in. RCP culvert resulting in a 4 ft. increase in channel length to accommodate new pilings needed for the replacement of an interstate

overpass bridge.

LOCATION:

I-75 overpass at the intersection of Koppers Road and SR63

Caryville, Campbell County

Latitude: 36.3782 Longitude: -84.2455

WATERBODY NAME:

Unnamed Tributary to Titus Creek (STR-5)

EFFECTIVE DATE: February 27, 2015

EXPIRATION DATE: June 30, 2015

This does not preclude requirements of other federal, state or local laws. In particular, work shall not commence until the applicant has received the federal §404 permit from the U. S. Army Corps of Engineers, a §26a permit from the Tennessee Valley Authority or authorization under a Tennessee NPDES Storm Water Construction Permit where necessary. This permit may also serve as a §401 water quality certification (pursuant to 40 C.F.R. §121.2). The planned activity was reviewed and the Division has reasonable assurance that the activity will be conducted in a manner that will not violate applicable water quality standards (T.C.A. § 69-3-101 et seq. or of § 301, 302, 303, 306 or 307 of *The Clean Water Act*).

The state of Tennessee may modify, suspend or revoke this authorization or seek modification or revocation should the state determine that the activity results in more than an insignificant violation of applicable water quality standards or violation of the TWQCA. Failure to comply with permit terms may result in penalty in accordance with T.C.A. §69-3-115.

Tennessee Department of Environment and Conservation General Permit for

Construction and Removal of Minor Road Crossings



Effective Date: Expiration Date: July 1, 2010 June 30, 2015

Activities Covered by this Permit:

This general permit authorizes the construction and/or removal of minor road crossings. A "minor road crossing" is defined in Rule 1200-4-7-.03 as a bridged or culverted roadway fill across a stream or river which results in the alteration of 200 linear feet or less of stream bed (on a single stream) or shoreline. This permit also authorizes other transportation crossings of the same size restriction such as linear crossings of greenway trails.

Limitations of this Permit:

Certain activities due to size, location or potential water quality impacts are not covered under this general permit. Those activities are described in this section. Activities not qualifying for authorization under this general permit may be authorized by an individual permit, provided that all requirements of the *Tennessee Water Quality Control Act of 1977* are met.

- Road crossings including transition channels, endwalls, aprons or rip rap that exceed a total length of 200 feet on a single stream for the entire project are not covered.
- Road crossings that are anticipated to significantly alter the hydraulics of the stream (e.g., under-sizing or over widening the channel) are not covered.
- Crossings that are non-linear features commonly associated with transportation projects such as vehicle maintenance or storage buildings, parking lots, cul-de-sacs and turn arounds are not covered.
- Activities located in a component of the National Wild and Scenic River System, a State Scenic River, waters
 designated as Outstanding National Resource Waters are not covered.
- 5) Activities that may adversely affect wetlands are not covered.
- Activities located in any waterway which is identified by the department as having contaminated sediments, and the activity will likely mobilize the contaminated sediments are not covered.
- 7) Activities that may result in an adverse effect to a threatened or endangered species, or to designated critical habitat; or is likely to jeopardize the continued existence of a species proposed for listing as endangered or threatened without prior authorization from the U.S. Fish and Wildlife Service as required by section 7 or section 10 of the Endangered Species Act where applicable are not covered. Adverse effects comprise, but are not necessarily limited to, the following: (a) death or injury to one or more individuals that results from activities associated with an action, (b) a change in habitat quantity or quality that results from activities associated with an action that renders the habitat unsuitable for the species, or (c) activities associated with an action that disrupts normal behavior or functions of individuals.
- 8) Activities that may result in the take, harassment, or destruction of plant or wildlife listed as threatened or endangered or a species deemed to be in need of management, as defined and identified under Tennessee Code Annotated (TCA) 70-08-103, Tennessee Wildlife Resources Agency (TWRA) Proclamations 00-14 and 00-15, and Division of Natural Heritage (DNH) Rule 0400-6-2 or which will destroy the habitat of such species without prior authorization from TWRA and/or DNH where applicable are not covered.
- 9) Activities, either individually or cumulatively, that may result in degradation to waters of the state are not covered. For example, this general permit shall not be used in incremental means to combine with other projects to alter larger areas of stream.
- 10) Activities that otherwise require an individual permit are not covered.

Obtaining Permit Coverage:

Coverage under this general permit may be obtained by submitting a signed and completed application (form CN-1091) to the division. Work shall not commence until written authorization from the division is received. As noted above, not all activities can be covered under this general permit, and an application for coverage may be denied when appropriate.

Certain activities do not require the submittal of an application or written authorization from the division prior to commencement of work. Those activities are where the total width of disturbance to the stream channel needed to construct a road crossing is less than 25 feet. Even though written authorization is not required, the proposed activity shall be performed in accordance with all limitations, terms and conditions of this general permit.

Where written authorization is required, the division will establish an expiration date for coverage under this general permit that is specific to the authorization and separate from the general permit's expiration date.

Terms and Conditions of this Permit:

All activities covered under this general permit shall comply with all terms and conditions contained hereinafter.

- All work shall be accomplished in conformance with the accepted plans, specifications, data and other information submitted in support of the above mentioned application and the limitations, requirements, and conditions set forth herein.
- 2) All work shall be carried out in such a manner as will prevent violations of water quality criteria as stated in Rule 1200-4-3-.03 of the Rules of the Tennessee Department of Environment and Conservation. This includes, but is not limited to, the prevention of any discharge that causes a condition in which visible solids, bottom deposits, or turbidity impairs the usefulness of waters of the state for any of the uses designated by Rule 1200-4-4. These uses include fish and aquatic life (including trout streams and naturally reproducing trout streams), livestock watering and wildlife, recreation, irrigation, industrial water supply, domestic water supply, and navigation.
- 3) Applicant is responsible for obtaining the necessary authorization pursuant to applicable provisions of §10 of The Rivers and Harbors Act of 1899; §404 of The Clean Water Act and §26a of The Tennessee Valley Authority Act, as well as any other federal, state or local laws.
- 4) Applicant is responsible for obtaining coverage under the National Pollutant Discharge Elimination System (NPDES) General Permit for Storm Water Discharges from Construction Activities for construction sites involving clearing, grading or excavation that result in an area of disturbance of one or more acres, and activities that result in the disturbance of less than one acre if it is part of a larger common plan of development or sale.
- Where practicable, the bottom of culverts should be constructed below the stream bed level in a manner that allows natural substrate to reestablish.
- The activity may not be conducted in a manner that would permanently disrupt the movement of fish and aquatic life.
- 7) Applicant is responsible for complying with all applicable floodplain regulations. It is the responsibility of the applicant to contact local government officials to determine what the regulations are at the specific location of the proposed project.
- 8) The width of the fill associated with the crossing shall be limited to the minimum necessary for the actual crossing.
- 9) Only clean rock used for the road crossing may be placed directly in the stream. Clean rock can be of various type and size, depending on the application. Clean rock shall not contain fines, soils or other wastes or contaminants.
- 10) The crossing shall be culverted, bridged or otherwise designed to prevent the impoundment of normal or base flows. Base flow is the usual or normal flow of the stream that is supplied primarily by groundwater from springs and seeps, but not affected by rapid runoff during and after rainfall.
- 11) Stream beds shall not be used as transportation routes for construction equipment. Temporary stream crossings shall be limited to one point in the construction area and erosion control measures shall be utilized where stream banks are disturbed. The crossing shall be constructed so that stream flow is not obstructed. Following construction, all materials used for the temporary crossing shall be removed and disturbed stream banks shall be restored and stabilized if needed.
- 12) Removal of road crossings shall be done in the dry to the maximum extent practicable.
- 13) Where a crossing is removed, the channel shall be returned to stable conditions, which replicates the characteristics (dimensions, shape, substrate, etc.) of the upstream and downstream conditions.
- 14) Upon removal of a crossing, stream banks shall be stabilized. Materials used in bank stabilization shall include clean rock, riprap, anchored trees or other non-erodible materials found in the natural environment.
- 15) Materials used in road crossing projects shall be free of contaminants, including toxic pollutants, hazardous substances, waste metal, construction debris and other wastes as defined by T.C.A. 69-3-103(18).
- 16) The excavation and fill activities associated with the road crossing shall be kept to a minimum and shall be separated from flowing waters except in instances involving only the placement of a culvert and clean rock. The crossing shall be constructed in the dry to the maximum extent practicable, by diverting flow utilizing cofferdams, berms, temporary channels or pipes. Temporary diversion channels shall be protected by non-erodible material and lined to the expected high water level.
- 17) Excavated materials, removed vegetation, construction debris, and other wastes shall be removed to an upland location and properly stabilized or disposed of in such a manner as to prevent reentry into the waterway.
- 18) Material may not be placed in a location or manner so as to impair surface water flow into or out of any wetland area.
- 19) Sediment shall be prevented from entering waters of the state. Erosion and sediment controls measures shall be designed according to the size and slope of disturbed or drainage areas to detain runoff and trap sediment and shall be properly selected, installed, and maintained in accordance with the manufacturer's specifications and good engineering practices. Information on erosion and sediment control measures can be found in the

department's Erosion and Sediment Control Handbook (www.tn.gov/environment/wpc/sed_ero_controlhandbook/).

- 20) Erosion and sediment control measures shall be in place and functional before earth moving operations begin, and shall be constructed and maintained throughout the construction period. Temporary measures may be removed at the beginning of the work day, but shall be replaced at the end of the work day.
- 21) Litter, construction debris, and construction chemicals exposed to storm water shall be picked up prior to anticipated storm events (e.g. forecasted by local weather reports), or otherwise prevented from becoming a pollutant source for storm water discharges (e.g., screening outfalls, daily pick-up, etc.). After use, silt fences should be removed or otherwise prevented from becoming a pollutant source for storm water discharges.
- 22) Clearing, grubbing and other disturbance to the riparian vegetation shall be kept at the minimum necessary for slope construction and equipment operations. Unnecessary riparian vegetation removal, including trees, is prohibited.
- 23) Pre-construction vegetative ground cover shall not be destroyed, removed or disturbed more than 10 calendar days prior to grading or earth moving unless the area is seeded and/or mulched or other temporary cover is installed.
- 24) Appropriate steps shall be taken to ensure that petroleum products or other chemical pollutants are prevented from entering waters of the state. All spills shall be reported to the appropriate emergency management agency and to the division. In the event of a spill, measures shall be taken immediately to prevent pollution of waters of the state, including groundwater.
- 25) This general permit does not authorize impacts to cultural, historical or archaeological features or sites.
- 26) Failure to comply with the terms and conditions of this permit is a violation of the *Tennessee Water Quality Control Act of 1977* and is subject to penalty in accordance with T.C.A. §69-3-115.

APPROVED

Paul E. Davis, Director, Water Pollution Control



Nationwide Permit

No. 14, Linear Transportation Projects

Activities required for the construction, expansion, modification, or improvement of linear transportation projects (e.g., roads, highways, railways, trails, airport runways, and taxiways) in waters of the United States. For linear transportation projects in non-tidal waters, the discharge cannot cause the loss of greater than ½-acre of waters of the United States. For linear transportation projects in tidal waters, the discharge cannot cause the loss of greater than ⅓-acre of waters of the United States. Any stream channel modification, including bank stabilization, is limited to the minimum necessary to construct or protect the linear transportation project; such modifications must be in the immediate vicinity of the project.

This NWP also authorizes temporary structures, fills, and work necessary to construct the linear transportation project. Appropriate measures must be taken to maintain normal downstream flows and minimize flooding to the maximum extent practicable, when temporary structures, work, and discharges, including cofferdams, are necessary for construction activities, access fills, or dewatering of construction sites. Temporary fills must consist of materials, and be placed in a manner, that will not be eroded by expected high flows. Temporary fills must be removed in their entirety and the affected areas returned to preconstruction elevations. The areas affected by temporary fills must be revegetated, as appropriate.

This NWP cannot be used to authorize non-linear features commonly associated with transportation projects, such as vehicle maintenance or storage buildings, parking lots, train stations, or aircraft hangars.

Notification: The permittee must submit a pre-construction notification to the district engineer prior to commencing the activity if: (1) The loss of waters of the United States exceeds $^{1}/_{10}$ -acre; or (2) there is a discharge in a special aquatic site, including wetlands. (See general condition 31.)

(Sections 10 and 404)

Note: Some discharges for the construction of farm roads or forest roads, or temporary roads for moving mining equipment, may qualify for an exemption under Section 404(f) of the Clean Water Act (see 33 CFR 323.4).



Tennessee Valley Authority Section 26a Approval

Permit # 269427 Reservoir Lenoir City - Off Category 2 **DOT Project #** 07100-0125-94

lame	Company	1	Address			Phone/Email
	Tennessee	Department of	Suite 900, James K. Polk	Building 505		615-741-3655
	Transporta	ation	Deaderick street Nashvil	le TN 37243-1	402	DJwiseman@tn.go
ract(s)						
Subdivision/Lot(s)		Stream	Mile	Bank	Map Shee	t(s)
		Titus Cr			136 Quad S	hoot NIM
Subdivision: N/A		Titus Ci			150 Quad 5	HEEL INVV
	activities listed be		subject to the plans and	general and		
			subject to the plans and Length (ft., in.): 26			
The facilities and/or 1. Culvert - Roadway		low are APPROVED s		9'	special cond	ditions attached.
The facilities and/or 1. Culvert - Roadway		low are APPROVED s	Length (ft., in.): 26	9'	special cond	ditions attached.
The facilities and/or 1. Culvert - Roadway		low are APPROVED s	Length (ft., in.): 26	9'	special cond	ditions attached.

No construction shall commence until you have written approval or verification that no permit is required.

Applicant is also responsible for all local and state approvals that may be required relating to water quality. No construction shall commence until you have written approval or verification that no permit is required.

RIr Id: 269427

GENERAL AND STANDARD CONDITIONS Section 26a

General Conditions

- 1) You agree to make every reasonable effort to construct and operate the facility authorized herein in a manner so as to minimize any adverse impact on water quality, aquatic life, wildlife, vegetation, and natural environmental values.
- 2) This permit may be revoked by TVA by written notice if:
 - a) the structure is not completed in accordance with approved plans;
 - b) if in TVA's judgment the structure is not maintained in a good state of repair and in good, safe, and substantial condition;
 - c) the structure is abandoned;
 - d) the structure or work must be altered or removed to meet the requirements of future reservoir or land management operations of the United States or TVA;
 - e) TVA finds that the structure has an adverse effect upon navigation, flood control, or public lands or reservations;
 - f) all invoices related to this permit are not timely paid;
 - g) you no longer have sufficient property rights to maintain a structure at this location; or
 - h) a land use agreement (e.g., license, easement, lease) for use of TVA land at this location related to this permit expires, is terminated or cancelled, or otherwise ceases to be effective.
- 3) If this permit for this structure is revoked, you agree to remove the structure, at your expense, upon written notice from TVA. In the event you do not remove the structure within 30 days of written notice to do so, TVA shall have the right to remove or cause to have removed, the structure or any part thereof. You agree to reimburse TVA for all costs incurred in connection with removal.
- 4) In issuing this Approval of Plans, TVA makes no representations that the structures or work authorized or property used temporarily or permanently in connection therewith will not be subject to damage due to future operations undertaken by the United States and/or TVA for the conservation or improvement of navigation, for the control of floods, or for other purposes, or due to fluctuations in elevations of the water surface of the river or reservoir, and no claim or right to compensation shall accrue from any such damage. By the acceptance of this approval, applicant covenants and agrees to make no claim against TVA or the United States by reason of any such damage, and to indemnify and save harmless TVA and the United States from any and all claims by other persons arising out of any such damage.
- 5) In issuing this Approval of Plans, TVA assumes no liability and undertakes no obligation or duty (in tort, contract, strict liability or otherwise) to the applicant or to any third party for any damages to property (real or personal) or personal injuries (including death) arising out of or in any way connected with applicant's construction, operation, or maintenance of the facility which is the subject of this Approval of Plans.
- 6) This approval shall not be construed to be a substitute for the requirements of any federal, state, or local statute, regulation, ordinance, or code, including, but not limited to, applicable building codes, now in effect or hereafter enacted. State 401 water quality certification may apply.
- 7) The facility will not be altered, or modified, unless TVA's written approval has been obtained prior to commencing work.
- 8) You understand that covered second stories are prohibited by Section 1304.204 of the Section 26a Regulations.
- 9) You agree to notify TVA of any transfer of ownership of the approved structure to a third party. Third party is required to make application to TVA for permitting of the structure in their name (1304.10). Any permit which is not transferred within 60 days is subject to revocation.
- 10) You agree to stabilize all disturbed areas within 30 days of completion of the work authorized. All land-disturbing activities shall be conducted in accordance with Best Management Practices as defined by Section 208 of the Clean Water Act to control erosion and sedimentation to prevent adverse water quality and related aquatic impacts. Such practices shall be consistent with sound engineering and construction principles; applicable federal, state, and local statutes, regulations, or ordinances; and proven techniques for controlling erosion and sedimentation, including any required conditions under Section 6 of the Standard Conditions.
- 11) You agree not to use or permit the use of the premises, facilities, or structures for any purposes that will result in draining or dumping into the reservoir of any refuse, sewage, or other material in violation of applicable standards or requirements relating to pollution control of any kind now in effect or hereinafter established.

03-04-2015 02:03 pm Page 1 of 2

RIr Id: 269427

- 12) The Native American Graves Protection and Repatriation Act and the Archaeological Resources Protection Act apply to archaeological resources located on the premises of land connected to any application made unto TVA. If LESSEE {or licensee or grantee (for easement) or applicant (for 26a permit)} discovers human remains, funerary objects, sacred objects, objects of cultural patrimony, or any other archaeological resources on or under the premises, LESSEE {or licensee, grantee, or applicant} shall immediately stop activity in the area of the discovery, make a reasonable effort to protect the items, and notify TVA by telephone (865-228-1374). Work may not be resumed in the area of the discovery until approved by TVA.
- 13) You should contact your local government official(s) to ensure that this facility complies with all applicable local floodplain regulations.
- 14) You agree to abide by the conditions of the vegetation management plan. Unless otherwise stated on this permit, vegetation removal is prohibited on TVA land.
- 15) You agree to securely anchor all floating facilities to prevent them from floating free during major floods.
- 16) You are responsible for accurately locating your facility, and this authorization is valid and effective only if your facility is located as shown on your application or as otherwise approved by TVA in this permit. The facility must be located on land owned or leased by you, or on TVA land at a location approved by TVA.
- 17) You agree to allow TVA employees access to your water use facilities to ensure compliance with any TVA issued approvals.
- 18) It is understood that you own adequate property rights at this location. If at any time it is determined that you do not own sufficient property rights, or that you have only partial ownership rights in the land at this location, this permit may be revoked. TVA may require the applicant to provide appropriate verification of ownership.
- 19) In accordance with 18 CFR Part 1304.9, Approval for construction covered by this permit expires 18 months after the date of issuance unless construction has been initiated.

Standard Conditions (Only items that pertain to this request have been listed.)

5) Bridges and Culverts

- b) Applicant agrees to construct culvert in phases, employing adequate streambank protection measures, such that the diverted streamflow is handled without creating streambank or streambed erosion/sedimentation and without preventing fish passage.
- c) Concrete box culverts and pipe culverts (and their extensions) must create/maintain velocities and flow patterns which offer refuge for fish and other aquatic life, and allow passage of indigenous fish species, under all flow conditions. Culvert floor slabs and pipe bottoms must be buried below streambed elevation, and filled with naturally occurring streambed materials. If geologic conditions do not allow burying the floor, it must be otherwise designed to allow passage of indigenous fish species under all flow conditions.
- e) You agree to remove demolition and construction by-products from the site for recycling if practicable, or proper disposal--outside of the 100-year floodplain. Appropriate BMPs will be used during the removal of any abandoned roadway or structures.

6) Best Management Practices

- a) You agree that removal of vegetation will be minimized, particularly any woody vegetation providing shoreline/streambank stabilization.
- d) You agree to keep equipment out of the reservoir or stream and off reservoir or stream banks, to the extent practicable (i.e., performing work "in the dry").
- e) You agree to avoid contact of wet concrete with the stream or reservoir, and avoid disposing of concrete washings, or other substances or materials, in those waters.
- f) You agree to use erosion control structures around any material stockpile areas.

Additional Conditions

03-04-2015 02:03 pm Page 2 of 2

Index Of Sheets

SHEET NAME	SHEET	NO.
TITLE SHEET		1
TYPICAL SECTIONS AND PAVEMENT SCHEE	DULE	2
UTILITY OWNERS & UTILITY NOTES		3
PRESENT LAYOUT		4 - 6
PROPOSED LAYOUT		4A-6A
PROFILES		4B-6B
PROFILE OF SIDE ROADS & STREETS		7
EXISTING BRIDGE DATA		8

NO EXCLUSIONS NO EQUATIONS

1000′ 2000′ 3000′

SPECIAL NOTES

THIS PROJECT TO BE CONSTRUCTED UNDER THE STANDARD SPECIFICATIONS OF THE TENNESSEE DEPARTMENT OF TRANSPORTATION DATED MARCH 1, 2006 AND ADDITIONAL SPECIFICATIONS AND SPECIAL PROVISIONS CONTAINED IN THE PLANS AND IN

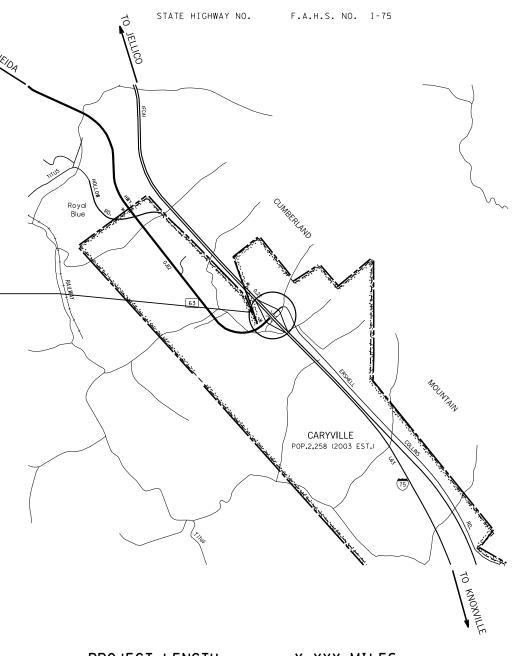
1 " = 1000

PROJECT LOCATION

STATE OF TENNESSEE DEPARTMENT OF TRANSPORTATION BUREAU OF ENGINEERING

CAMPBELL COUNTY

I-75: BRIDGE OVER KOPPERS ROAD (NBL) AND SR-63 (SBL) PRELIMINARY



PROJECT LENGTH

TENN.	YEAR	SHEET NO.		
I E ININ .	2014	1		
FED. AID PROJ. NO.	BR-I-75-3(15	5)		
STATE PROJ. NO.	07100-2125-94			

CAMPBELL COUNTY

CAMPBELL I-75

HYDRAULIC GRADE APPROVAL

V. D. DEGGES, CHIEF ENGINEER

APPROVED:

TRAFFIC DATA

29,230

32,980

2,707

21 % 70 MPH

60 - 40 32 %

ADT (2015)

ADT (2035)

DHV (2035)

T (DHV)

JOHN SCHROER, COMMISSIONER

	DEPARTMENT OF TRANSF RAL HIGHWAY ADMINIS	
APPROVED:		

TDOT ROADWAY SPEC. SUPER 2 MAYSOON HADDAD

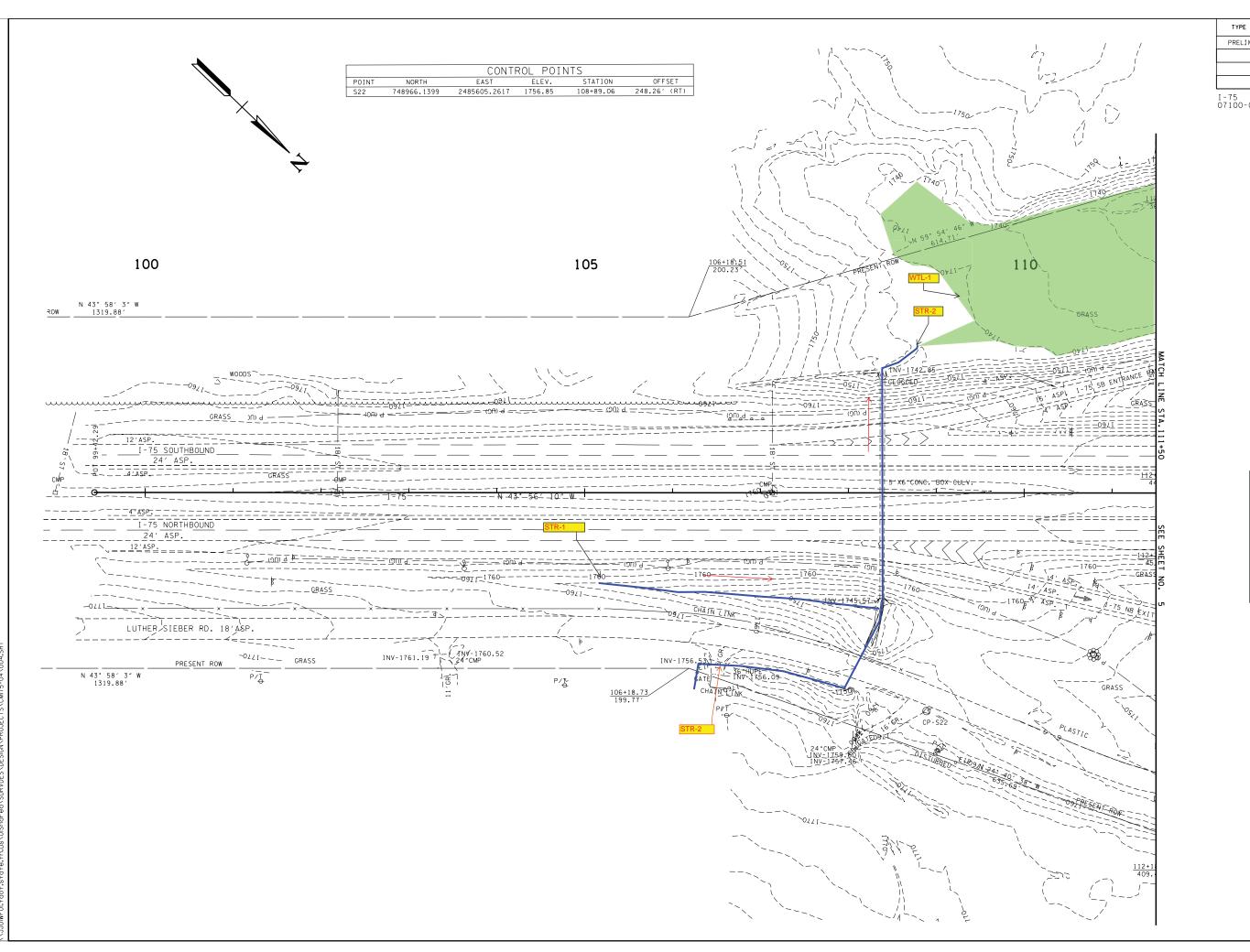
DESIGNER <u>MARK PARRISH</u> P.E. NO. 07100-0125-94 (NEPA)

115642.00

THE PROPOSAL CONTRACT.

PROPOSALS MAY BE REJECTED BY THE COMMISSIONER IF ANY OF THE UNIT PRICES CONTAINED THEREIN ARE OBVIOUSLY UNBALANCED, EITHER EXCESSIVE OR BELOW THE REASONABLE COST ANALYSIS VALUE.

X.XXX MILES



PROJECT NO. PRELIM. 2014 BR-I-75-3(155)

I-75 07100-0125-94

HYDRAULIC GRADE APPROVAL

SEALED BY

COORDINATES ARE NAD/83(1995), ARE DATUM ADJUSTED BY THE FACTOR OF 1.00009 AND TIED TO THE TGRN. ALL ELEVATIONS ARE REFERENCED TO THE NAVD 1988.

STATE OF TENNESSEE DEPARTMENT OF TRANSPORTATION

> PRESENT LAYOUT

STA.99+42.29 TO STA.111+50

100 07100-01		05	MTL-1 110	
© I - 75 SOUTHBOUND	25-94 DJECT NO. BR-I-75-3(155) +00.00 (CONST.)			MATCH LINE STA. 111+50
I-75 NORTHBOUND 24' ASP. LUTHER SIEBER RD. 18'ASP.		STR-1	14' ASP.	SEE SHEET NO. 5A

 TYPE
 YEAR
 PROJECT NO.
 SHEET NO.

 PRELIM.
 2014
 BR-I-75-3(155)
 4A

07100-0125-94

CAMPBELL CO. (R.O.W.)

HYDRAULIC GRADE APPROVAL

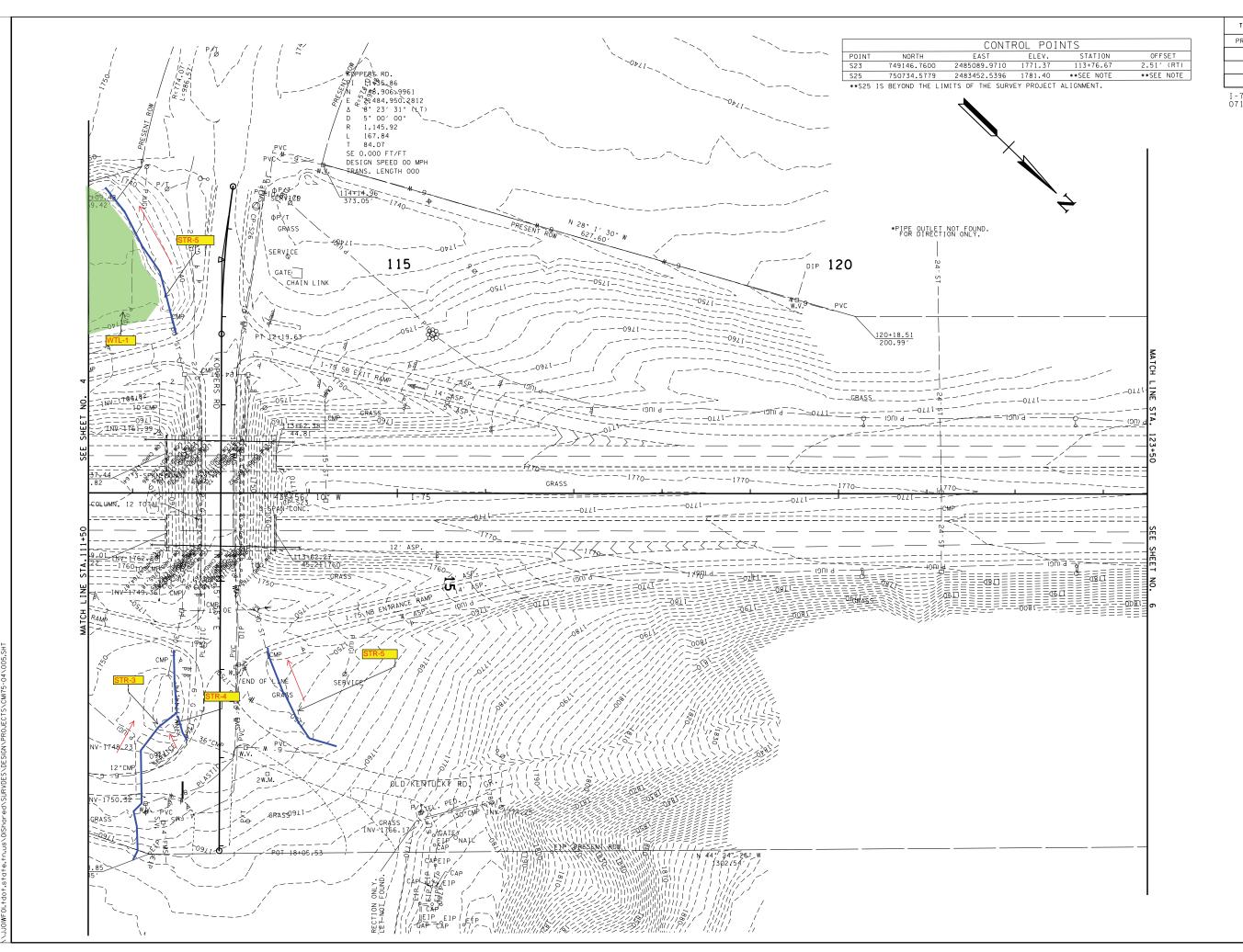
SEALED BY

COORDINATES ARE NAD/83(1995), ARE DATUM ADJUSTED BY THE FACTOR OF 1.00009 AND TIED TO THE TORN, ALL ELEVATIONS ARE REFERENCED TO THE NAVD 1988.

STATE OF TENNESSEE
DEPARTMENT OF TRANSPORTATION

PROPOSED LAYOUT

STA.99+42.29 TO STA.111+50



 TYPE
 YEAR
 PROJECT NO.
 SHEET NO.

 PRELIM.
 2014
 BR-I-75-3(155)
 5

I-75 07100-0125-94

CAMPBELL CO.

HYDRAULIC GRADE APPROVAL

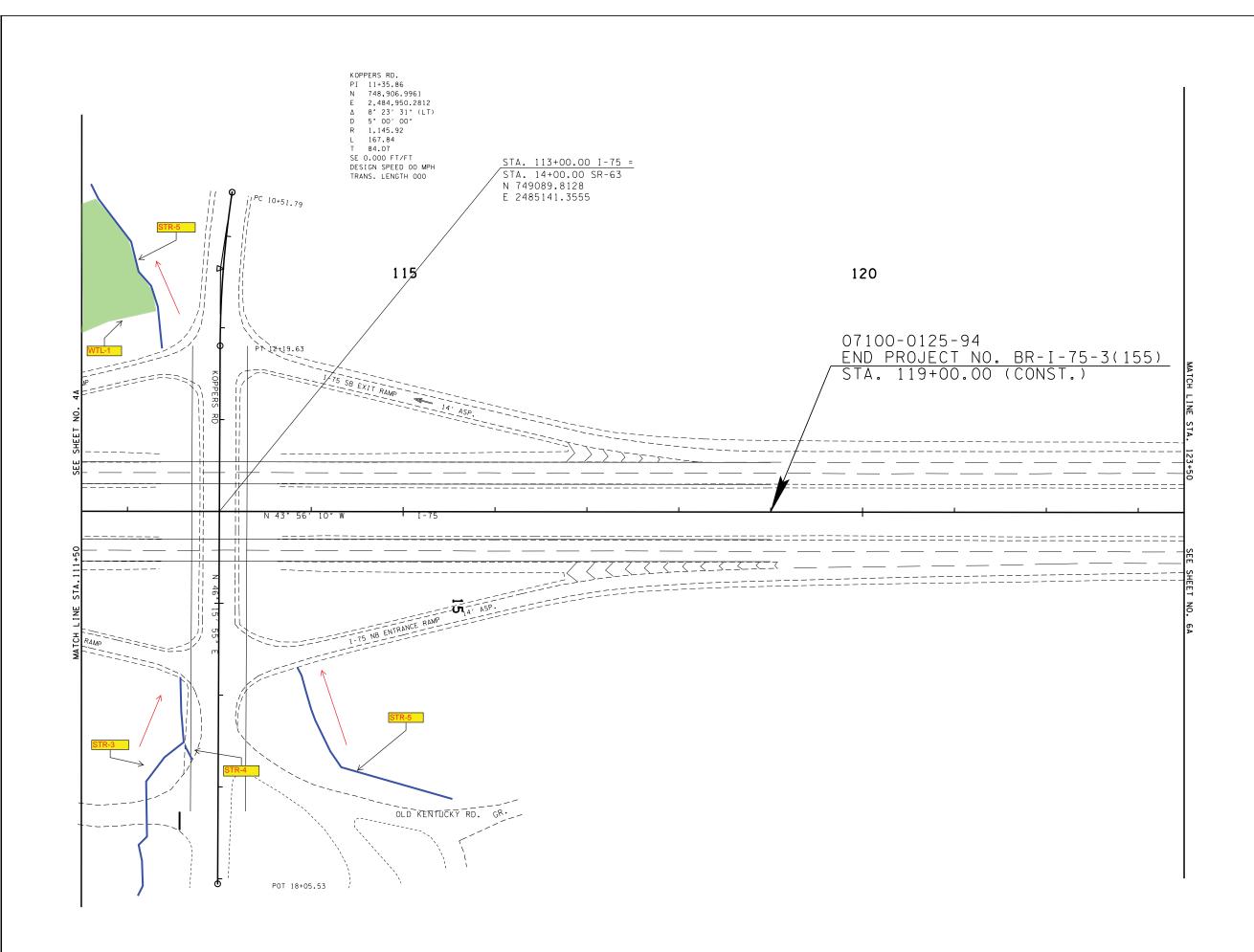
SEALED BY

COORDINATES ARE NAD/83(1995), ARE DATUM ADJUSTED BY THE FACTOR OF NOOOO9 AND TIED TO THE TORN, ALL ELEVATIONS ARE REFERENCED TO THE NAVD 1988.

STATE OF TENNESSEE Department of transportation

> PRESENT LAYOUT

STA.111+50 TO STA.123+50



 TYPE
 YEAR
 PROJECT NO.
 SHEET NO.

 PRELIM.
 2014
 BR-I-75-3(155)
 5A

I-75 07100-0125-94

CAMPBELL CO. 25-94 (R.O.W.)

HYDRAULIC GRADE APPROVAL

SEALED BY

COORDINATES ARE NAD/83(1995). ARE DATUM ADJUSTED BY THE FACTOR OF 1.00009 AND TIED TO THE TGRN. ALL ELEVATIONS ARE REFERENCED TO THE NAVD 1988.

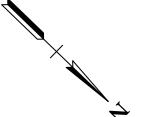
STATE OF TENNESSEE
DEPARTMENT OF TRANSPORTATION

PROPOSED LAYOUT

STA.111+50 TO STA.123+50

TYPE	YEAR	PROJECT NO.	SHEET NO.
PRELIM.	2014	BR-I -75-3(155)	6

I-75 07100-0125-94 CAMPBELL CO



DISTURBED

		CONT	ROL POI	NTS	
POINT	NORTH	EAST	ELEV.	STATION	OFFSET
S24	749797.3250	2484343.8760	1773.64	123+62.83	83.37′ (LT)
S25	750734.5779	2483452.5396	1781.40	**SEE NOTE	**SEE NOTE

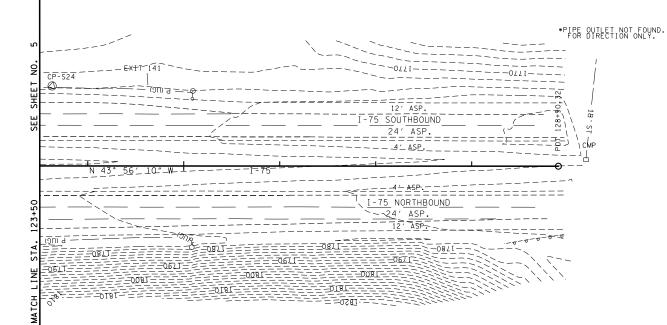
**\$25 IS BEYOND THE LIMITS OF THE SURVEY PROJECT ALIGNMENT.

125

N 43° 58′ 3″ W 1002.50′

PRESENT ROW

PRESENT ROW



N 43* 58′ 3″ W 500.00′ HYDRAULIC GRADE APPROVAL

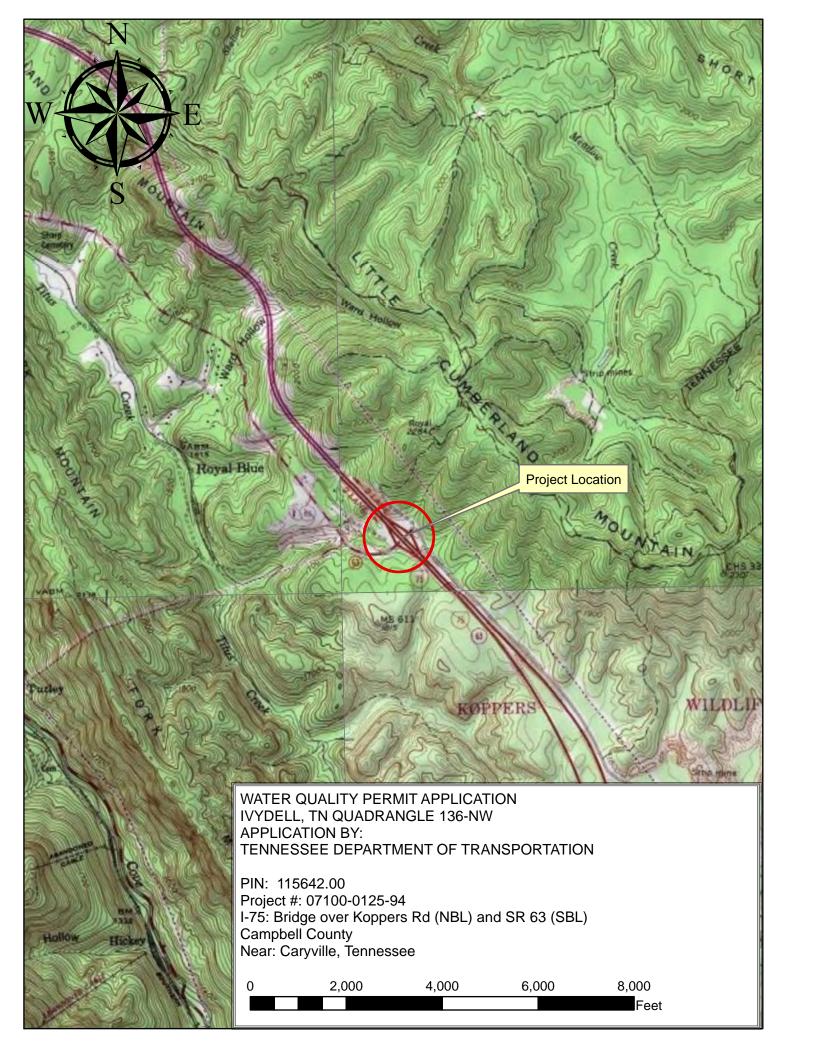
SEALED BY

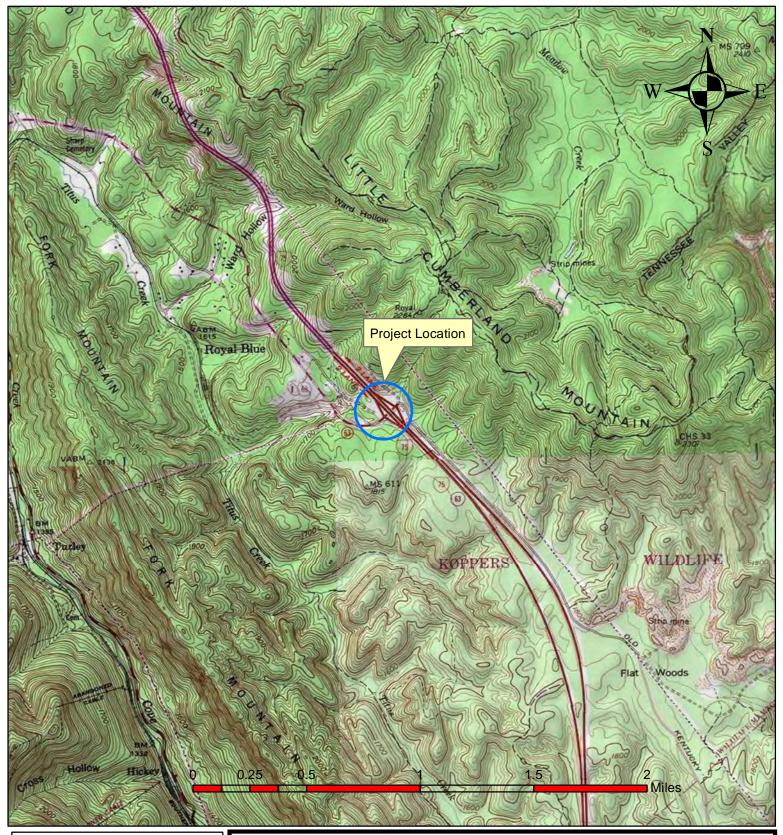
COORDINATES ARE NAD/83(1995), ARE DATUM ADJUSTED BY THE FACTOR OF 1.00009 AND TIED TO THE TGRN. ALL ELEVATIONS ARE REFERENCED TO THE NAVD 1988.

STATE OF TENNESSEE
DEPARTMENT OF TRANSPORTATION

PRESENT LAYOUT

STA.123+50 TO STA.128+90.32







Project Location Map I-75: Bridge over Koppers Road and SR-63 Campbell County, TN

Ivydale, TN 136-NW

Date: 11/20/13





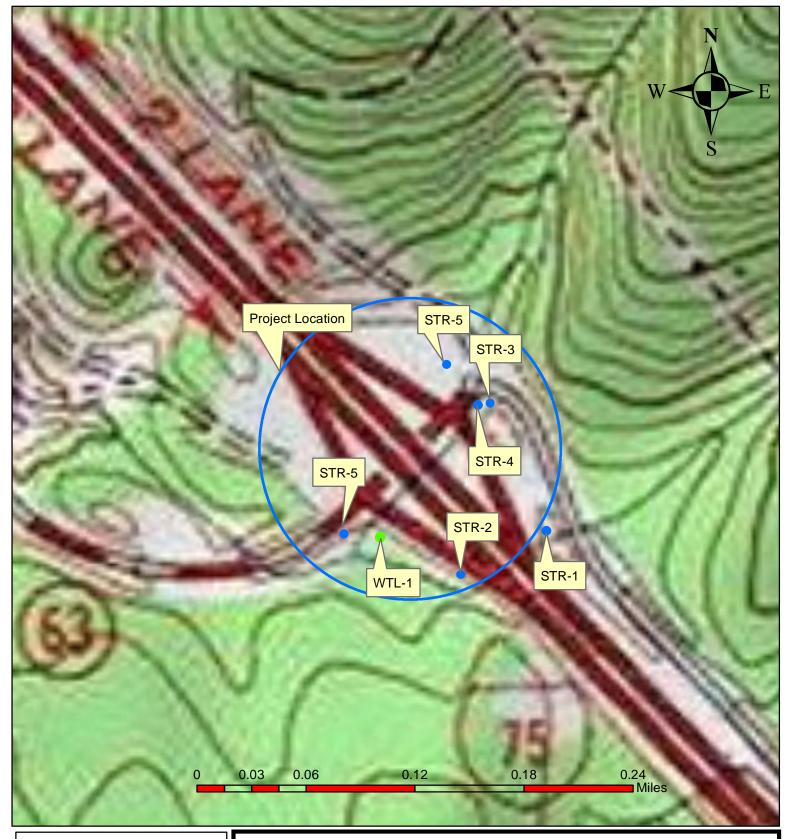


Project Location Map I-75: Bridge over Koppers Road and SR-63 Campbell County, TN

Ivydale, TN 136-NW

Date: 11/20/13







Water Resources Map I-75: Bridge over Koppers Road and SR-63 Campbell County, TN

lvydale, TN 136-NW

Date: 11/20/13



TVA RESTRICTED INFORMATION

JOINT APPLICATION FORM Department of the Army/TVA

OMB No. 3316-0060 Exp. Date 08/31/2016

The Department of the Army (DA) permit program is authorized by Section 10 of the Rivers and Harbors Act of 1899 and Section 404 of the Clean Water Act (P.L. 95-217). These laws require permits authorizing structures and work in or affecting navigable waters of the United States and the discharge of dredged or fill material into waters of the United States. Section 26a of the Tennessee Valley Authority Act, as amended, prohibits the construction, operation, or maintenance of any structure affecting navigation, flood control, or public lands or reservations across, along, or in the Tennessee River or any of its tributaries until plans for such construction, operation, and maintenance have been submitted to and approved by the Tennessee Valley Authority (TVA).

Name and Mailing Address of Applicant:	Name, Mailing Address, and Title of Authorized Agent:
Free A. A. delegano	Frank Address
Email Address:	Email Address:
Telephone Number: Home	Telephone Number: Home
Office	Office
Mobile	Mobile
Facility/Activity Location (include all known information): Address:	
Subdivision, Lot No., and/or Tax Parcel No.:	
Stream Name and Mile:	Longitude/Latitude:
Application submitted to DA TVA	
Date activity is proposed to commence:	Date activity is proposed to be completed:
needed.	he source of discharge or fill material. Please attach additional sheets if
application, and that to the best of my knowledge and belief such ir I possess the authority to undertake the proposed activities. I under Authorized Agent listed above and such Agent may act on my beha	erstand that TVA and the U.S. Army Corps of Engineers may contact an alf on all aspects of this application. I agree that, if this application is and any special conditions that may be imposed by TVA. Please
Date Name of Applicant (Printed)	Signature of Applicant
willfully falsifies, conceals, or covers up by any trick, scheme, or devi	ne jurisdiction of any department or agency of The United States knowingly and ce a material fact or makes any false, fictitious or fraudulent statements or ame to contain any false, fictitious or fraudulent statement or entry, shall be fined e appropriate DA fee will be assessed when a permit is issued.
Names, addresses, and telephone numbers of adjoining property o	wners, lessees, etc., whose properties also join the waterway:

TVA RESTRICTED INFORMATION					
List of previous DA/TVA per Previous Property Owner (if		Permit Number	_	Date	_
Is any portion of the activity for which authorization is sought now complete? Yes No (If "Yes" attach explanation) Month and year the activity was completed: Indicate the existing work on the drawings.					
List all approvals or certifica deposits, or other activities	tions required by other federal, intersta described in this application.	ate, state, or local agen	cies for any struc	ctures, construction, discharge	эѕ,
Issuing Agency	Type Approval	Identification No.	Date of Applic	cation Date of Approva	al
☐ Yes ☐ No (If Project plans or drawings, o accompany the application.	roval for the activity described herein a "Yes" attach explanation) n paper suitable for reproduction no la Submit the application to the appropried for additional information.	rger than 11 x 17 inche	es or in electronic	c format (dxf, docx, or pdf), mu	ust nat
U.S.A	A.C.E. Offices		TVA Off	fices	
U.S. Army Corps of Engineers Eastern Regulatory Field Office 501 Adesa Parkway., Suite 250 Lenoir City, Tennessee 37771 (865) 986-7296 U.S. Army Corps of Engineers Regulatory Branch 3701 Bell Road Nashville, Tennessee 37214 (615) 369-7500 U.S. Army Corps of Engineers Norfolk District P.O. Box 338 Abingdon, Virginia 24212 (276) 623-5259	U.S. Army Corps of Engineers Savannah District The Plaza, Suite 130 1590 Adamson Parkway Morrow, Georgia 30260-1763 (678) 422-2729 U.S. Army Corps of Engineers Western Regulatory Field Office 2042 Beltline Road, SW, Bldg C, Suite 415 Decatur, Alabama 35602 (256) 350-5620 U.S. Army Corps of Engineers Asheville Regulatory Field Office 151 Patton Avenue, Room 208 Asheville, North Carolina 28801-5006 (828) 271-4856	Tennessee Valley Author Chattanooga Regional Or 1101 Market Street, PSC Chattanooga, Tennessee 1-800-882-5263 Tennessee Valley Author Gray Regional Office 106 Tri-Cities Business P Gray, Tennessee 37615 1-800-882-5263 Tennessee Valley Author Guntersville Regional Office Guntersville, Alabama 35 1-800-882-5263 Tennessee Valley Author Cuntersville, Alabama 35 1-800-882-5263 Tennessee Valley Author Cuntersville, Alabama 35 1-800-882-5263	ffice : 1E-C e 37402-2801 rrity Park Drive rity fice 59, CAB 1A-GVA 5976-7196	Tennessee Valley Authority Morristown Regional Office 3726 E. Morris Boulevard Morristown, Tennessee 37813-12 1-800-882-5263 Tennessee Valley Authority Murphy Regional Office 4800 US Highway 64 West, Suite Murphy, North Carolina 28906 1-800-882-5263 Tennessee Valley Authority Muscle Shoals Regional Office Post Office Box 1010, MPB 1H Muscle Shoals, Alabama 35662-10 1-800-882-5263 Tennessee Valley Authority Paris Regional Office 2835-A East Wood Street	102

Privacy Act Statement

1-800-882-5263

Lenoir City, Tennessee 37772-5664

1-800-882-5263

Paris, Tennessee 38242-5948

This information is being requested in accordance with Section 26a of the TVA Act as cited on the front page of this form. Disclosure of the information requested is voluntary; however, failure to provide any required information or documents may result in a delay in processing your application or in your being denied a Section 26a permit. An application that is not complete will be returned for additional information. TVA uses this information to assess the impact of the proposed project on TVA programs and the environment and to determine if the project can be approved. Information in the application is made a matter of public record through issuance of a public notice if warranted. Routine uses of this information include providing to federal, state, or local agencies, and to consultants, contractors, etc., for use in program evaluations, studies, or other matters involving support services to the program; to respond to a congressional inquiry concerning the application or Section 26a program; and for oversight or similar purposes, corrective action, litigation or law enforcement.

Burden Estimate Statement

Public reporting burden for this collection of information is estimated to average 2 hours per response, including the time for reviewing instructions, searching existing data sources, gathering and maintaining the data needed, and completing and reviewing the collection of information. Send comments regarding this burden estimate or any other aspect of this collection of information, including suggestions for reducing this burden to Agency Clearance Officer, Tennessee Valley Authority, 1101 Market Street, Chattanooga, Tennessee 37402; and to the Office of Management and Budget, Paperwork Reduction Project (3316-0060), Washington, D.C. 20503.



STATE OF TENNESSEE DEPARTMENT OF TRANSPORTATION

ENVIRONMENTAL DIVISION

SUITE 900, JAMES K. POLK BUILDING 505 DEADERICK STREET NASHVILLE, TENNESSEE 37243-1402 (615) 741-3655

JOHN C. SCHROER
COMMISSIONER

GOVERNOR

GOVERNOR

February 13, 2015

Ms. Caitlin Elam
Natural Resource Section
Tennessee Department of Environment and Conservation
11th Floor William R. Snodgrass Tennessee Tower
312 Rosa L. Parks Avenue
Nashville, Tennessee 37243

Subject: PE No.: 07100-0125-94

PIN: 115642.00

Federal Funding #: BR-I-75-3(155) I-75: Bridge over Koppers Road (NBL)

and SR 63 (SBL) Campbell County

Permits Needed by: March 4, 2015

Dear Ms. Elam:

The Tennessee Department of Transportation is proposing to replace the existing Interstate 75 bridges over Koppers Road and State Route 63. The proposed replacement will be a single structure to accommodate both north and south bound lanes of I-75. The existing interstate bridges were constructed in 1964 and are beginning to deteriorate based on their age. Some of the issues include:

- scaling, cracking, leaching, chloride saturation and spalling of the concrete;
- exposed rebar with rust stains on concrete;
- substandard guardrail at approaches;
- and deck deflection under truck traffic.

The sufficiency ratings of the structures are 49.9 and 48.9. A majority of these issues could be addressed with repairs, but the chloride saturation has caused the reinforcement steel within the concrete to corrode. The cross-section of the steel has decreased due to the corrosion which reduces the load carrying ability of the beams. The reduction of reinforced steel size has caused the bond with the concrete to break, and the concrete and steel aren't working as a unit. The lack of cohesiveness is the cause of the deck deflections. The structures are still functional and won't collapse without immediate repairs, but due to obvious deflection in the deck under truck loads, replacement of the structures is needed soon.

Ms. Caitlin Elam: February 13, 2015 Page 2

The proposed structure's piers will be located outside the existing piers so traffic can continue to use the existing structures during construction. Additionally the relocated piers will provide additional room for SR 63/Koppers Rd to widen. Shoulders for the road will be widened from 4 feet to 12 feet. Wider shoulders will improve the safety of the roadway. The location of the proposed southeast pier is above an existing 36 inch storm sewer pipe that conveys STR-5 under SR 63/Koppers Rd side slope. The 36 inch culvert will have to be relocated since the pier footing will be in the location of the existing pipe. The proposed culvert will be relocated northwest of the existing pipe under the east bound lane of SR 63/Koppers Rd. In accordance with T.C.A. 69-3-108(b), this office is submitting form CN-1091 identifying where the permit may be needed.

The primary purpose of the proposed project is to replace the old deteriorating I-75 bridges over SR 63/Koppers Rd. Due to worsening condition of the bridges, replacing the structures are crucial to maintain a safe roadway for the public. The chloride saturation has corroded the reinforcement steel within the concrete to the point that the truck loads are causing deflection in the deck. Since the damage is to the reinforcement steel, repairs won't remedy the issue. Without a structure replacement, the bridges' load capacity will continue to decrease. The dual bridges are being replaced by a single structure. The proposed structure will be 133'-3" wide with each direction of traffic including a 30 foot interior shoulder (to be used in future lane additions), two 12 foot travel lanes, and a 12 foot outside shoulder with a 7.5 inch parapet wall. In addition to the work on I-75, the shoulders along SR 63/Koppers Rd are being widened from 4 feet to 12 feet to meet recommended width standards. As a result of the proposed structure, the 36 inch storm sewer running adjacent to SR 63/Koppers Rd will be relocated to accommodate the southeast pier's footing. Based on the deflecting in the structure and substandard shoulder widths, the proposed improvements are needed.

Since the most crucial damage has occurred to the reinforcement steel, repairs can't rectify the corroded steel and the no-build option is not feasible due to the potential of the bridges failing. Based on the current deflecting occurring on the bridge decks, repairs or no-build are not viable options.

By copy of this letter, we are also applying for a Section 26a permit or a letter of no objection from the Tennessee Valley Authority. Appropriate information is enclosed. This project will not cause any loss of flood storage or power storage volumes.

Please refer to the enclosed feature impact and summary tables for detailed information regarding environmental feature locations, proposed environmental feature impacts, required environmental permits, FEMA floodplain designations, etc.

The proposed stream impacts due to the culvert relocation won't impact any additional open stream. Since the culvert must shift to the northeast to avoid the footing of the proposed pier, the length of the stream will increase due to the additional culvert. The relocation of the culvert will increase the stream length by 4 ft.

Efforts were made during the planning and design phases of this project to avoid impacts to waters of the U.S. and waters of the State to the extent practicable, and to minimize impacts that were not avoidable. Mitigation for these impacts has been proposed on the project site, where practicable.

A letter was sent from TDOT to the USFWS on February 26, 2014, requesting information on species that may be present in the vicinity of the proposed project. In response, dated March

Ms. Caitlin Elam: February 13, 2015 Page 3

17, 2014, the USFWS concluded that no federally listed or proposed species or designated critical habitats are known to exist within project limits.

A search of the TDEC Division of Natural Areas, endangered species database, was conducted on February 12, 2015. This database search, paired with the findings from a site visit conducted on November 22, 2013, identified two listed species within one mile of the proposed site. The two species were not considered likely present within the right-of-way because the current habitat is unsuitable. Please refer to the attached Species Review Forms for more information.

An email was sent from TDOT to the TWRA on February 26, 2014, requesting information on species that may be present in the vicinity of the proposed project. In a response email dated March 28, 2014, the TWRA stated suitable habitat is not present within the work area for the Four-toed Salamander and the proposed BMP's would be sufficient to protect species for this project.

Since the project is on an interstate, it falls under the Section 106 Exemption Regarding Effects to Interstate Highway System for both historic preservation and archaeology. Section 106 document is included for your review.

It is the opinion of this office that all other aspects of the project not specifically mentioned in this letter meet the criteria for the General Permit for Wet Weather Conveyances. Please refer to the enclosed Form G for more information.

This project is currently scheduled for the March 4, 2015 turn-in. We would greatly appreciate your initial review and request for additional information needed, or issuance of the public notice, within 15 days of receipt of our application; and issuance of the permits as soon as possible.

If you have any questions or we can be of further assistance please contact me at (615) 532-4554 or Robbie Stephens at (615) 253-7693.

Sincerely,

DJ Wiseman

Senior Transportation Project Specialist, Environmental Permits Section

Enclosures

JLH: DJW: RMS

cc: Mr. Jimmy Smith, TDEC

Ms. Kelly Baxter, TVA

ec:

Ms. Jeanene Woodruff, TDEC

Ms. Kelly Baxter, TVA

Mr. Jay Norris, HQ (Region 1) Construction Office Ms. Mary Howard, Region 1 Construction Office Mr. Danny Oliver, Region 1 Project Development

Mr. John Barrett, Region 1

Ms. Caitlin Elam: February 13, 2015 Page 4

Mr. Mark Doty, Region 1 Environmental Coordinator

Mr. Keven Brown, Region 1 Ecology Section Mr. Baxter Wilson, TDOT Compliance Mr. Hugh (Chip) Hannah, TDOT Compliance

Mr. John Hewitt, Natural Resources Office

Ms. DJ Wiseman, Region 1 Permits Section

Permit File

TVA RESTRICTED INFORMATION

OMB No. 3316-0060 Exp. Date 08/31/2016



Section 26a Permit and Land Use Application Applicant Disclosure Form

By signing the Joint Application Form (Department of Army/TVA) or TVA's Land Use Application and again below, you agree to disclose any business, political, or financial interest that may present an actual or potential conflict of interest with TVA. If a new significant business, political, or financial interest is obtained during the period of the time that the application is under review, you agree to file an additional disclosure.

Disc	lose if any of the following apply to you	(check all that apply ☑). I am:	
	An elected government official		
	A policy making level employee of an	entity that regulates TVA or its activities	
	A management level employee of a pe	ower customer of TVA	
	A TVA Director		
	A TVA employee		
	An immediate family member of one of	of the above	
	A representative of a corporation or en name, and identify which of the above	ntity submitting an application and one of the above applies to you.	es to me. Print entity or corporation
		ntity submitting an application and the corporation or entit e. Print entity or corporation name, and identify the partn	
	None of the above		
	vou have any other business or personatick one) Yes No If yo	al relationships not covered in your answers above that coes, provide more detail here.	ould appear to be a conflict of interest
		plicant Disclosure Form being made available to the publ	ic in response to an appropriate
		est made under the Freedom of Information Act.	
	ise sign and return this form with yo ned form.	ur application package. Your application cannot be p	rocessed without receipt of this
Na	me of applicant (Printed)	Signature of Applicant	Date

All applications and communications that occur as part of the application process may be made public to the extent permitted by applicable law, including the Freedom of Information Act and the Privacy Act, and could be reviewed formally by the Office of Inspector General (OIG). All written correspondence regarding your request may be forwarded to the TVA Chief Ethics and Compliance Officer (CECO) and the OIG, and all oral communication between TVA and the applicant regarding this request may be documented and maintained by TVA. Inquiries concerning your application from any person who falls into one of the categories described above will be disclosed to the CECO and OIG.

Privacy Act Statement

This information is being requested in accordance with Sections 4(k), 15d, 26a, and/or 31 of the TVA Act; 40 U.S.C. § 1314; 30 U.S.C. § 185; 16 U.S.C. § 667b; and/or 40 U.S.C. § 483. Disclosure of the information requested is voluntary; however, failure to provide any required information or documents may result in a delay in processing your application or in your application being denied. An application that is not complete will be returned for additional information. TVA uses this information to assess the impact of the proposed project on TVA programs and the environment and to determine if the project can be approved. Information in the application is made a matter of public record through issuance of a public notice if warranted. Routine uses of this information include providing to federal, state, or local agencies, and to consultants, contractors, etc., for use in program evaluations, studies, or other matters involving support services to the program; to respond to a congressional inquiry concerning the application or the applicable program; and for oversight or similar purposes, corrective action, litigation, or law enforcement.



STATE OF TENNESSEE DEPARTMENT OF TRANSPORTATION

ENVIRONMENTAL DIVISION

SUITE 900, JAMES K. POLK BUILDING 505 DEADERICK STREET NASHVILLE, TENNESSEE 37243-1402 (615) 741-3655

JOHN C. SCHROER
COMMISSIONER

BILL HASLAM GOVERNOR

MEMORANDUM

TO: Maysoon Haddad

Region 1 Design

FROM: Keven Brown

Region 1 Ecology

DATE: May 2, 2014

SUBJECT: I-75:Bridge over Koppers Road and SR-63

Campbell County, TN

PIN: 115642.00 P.E. # 07100-0125-94

An ecological evaluation of the subject project has been conducted with the following results:


X Wetlands identified in project impact area: WTL-1

X Streams present: STR-1, STR-2, STR-3, STR-4 and STR-5

X Protected species not present within project impact area:

Please incorporate this information into the project plans as needed. Thank you for your assistance with this project. If you have any questions or comments please contact me at Keven.Brown@tn.gov or 865-594-2437.

Copy: Ataur Rahman – w/attachment John Hewitt: - w/attachments Jon Zirkle – w/attachments Kent Fox – w/attachments Ann Andrews – w/attachments Project File: - w/attachments





Project Location Map I-75: Bridge over Koppers Road and SR-63 Campbell County, TN

Ivydale, TN 136-NW

Date: 11/20/13








Project Location Map I-75: Bridge over Koppers Road and SR-63 Campbell County, TN

Ivydale, TN 136-NW

Date: 11/20/13





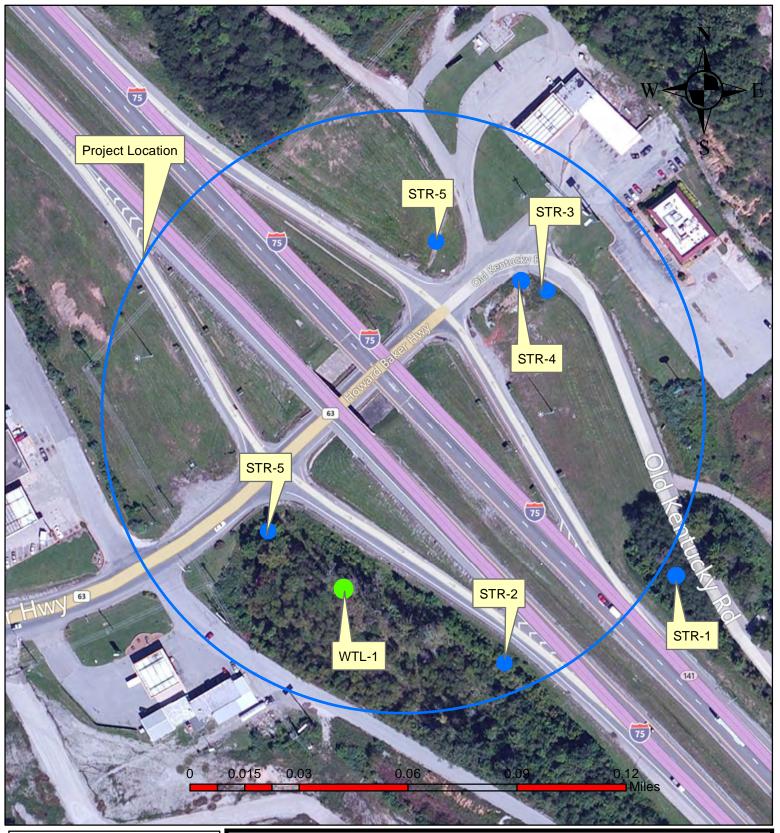


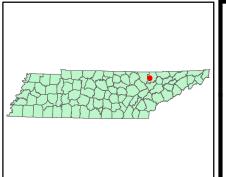
Water Resources Map I-75: Bridge over Koppers Road and SR-63 Campbell County, TN

lvydale, TN 136-NW

Date: 11/20/13







Water Resources Map I-75: Bridge over Koppers Road and SR-63 Campbell County, TN

lvydale, TN 136-NW

Date: 11/20/13

PIN 115642.00 PE # 07100-0125-94



Ecology Field Data Sheet: Water Resources

Project: (Campbell: I-75 Bridge over Koppers Road and SR-63, PE No., 07100-4136-04 PIN 119178.00)

Date of survey: 11/22/13 and 01/09/14 Biologist: Matt Bowling Affiliation: AMEC

1-Station: from plans	105+00 RT to STA 108+30 RT	108+30 CL
2-Map label and name	STR-1	STR-2
3-Latitude/Longitude	36.37758 -84.24413	36.37716 -84.2449
4-Potential impact	runoff	runoff
5-Feature description:		Tallon
what is it	stream	stream
blue-line on topo? (y/n)	n	V
defined channel (y/n)	V	V
straight or meandering	straight	meandering
channel bottom width	2'	4'
top of bank width	3'	6'
bank height and slope ratio	1', 1:1	2', 1:1
avg. gradient of stream (%)	<5%	<5%
substratum	Soil-10% gravel-40% cobble-50%	Soil-10% gravel-60% cobble-30%
riffle/run/pool	30-40-30	40-30-30
width of buffer zone	LB-25' RB-25'	LB-25' RB-25'
water flow	yes	yes
water depth	1"-3"	1"-3"
water width	4'	4'
general water quality	good	good
OHWM indicators	wrack lines	wrack lines
groundwater connection	yes	yes
bank stability: LB, RB	LB-good RB-good	LB-good RB-good
dominant species: LB, RB	LB-sycamore RB-sweetgum	LB-sweetgum RB-sweetgum
overhead canopy (%)	50%	50%
benthos	none observed	stoneflies
fish	none observed	minnows
algae or other aquatic life	none observed	none observed
habitat assessment score	92	97
photo number (s)	3	4
rainfall information	11/19-0.00, 11/20-0.00, 11/21-0.00	11/19-0.00, 11/20-0.00, 11/21-0.00
6- HUC code & name (12-digit)	060102051105-Cove Creek	060102051105-Cove Creek
7-Confirmed by:	not necessary-obvious	not necessary-obvious
8-Mitigation	n/a	n/a
9-ETW	n	n
10-303 (d) List		- ''
	n	n
11-Assessed	not assessed	not assessed
12-Notes		
Estimate size (acres) of lake or pond if applicable; provide any pertinent information needed to better describe feature; indicate if hydrologic determination form was		
completed.		

Ecology Field Data Sheet: Water Resources

Project: (Campbell: I-75 Bridge over Koppers Road and SR-63, PE No., 07100-4136-04 PIN 119178.00)

Date of survey: 11/22/13 and 01/09/14 Biologist: Matt Bowling Affiliation: AMEC

1-Station: from plans	108+00 to STA 112+00 LT	Koppers Road- STA 16+50 RT
2-Map label and name	WTL-1	STR-3
3-Latitude/Longitude	36.37757 -84.24590	36.37847 -84.24525
4-Potential impact	runoff	runoff
5-Feature description:	Tanon	Tullon
what is it	wetland	atroom
blue-line on topo? (y/n)	n/a	stream
defined channel (y/n)	n/a	n
straight or meandering	n/a	n straight
channel bottom width	n/a	1'
top of bank width	n/a	2'
bank height and slope ratio	n/a	1', 1:1
avg. gradient of stream (%)	n/a	<5%
substratum	n/a	soil/shale-100%
riffle/run/pool	n/a	n/a
width of buffer zone	n/a	LB-0' RB-0'
water flow	n/a	
water flow water depth	n/a	yes 1"
water depth water width	n/a	6"
general water quality	n/a	good
OHWM indicators	n/a	n good
groundwater connection	n/a	
bank stability: LB, RB	n/a	yes LB-poor RB-poor
dominant species: LB, RB	black willow	LB-fescue RB-fescue
overhead canopy (%)	100%	0%
benthos	n/a	aquatic snails
fish	n/a	none observed
algae or other aquatic life	n/a	none observed
habitat assessment score	n/a	80
photo number (s)	5 and 6	7 and 8
rainfall information	11/19-0.00, 11/20-0.00, 11/21-0.00	11/19-0.00, 11/20-0.00, 11/21-0.00
6- HUC code & name (12-digit)	060102051105-Cove Creek	060102051105-Cove Creek
7-Confirmed by:	not necessary-obvious	not necessary-obvious
8-Mitigation	n/a	n/a
9-ETW	n/a	n
10-303 (d) List	11/4	"
	n/a	n
11-Assessed	n/a	not assessed
12-Notes Estimate size (acres) of lake or pond if applicable; provide any pertinent information needed to better describe feature; indicate if hydrologic determination form was completed.		

Ecology Field Data Sheet: Water Resources

Project: (Campbell: I-75 Bridge over Koppers Road and SR-63, PE No., 07100-4136-04 PIN 119178.00)

Date of survey: 11/22/13 and 01/09/14 Biologist: Matt Bowling Affiliation: AMEC

1 Station: from plans	STA 112+00 CL	Koppers Rd STA 16+00 LT and 12+00 R
1-Station: from plans		• •
2-Map label and name	STR-4	STR-5
3-Latitude/Longitude	36.37841 -84.24533	36.3791 -84.24533
4-Potential impact	runoff	runoff
5-Feature description:		
what is it	stream (CMP outlet)	stream
blue-line on topo? (y/n)	n	у
defined channel (y/n)	n	у
straight or meandering	n/a	straight
channel bottom width	n/a	2'
top of bank width	n/a	4'
bank height and slope ratio	n/a	2', 1:1
avg. gradient of stream (%)	n/a	<5%
substratum	n/a	rip rap
riffle/run/pool	n/a	100/0/0
width of buffer zone	n/a	LB-0' RB-0'
water flow	n/a	yes
water depth	n/a	1"-3"
water width	n/a	4'
general water quality	n/a	good
OHWM indicators	n/a	none
groundwater connection	n/a	yes
bank stability: LB, RB	n/a	LB-good RB-good
dominant species: LB, RB	n/a	LB-fescue RB-fescue
overhead canopy (%)	none observed	0%
benthos	aquatic snails	none observed
fish	none observed	none observed
algae or other aquatic life	none observed	none observed
habitat assessment score	n/a	n/a
photo number (s)	9	10, 11, and 12
rainfall information	11/19-0.00, 11/20-0.00, 11/21-0.00	11/19-0.00, 11/20-0.00, 11/21-0.00
6- HUC code & name		
(12-digit)	060102051105-Cove Creek	060102051105-Cove Creek
7-Confirmed by:	not necessary-obvious	not necessary-obvious
8-Mitigation	n/a	n/a
9-ETW	n	n
	11	11
10-303 (d) List	n	n
11-Assessed	not assessed	yes-fully supporting
12-Notes Estimate size (acres) of lake or pond if applicable; provide any pertinent information needed to better describe feature; indicate if hydrologic determination form was completed.	STR-4 is a short segment of CMP that drains into STR-3.	

WETLAND DETERMINATION DATA FORM – Eastern Mountains and Piedmont

Project/Site: Campbell Co. I-75 Bridge over Koppers Road ar	nd SR-63 Map Label: WTL-1
P.E. and PIN: 07100-0125-94 115642.00	Date: 11/22/13 Station: STA 108+00 LT to STA 112+00 LT
	HUC 12 (code and name): 060102051105 Cove Creek
Landform (hillslope, terrace, etc.): depression	ocal relief (concave, convex, none): concave Slope (%): n/a
Subregion (LRR or MLRA): Lat: 36.37757	Long: -84.24590 Datum: NAD-83
	NWI classification:
Are climatic / hydrologic conditions on the site typical for this time of y	ear? Yes ✓ No (If no, explain in Remarks.)
Are Vegetation, Soil, or Hydrology significantl	
Are Vegetation, Soil, or Hydrology naturally p	roblematic? (If needed, explain any answers in Remarks.)
SUMMARY OF FINDINGS – Attach site map showin	g sampling point locations, transects, important features, etc.
Hydrophytic Vegetation Present? Yes _ ✓ No Hydric Soil Present? Yes _ ✓ No	Is the Sampled Area within a Wetland? Yes No
Wetland Hydrology Present? Yes No	Willing Westand: 163 No
Remarks: Photos: 5 and 6 Buffer (ft.): Approximate Size (ac.): 1-2 ac Portion Affected (permanent) (ac.): Portion Affected (temporary) (ac.):	Confirmation (by, date): Mitigation (to be included in design): n/a Notes:
HYDROLOGY	
Wetland Hydrology Indicators:	Secondary Indicators (minimum of two required)
 Water Marks (B1) Sediment Deposits (B2) Drift Deposits (B3) Algal Mat or Crust (B4) Iron Deposits (B5) Inundation Visible on Aerial Imagery (B7) ✓ Water-Stained Leaves (B9) Aquatic Fauna (B13) Presence of R Recent Iron R Thin Muck Su Other (Explain 	Plants (B14) Sparsely Vegetated Concave Surface (B8) Fide Odor (C1) Drainage Patterns (B10) Substituting Roots (C3) Moss Trim Lines (B16) Eleduced Iron (C4) Dry-Season Water Table (C2) Eleduction in Tilled Soils (C6) Crayfish Burrows (C8) Frace (C7) Saturation Visible on Aerial Imagery (C9)
Field Observations: Surface Water Present? Yes No Depth (inchest Not with the present in the pres	S): na Wetland Hydrology Present? Yes No
YTD Rainfall totals are greater than Normal	os, previous irispections), ii avaliable.
Remarks:	

VEGETATION (Four Strata) – Use scientific names of plants.

Franc Stratum / Diat air	Absolute	Dominant		Dominance Test worksheet:
ree Stratum (Plot size:) Salix nigra	% Cover	Species?	OBL	Number of Dominant Species
Platinus occidentalis	10		FACW	That Are OBL, FACW, or FAC: 4 (A)
				Total Number of Dominant
				Species Across All Strata: 4 (B)
				Percent of Dominant Species
				That Are OBL, FACW, or FAC: 100% (A/E
				Prevalence Index worksheet:
				Total % Cover of: Multiply by:
				OBL species x 1 =
apling/Shrub Stratum (Plot size:)		= Total Cov	er	FACW species x 2 =
				FAC species x 3 =
				FACU species x 4 =
				UPL species x 5 =
				Column Totals: (A) (B
				Prevalence Index = B/A =
				Hydrophytic Vegetation Indicators:
				1 - Rapid Test for Hydrophytic Vegetation
				✓ 2 - Dominance Test is >50%
				3 - Prevalence Index is ≤3.0 ¹
)		= Total Cov		4 - Morphological Adaptations ¹ (Provide supporting
erb Stratum (Plot size: 10' x10')		- Total Gov	Ci	data in Remarks or on a separate sheet)
Juncus effusus	40		FACW	Problematic Hydrophytic Vegetation ¹ (Explain)
Typha lattifolia	40		OBL	,
carex sp.	20			¹ Indicators of hydric soil and wetland hydrology must be present, unless disturbed or problematic.
				Definitions of Four Vegetation Strata:
				Definitions of Four Vegetation Strata.
				Tree – Woody plants, excluding vines, 3 in. (7.6 cm) of
				more in diameter at breast height (DBH), regardless o height.
				Sapling/Shrub – Woody plants, excluding vines, less than 3 in. DBH and greater than 3.28 ft (1 m) tall.
)				
1.				Herb – All herbaceous (non-woody) plants, regardless
2.				of size, and woody plants less than 3.28 ft tall.
·	400	= Total Cov	er	Woody vine – All woody vines greater than 3.28 ft in
oody Vine Stratum (Plot size:)				height.
				Hydrophytic Vegetation
				Present? Yes No

Map Label: WTL-1

SOIL

Profile Desc	ription: (Describe t	o the depth	needed to docu	ment the i	ndicator o	or confirm	n the ab	sence of indicators.)
Depth	Matrix	0/		ox Features			_	
(inches)	Color (moist)		Color (moist)	%	Type ¹	Loc ²		ture Remarks
0-10"	10YR 4/1	2.	5Y 4/6				silty o	clay
								
-								
·								
¹ Type: C=Co	ncentration, D=Depl	etion, RM=Re	educed Matrix, M	IS=Masked	Sand Gra	ins.	² Locat	ion: PL=Pore Lining, M=Matrix.
Hydric Soil I		·						Indicators for Problematic Hydric Soils ³ :
Histosol	(A1)		Dark Surfac	e (S7)				2 cm Muck (A10) (MLRA 147)
Histic Ep	ipedon (A2)		Polyvalue B	elow Surfa	ce (S8) (M	LRA 147,	148)	Coast Prairie Redox (A16)
Black His			Thin Dark S			47, 148)		(MLRA 147, 148)
	n Sulfide (A4)		Loamy Gley	,	F2)			Piedmont Floodplain Soils (F19)
	Layers (A5)		✓ Depleted Ma					(MLRA 136, 147)
	ck (A10) (LRR N)	(0.44)	Redox Dark					Red Parent Material (TF2)
	Below Dark Surface rk Surface (A12)	(ATT)	Depleted Date					Very Shallow Dark Surface (TF12)Other (Explain in Remarks)
	ucky Mineral (S1) (L	RR N	Redox Depi Iron-Mangai			RR N		Other (Explain in Nemarks)
	147, 148)	ixix ix,	MLRA 1		C3 (1 12) (L	,		
	leyed Matrix (S4)		Umbric Surf		MLRA 13	6, 122)		³ Indicators of hydrophytic vegetation and
	edox (S5)		Piedmont FI				l 8)	wetland hydrology must be present,
	Matrix (S6)							unless disturbed or problematic.
Restrictive L	ayer (if observed):							
Type:			_					
Depth (inc	ches):		_				Hydr	ic Soil Present? Yes No
Remarks:							1	



Photo 1: STA 114+00 LT View of I-75 over Koppers Road facing northeast. Photograph taken 11/22/13.



Photo 2. STA 115+00 RT View of I-75 over Koppers Road facing southwest. Photograph taken 11/22/13.



Photo 3: STA 107+00 RT View of STR-1 facing southeast. (upstream) Photograph taken 01/09/14.



Photo 4: STA 108+30 LT View of STR-2 from I-75 facing west (downstream). Photograph taken 11/22/13.



Photo 5: STA 112+00 LT View of WTL-1 from I-75 facing southwest. Photograph taken 11/22/13.



Photo 6: STA 112+50 LT View of WTL-1 from I-75 facing south. Photograph taken 11/22/13.



Photo 7: Koppers Rd. STA 16+50 RT. View of STR-3 facing east (upstream). Photograph taken 11/22/13.



Photo 8: Koppers Rd. STA 16+50 RT. View of STR-3 facing east (upstream). Photograph taken 01/09/14.



Photo 9: Koppers Rd. STA 16+50 RT View of STR-4 facing northeast (outlet). Photograph taken 01/09/14.



Photo 10: Koppers Rd. STA 17+00 LT View of STR-5 from I-75 facing southeast (downstream). Photograph taken 11/22/13.



Photo 11: Koppers Rd. STA 17+00 LT View of STR-5 from I-75 facing southeast (downstream). Photograph taken 01/09/14.



Photo 12: Koppers Rd. STA 12+00 RT. View of STR-5 facing south (downstream). Photograph taken 11/22/13.

Index Of Sheets

SHEET NAME SHEET NO. TITLE SHEET ______ TYPICAL SECTIONS AND PAVEMENT SCHEDULE__ 2 UTILITY OWNERS & UTILITY NOTES_____ 3 PRESENT LAYOUT_____ 4-6 PROPOSED LAYOUT_____ 4A-6A PROFILES _____ 4B-6B PROFILE OF SIDE ROADS & STREETS _____ 7 EXISTING BRIDGE DATA _____ 8

NO EXCLUSIONS

NO EQUATIONS

1000′ 2000′ 3000′

SPECIAL NOTES

SPECIFICATIONS AND SPECIAL PROVISIONS CONTAINED IN THE PLANS AND IN

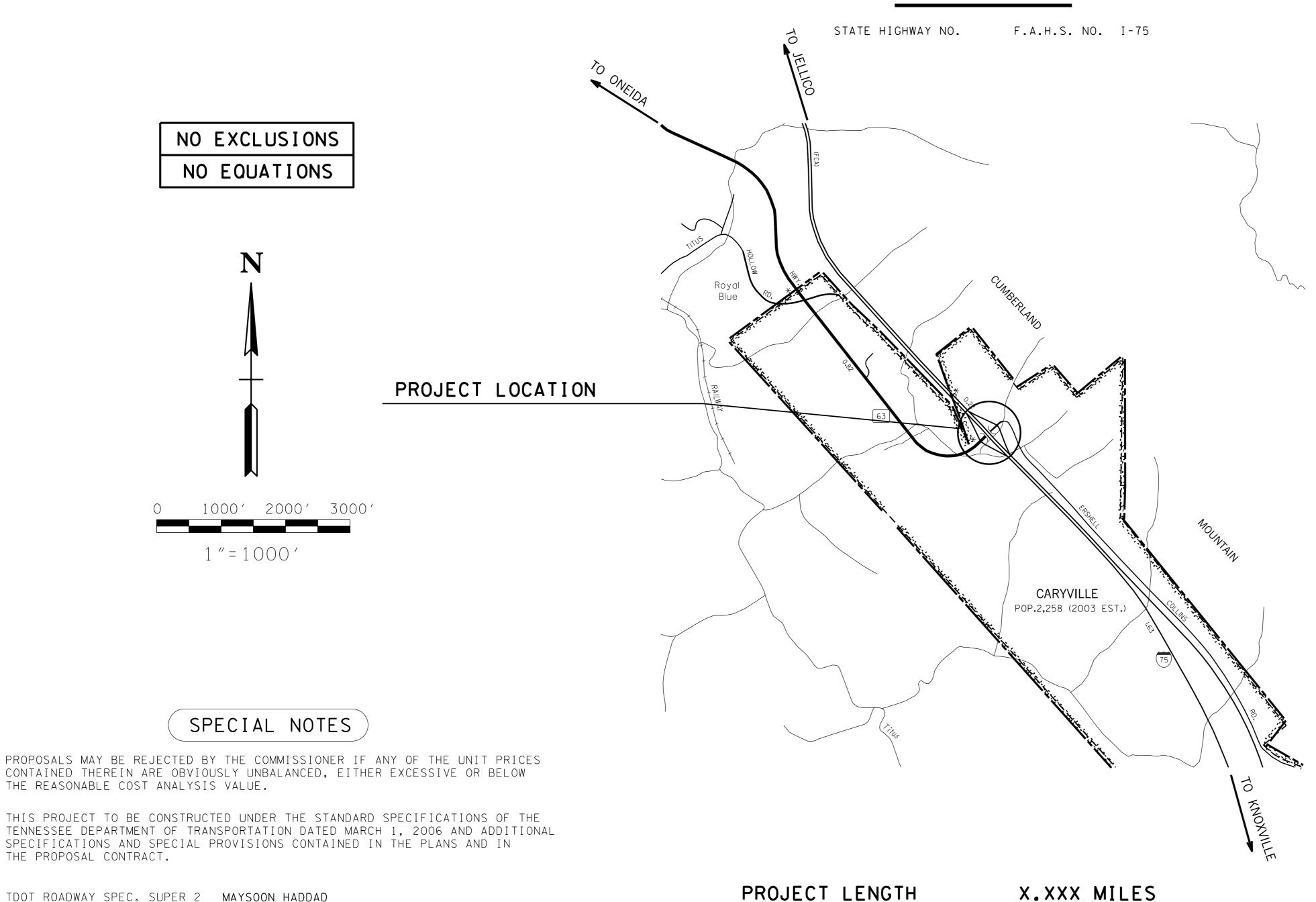
1 "= 1000 '

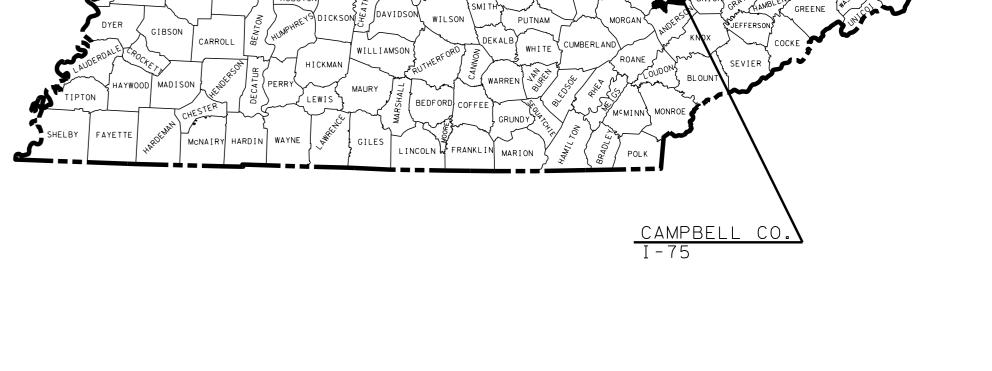
STATE OF TENNESSEE DEPARTMENT OF TRANSPORTATION BUREAU OF ENGINEERING

TENN. 2014 BR-I-75-3(155) 07100-2125-94

CAMPBELL COUNTY

I-75: BRIDGE OVER KOPPERS ROAD (NBL) AND SR-63 (SBL) PRELIMINARY





HYDRAULIC GRADE APPROVAL

DATE:

APPROVED:

DATE

U.S. DEPARTMENT OF TRANSPORTATION FEDERAL HIGHWAY ADMINISTRATION APPROVED:

DIVISION ADMINISTRATOR

TDOT ROADWAY SPEC. SUPER 2 MAYSOON HADDAD

P.E. NO. 07100-0125-94 (NEPA)

THE REASONABLE COST ANALYSIS VALUE.

115642.00

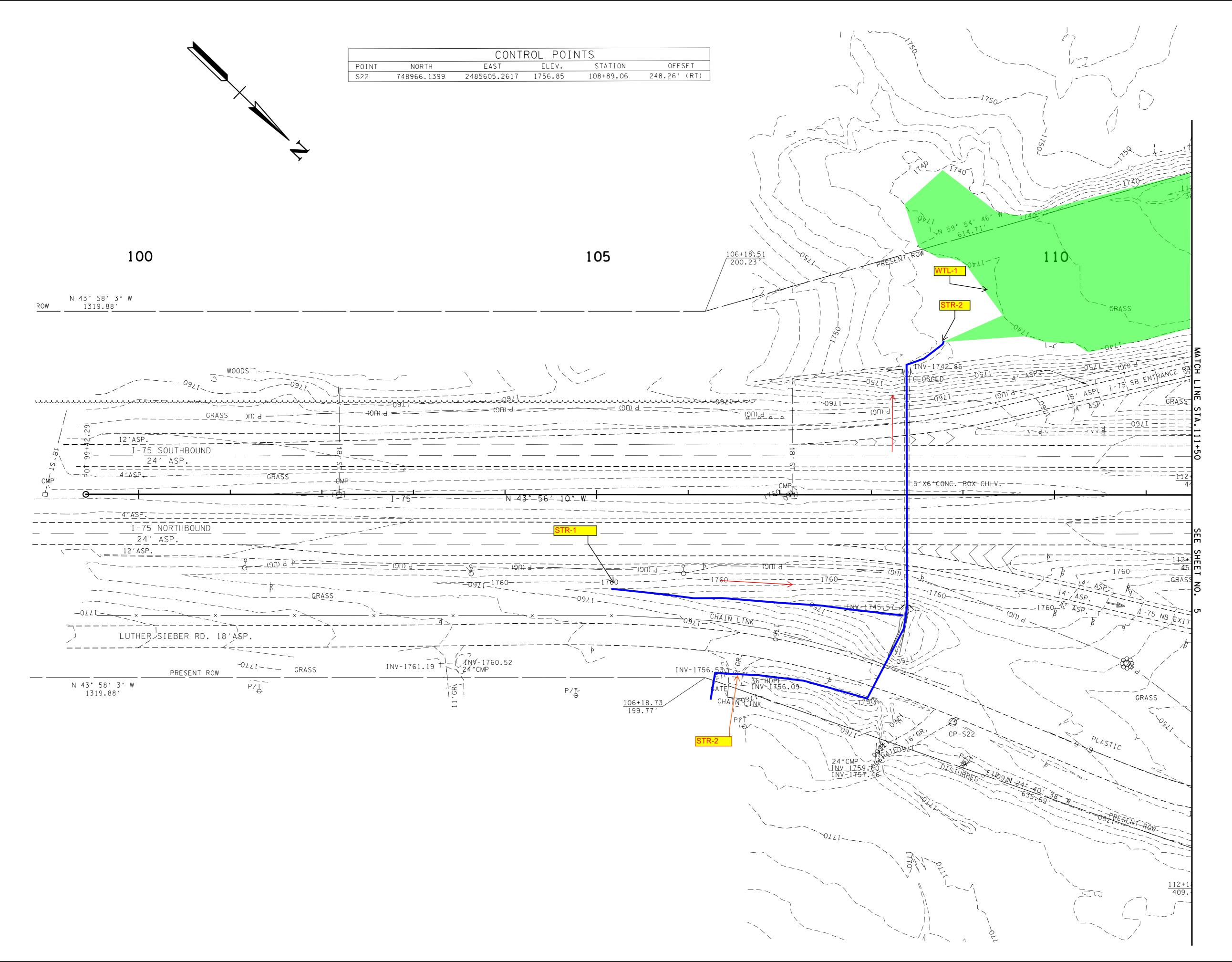
THE PROPOSAL CONTRACT.

DESIGNER <u>MARK PARRIS</u>H

21 % 70 MPH

TRAFFIC DATA ADT (2015) 29,230 ADT (2035) 32,980 2,707 DHV (2035) 60 - 40 32 % T (ADT)

T (DHV)



TYPE	YEAR	PROJECT NO.	NO.
PRELIM.	2014	BR-I-75-3(155)	4

I-75 07100-0125-94 CAMPBELL CO. (R.O.W.)

HYDRAULIC GRADE APPROVAL

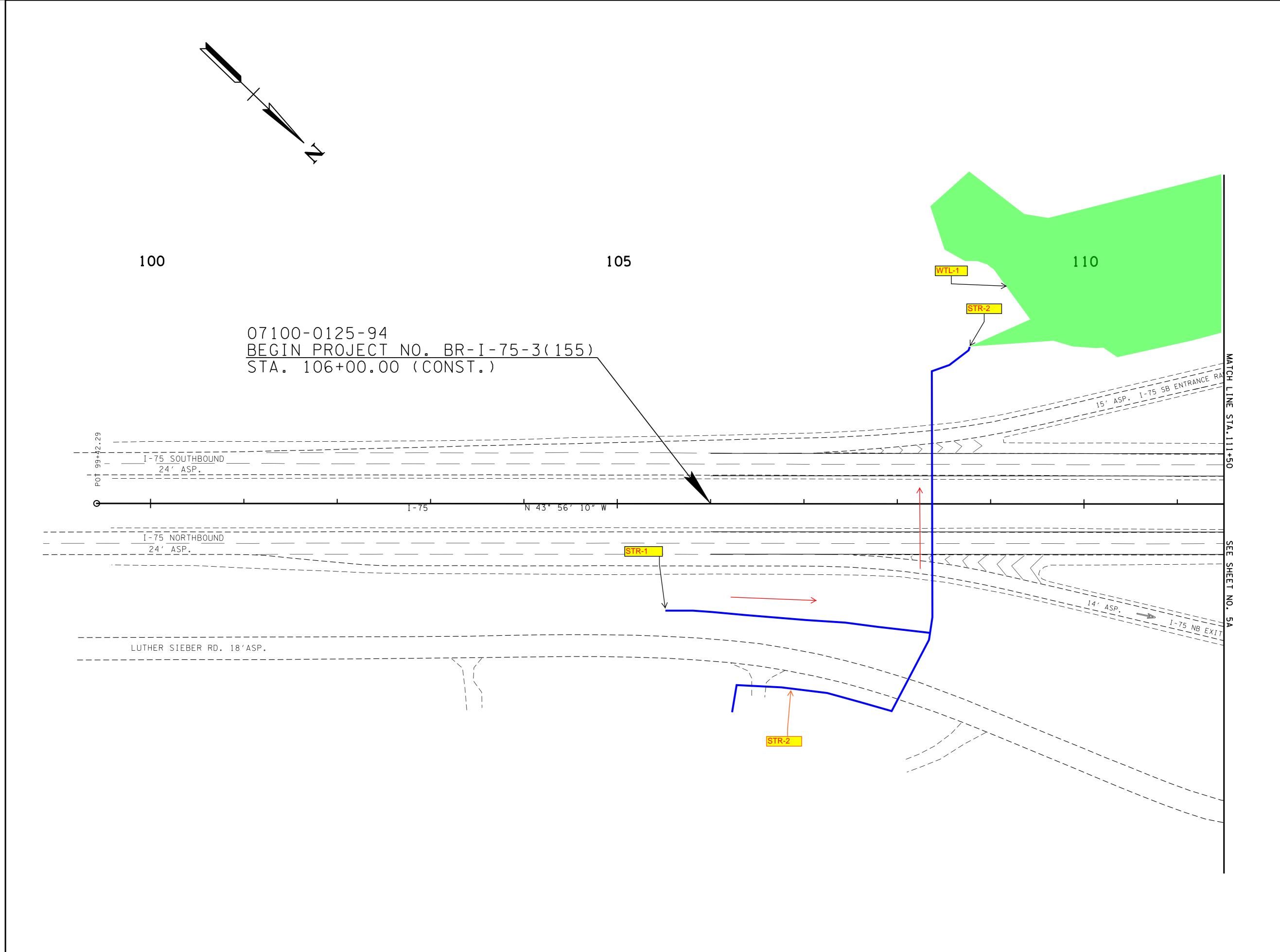
SEALED BY

COORDINATES ARE NAD/83(1995),
ARE DATUM ADJUSTED BY THE
FACTOR OF 1.00009 AND TIED TO
THE TGRN. ALL ELEVATIONS ARE
REFERENCED TO THE NAVD 1988.

STATE OF TENNESSEE
DEPARTMENT OF TRANSPORTATION

PRESENT LAYOUT

STA.99+42.29 TO STA.111+50



TYPE YEAR PROJECT NO. SHEET NO.

PRELIM. 2014 BR-I-75-3(155) 4A

I-75 07100-0125-94

CAMPBELL CO. (R.O.W.)

HYDRAULIC GRADE APPROVAL

SEALED BY

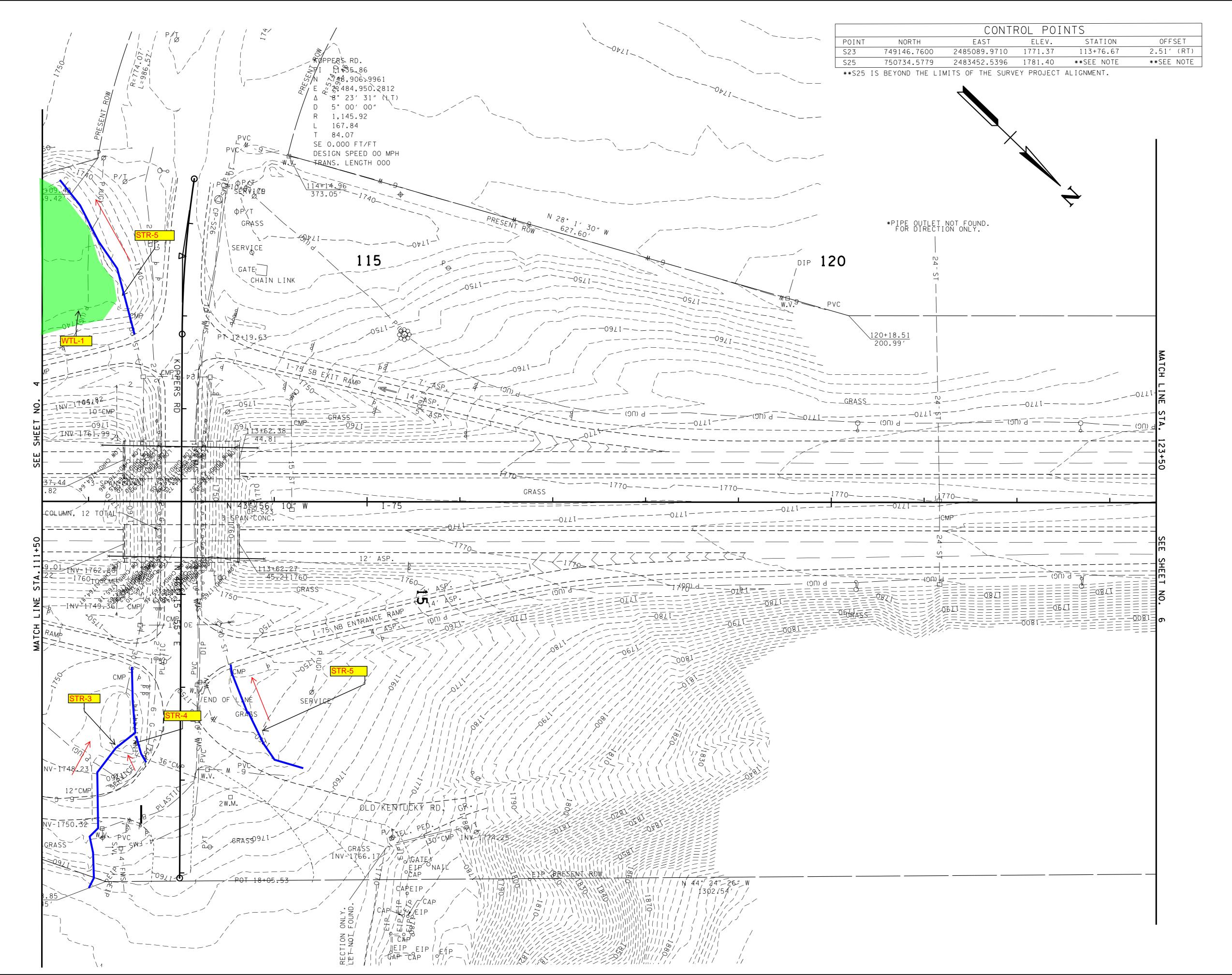
COORDINATES ARE NAD/83(1995), ARE DATUM ADJUSTED BY THE FACTOR OF 1.00009 AND TIED TO THE TGRN. ALL ELEVATIONS ARE REFERENCED TO THE NAVD 1988.

STATE OF TENNESSEE

DEPARTMENT OF TRANSPORTATION

PROPOSED LAYOUT

STA.99+42.29 TO STA.111+50



PROJECT NO. BR-I-75-3(155) PRELIM.

I-75 07100-0125-94

CAMPBELL CO. (R.O.W.)

GRADE APPROVAL

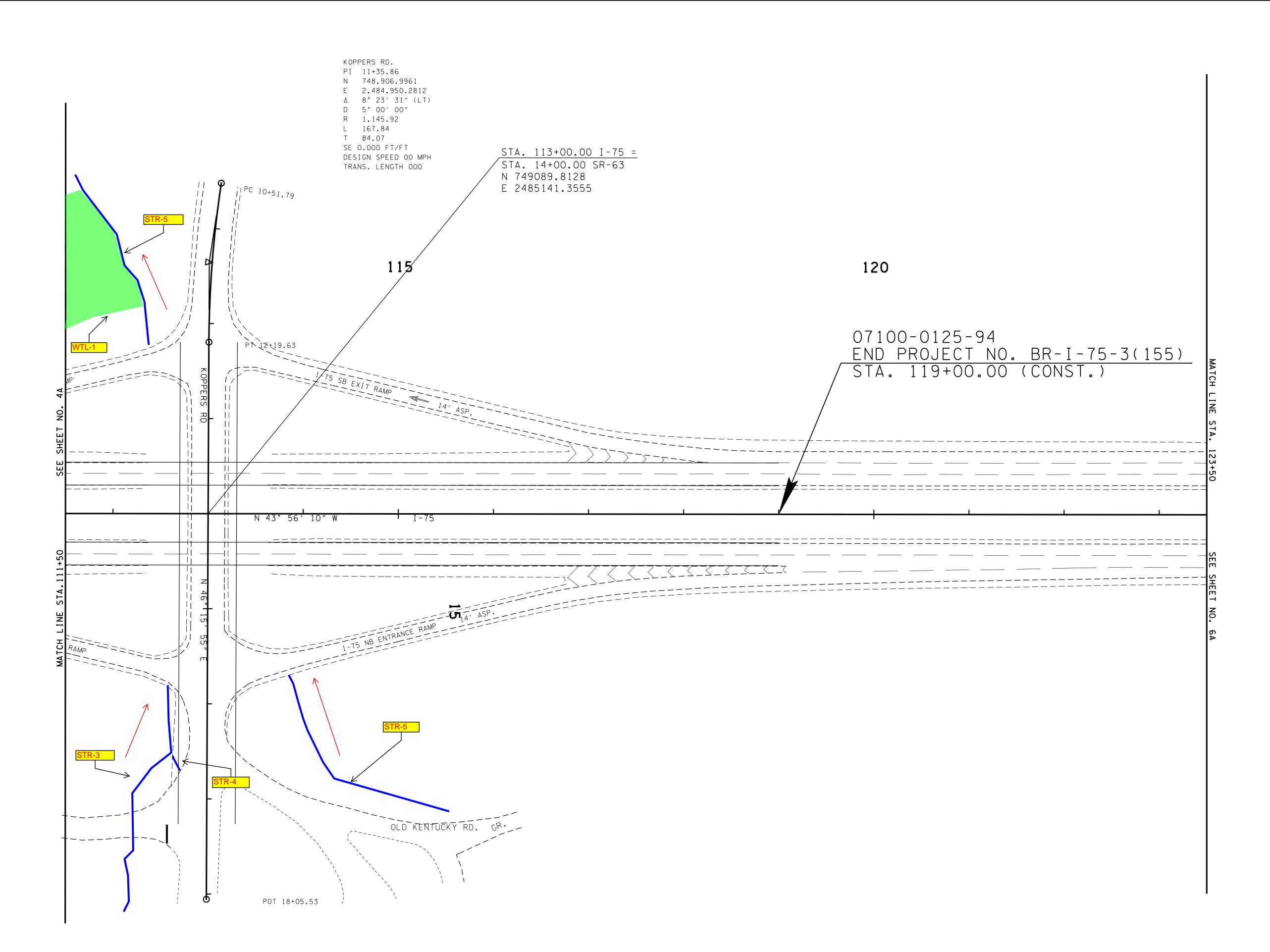
SEALED BY

COORDINATES ARE NAD/83(1995),
ARE DATUM ADJUSTED BY THE
FACTOR OF 1.00009 AND TIED TO
THE TGRN. ALL ELEVATIONS ARE
REFERENCED TO THE NAVD 1988.

State of tennessee

PRESENT LAYOUT

STA.111+50 TO STA.123+50



TYPE	YEAR	PROJECT NO.	NO.
PRELIM.	2014	BR-I -75-3(155)	5A

I-75 07100-0125-94

CAMPBELL CO. (R.O.W.)

HYDRAULIC GRADE APPROVAL

SEALED BY

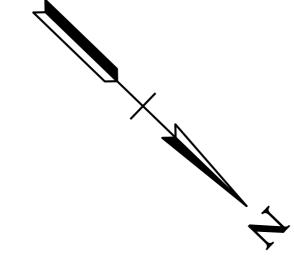
COORDINATES ARE NAD/83(1995),
ARE DATUM ADJUSTED BY THE
FACTOR OF 1.00009 AND TIED TO
THE TGRN. ALL ELEVATIONS ARE
REFERENCED TO THE NAVD 1988.

STATE OF TENNESSEE

DEPARTMENT OF TRANSPORTATION

PROPOSED LAYOUT

STA.111+50 TO STA.123+50



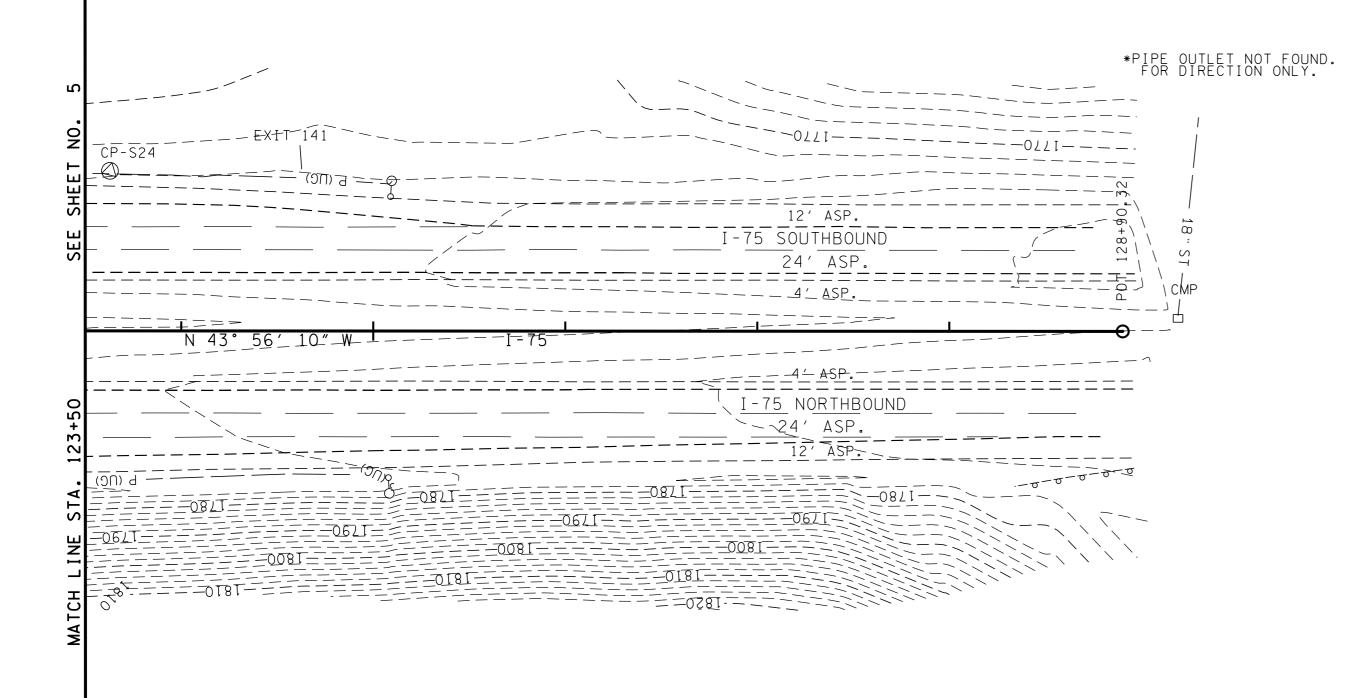
CONTROL POINTS									
POINT	NORTH	EAST	ELEV.	STATION	OFFSET				
S24	749797.3250	2484343.8760	1773.64	123+62.83	83.37′ (LT)				
S25	750734.5779	2483452.5396	1781.40	**SEE NOTE	**SEE NOTE				
605 16	DEVIOUE THE LINE	THE OF THE CHRYEN	/ DD0 IECT A	I I CNIMENIE					

**S25 IS BEYOND THE LIMITS OF THE SURVEY PROJECT ALIGNMENT.

125

N 43° 58′ 3″ W 1002.50′

PRESENT ROW



DISTURBED N 43° 58′ 3″ W 500.00′ PRESENT ROW

GRADE

SHEET NO.

CAMPBELL CO. (R.O.W.)

PROJECT NO.

BR-I-75-3(155)

TYPE

PRELIM.

I-75 07100-0125-94

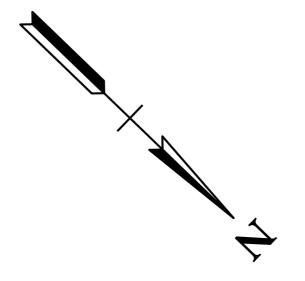
SEALED BY

COORDINATES ARE NAD/83(1995), ARE DATUM ADJUSTED BY THE FACTOR OF 1.00009 AND TIED TO THE TGRN. ALL ELEVATIONS ARE REFERENCED TO THE NAVD 1988.

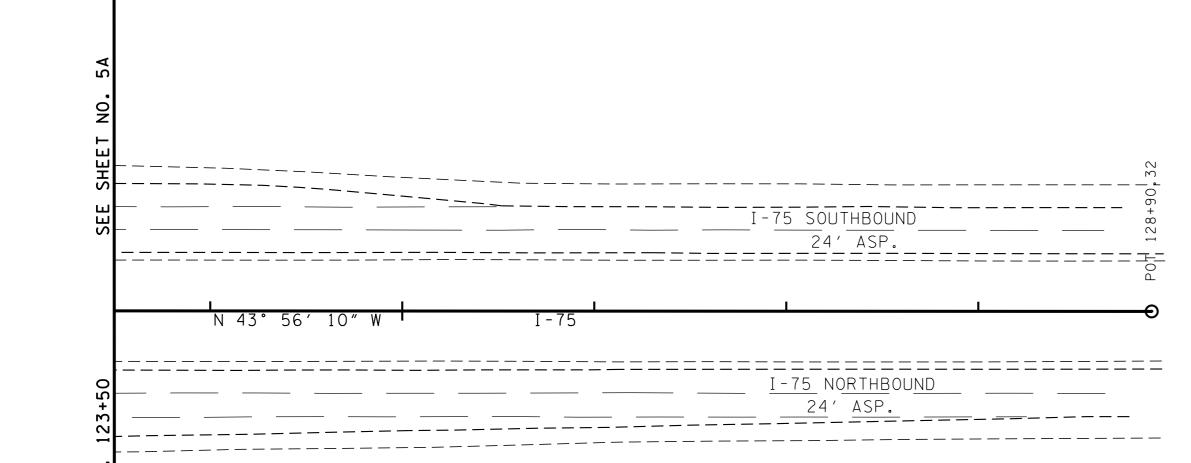
State of tennessee DEPARTMENT OF TRANSPORTATION

PRESENT

LAYOUT STA.123+50 TO STA.128+90.32



125



TYPE YEAR PROJECT NO. SHEET NO.

PRELIM. 2014 BR-I-75-3(155) 6A

I-75 07100-0125-94 CAMPBELL CO. (R.O.W.)

HYDRAULIC GRADE APPROVAL

SEALED BY

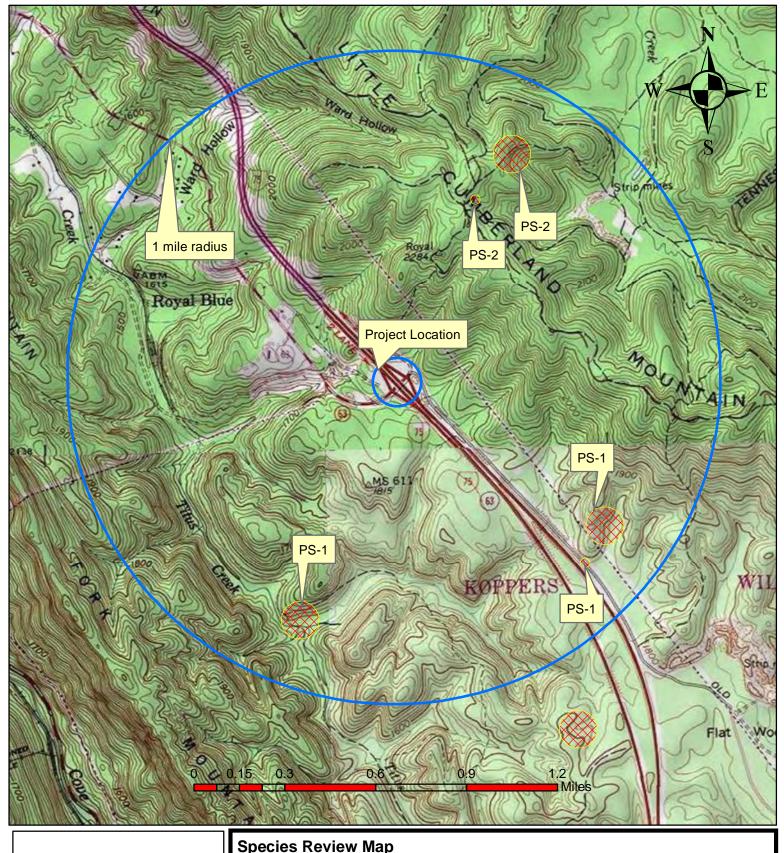
COORDINATES ARE NAD/83(1995),
ARE DATUM ADJUSTED BY THE
FACTOR OF 1.00009 AND TIED TO
THE TGRN. ALL ELEVATIONS ARE
REFERENCED TO THE NAVD 1988.

STATE OF TENNESSEE

DEPARTMENT OF TRANSPORTATION

PROPOSED LAYOUT

STA.123+50 TO STA.128+90.32





Species Review Map I-75: Bridge over Koppers Road and SR-63 Campbell County, TN

Ivydale, TN 136-NW

Date: 11/20/13

PIN 115642.00 PE # 07100-0125-94



Project: Campbell Co. I-75 Bridge over Koppers Rd and SR-63 PE No. 07100-0125-94 PIN: 115642.00

Date of field study: 11/22/13 Date TDEC database checked: 11/22/13 Completed by: Matt Bowling

Species reported within 1 mile radius of project:

Species Scientific and common names, followed by (A) for animal or (P) for plant		atus	Species is potentially present in R-O-W because: (A) it is listed by TDEC within ROW (B) habitat is present (C) observed during site visit (D) critical habitat present within ROW	Species is considered likely NOT present in R-O-W because: (A) Present habitat unsuitable (B) Not observed during site visit (C) Original record questionable (D) Considered extinct/extirpated		Habitat (include blooming, breeding or other information; where found according to TDEC database; year last observed; reference)	Notes
	Fed	TN					
PS-1 , Four-toed Salamander Hemidactylium scutatum (A)		D	В		A	Adults live under objects or among mosses in swamps, boggy streams, and wet, wooded or open areas near ponds or quiet, mossy or grassy/sedgy pools (the larval habitat). Last observed date: 2010	
PS-2 , Cerulean Warbler Dendroica cerulean (A)		D		Α		Structurally mature hardwood forest in a mesic or wetter situation, with a closed canopy. Last observed date: 2001	

Project: Campbell Co. I-75 Bridge over Koppers Rd and SR-63

PE No. 07100-0125-94 PIN: 115642.00

Species reported within 1-mile to 4-mile radius of project:

Species	Sta	atus	Species is potentially present in R-O-W	Species is considered likely NOT present in	Accommodations to minimize impacts:	Habitat (include blooming, breeding or other information; where found	Notes
Scientific and common names, followed by (A) for animal or (P) for plant			because: (A) it is listed by TDEC within ROW (B) habitat is present (C) observed during site visit (D) critical habitat present within ROW	R-O-W because: (A) Present habitat unsuitable (B) Not observed during site visit (C) Original record questionable (D) Considered extinct/extirpated	 (A) BMPs are sufficient to protect species (B) Special Notes are included on project plans (C) Individuals will be impacted. (D) Accommodations not practical due to broad habitat description or mobility of species 	according to TDEC database; year last observed; reference)	
	Fed	TN					
N/A							

Migratory Birds

List <u>significant concentrations</u> of migratory birds encountered within the project area (rookeries, aggregations, nesting areas, etc.).

Species (Scientific and Common Name)	Approximate No. of Nests (or Individuals)	Location of Nests (or Individuals) (Include Latitude & Longitude)	Nesting Dates and Reference	Photograph #
NONE				

JSFWS letter:	Yes X (attached)	No (USFWS MO.	A)
---------------	------------------	---------------	----

Biological Assessment: Yes ___ (response letter attached; see below) No _X

Species (scientific and common names)	USFWS conclusion ¹			
NONE	N/A			

¹ Choose from "no effect"; "not likely to adversely affect;" or "likely to adversely affect;". If "likely to adversely affect" is chosen, indicate "no jeopardy to species and no adverse modification to habitat" or "jeopardy to species, or adverse modification to habitat" based on FWS concurrence letter

Pro	iect:	Cami	obell	Co.	I-75	Bridge	over	Koppers	Rd and	SR-63
	OUL.	Odini	00011	00.		Bilago	0 0 0	1 (OPPOID	i ia ana	01100

PE No. 07100-0125-94

PIN: 115642.00

List Natural Areas, management areas, refuges, or similar sites within or adjacent to project (attach 7.5 minute topographic map with pertinent boundaries of area marked)

Area Name	Type of Area	Pertinent Notes
NONE		

List locations that contain potential Indiana bat habitat (Provide an aerial that indicates areas checked)

Location (description; lat/long or station number)	Tree Species	Photograph #
NONE		

Campbell Co. I-75 over Koppers Rd and SR-63_Species List

MAP ID	EO_ID	SCIENTIFIC_NAME	COMMON_NAME	FED_PROTECTION	ST_PROTECTION	LAST_OBS_DATE
PS-1	8518	Hemidactylium scutatum	Four-toed Salamander		D	2009-05-11
PS-2	8987	Dendroica cerulea	Cerulean Warbler		D	2001-05
PS-1	18107	Hemidactylium scutatum	Four-toed Salamander		D	2010-04-12



STATE OF TENNESSEE DEPARTMENT OF TRANSPORTATION

ENVIRONMENTAL DIVISION

SUITE 900, JAMES K. POLK BUILDING 505 DEADERICK STREET NASHVILLE, TENNESSEE 37243-1402 (615) 741-3655

JOHN C. SCHROER COMMISSIONER

February 26, 2014

BILL HASLAM GOVERNOR

Mrs. Mary Jennings US Dept. of Interior Fish and Wildlife Service 446 Neal St. Cookeville, TN 38501

Subject:

I-75 over Koppers Road (NBL) and SR-63 (SBL), bridge replacement

Campbell County, TN

PIN: 115642.00 PE #07100-0125-94

Dear Mrs. Jennings:

The Tennessee Department of Transportation proposes to replace the existing bridge on I-75 over Koppers Road and SR-63 in Campbell County, Tennessee. The attached maps identify the location of the subject project. Plan sheets are also attached for your use. It is requested that you provide us with a list of threatened or endangered species that may be present in the vicinity of the proposed project.

The above coordination and request for endangered species information is in compliance with the U.S. Fish and Wildlife Coordination Act of 1958, and the Endangered Species Act of 1973, as amended. Thank you for your assistance with this project. If you have any questions or need additional information, please do not hesitate to contact me at (865) 594-2437.

Sincerely,

Keven A.

Brown

Digitally signed by Keven A. Brown DN: cn=Keven A. Brown, o=TDOT, ou=Ecology Section, Region 1, email=Keven.Brown@tn.gov, c=US Date: 2014.02.26 16:48:38 -05'00'

Keven Brown Biologist, TDOT Region 1 Ecology Section No federally listed or proposed species, or designated critical habitat are known to exist within the project impact area. We believe the requirements of section 7 of the Endangered Species Act of 1973, as amended, are fulfilled.

Field Supervisor
U.S. Fish and Wildlife Service
Cookeville, TN 38501

Xc: Mr.

Mr. John Hewitt – TDOT Permits, w/attach.

Mrs. Ann Andrews – TDOT Planning, w/attach.

Mr. Rob Todd – TWRA, w/attach.

Project File

Matt Bowling

To: Keven Brown

Subject: RE: I-75 over Koppers Road and SR-63, Campbell Co, PIN 115642.00

From: Vincent Pontello

Sent: Friday, March 28, 2014 10:17 PM

To: Keven Brown **Cc:** Rob Todd

Subject: RE: I-75 over Koppers Road and SR-63, Campbell Co, PIN 115642.00

Keven,

My data shows an occurrence of the state listed Four-toed Salamander *Hemidactylium scutatum* within one mile of project location. From the information you have provided, It shows that all work will be performed within existing TDOT right of way and suitable habitat is not present for this salamander within project impact area. I have no specie specific requirements for this project. The implementation of BMPs will be sufficient to satisfy the needs of the TWRA. Please contact me if you need further assistance.

Vincent L. Pontello

Wildlife Biologist

Liaison to Federal Highway Admin. & TDOT

Tennessee Wildlife Resources Agency

Environmental Services Division

From: Keven Brown

Sent: Wednesday, February 26, 2014 3:52 PM

To: John Griffith@fws.gov; Rob Todd; Vincent Pontello

Cc: John Hewitt; Ann Andrews; Mwafaq Mohammed; Matt Bowling

Subject: I-75 over Koppers Road and SR-63, Campbell Co, PIN 115642.00

Gentlemen,

A request for species information is attached. If you need any additional information, please let me know. Thanks!

Keven A. Brown Ecology Section TDOT, Region 1 865-594-2437 Keven.Brown@tn.gov

NO TMDL Consultation Required